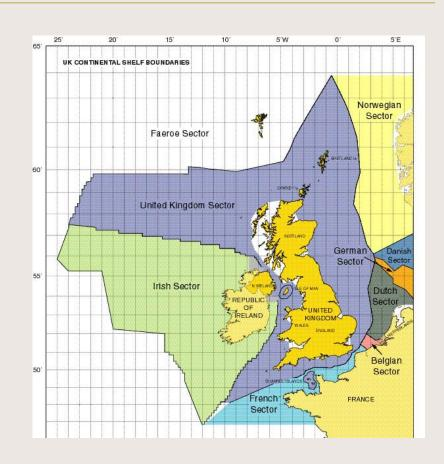


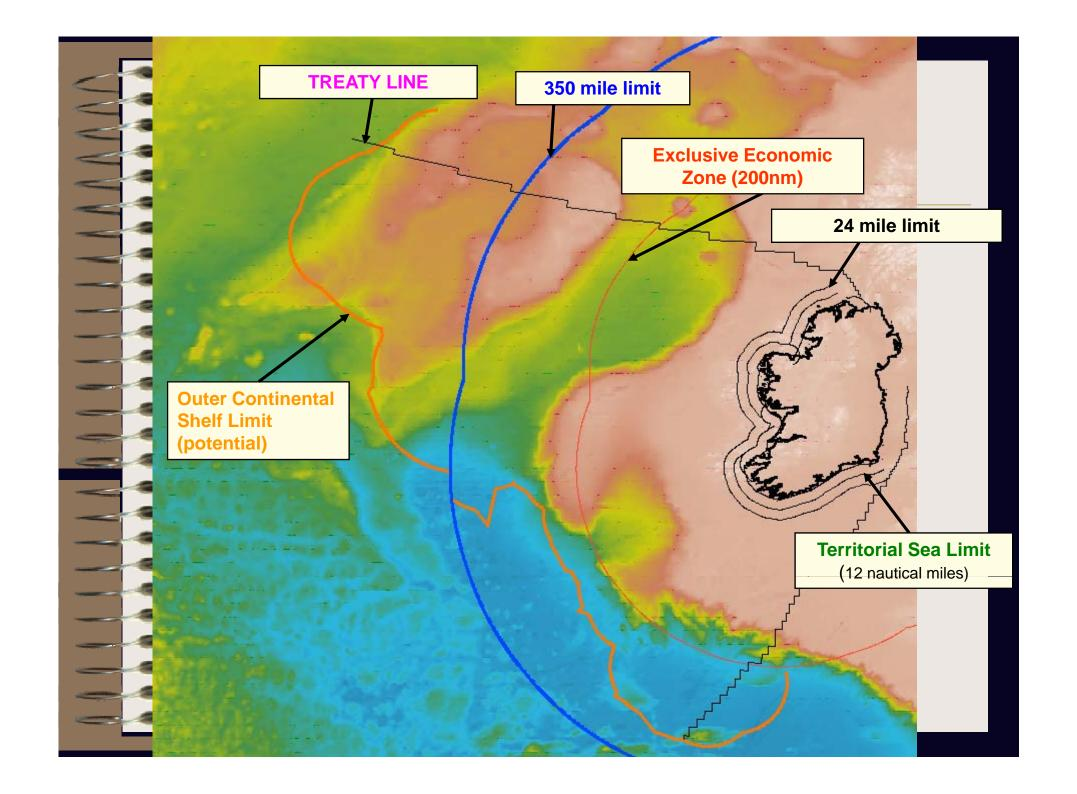
Legal and technical issues concerning the baselines in Ireland

Dr. Ronán J. Long, School of Law, NUI Galway

Overview


- Background
- Baselines
- European Law
- Conclusions





History

- Admiralty / UKHO
- Ireland no national hydrographic service...
- Convention on the International Hydrographic Organisation...2007






Van Onzen Case (1994)

- 1,950 kilograms of cannabis resin
- Irish territorial waters
- Argued charts produced by the prosecution were inadmissible in evidence
- Expert evidence UKHO



Marita Ann (1984)

- Importation of arms by IRA
- Vessel apprehended within territorial sea
- Prosecution had to prove offence committed within territorial sea
 - Charts
 - Baseline Legislation



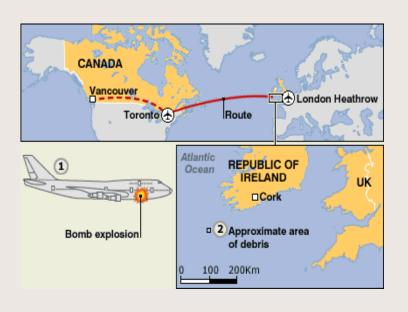


Ports of Refuge



refused entrance to Irish territorial waters & benefit of port of refuge 1989

AIR INDIA 172









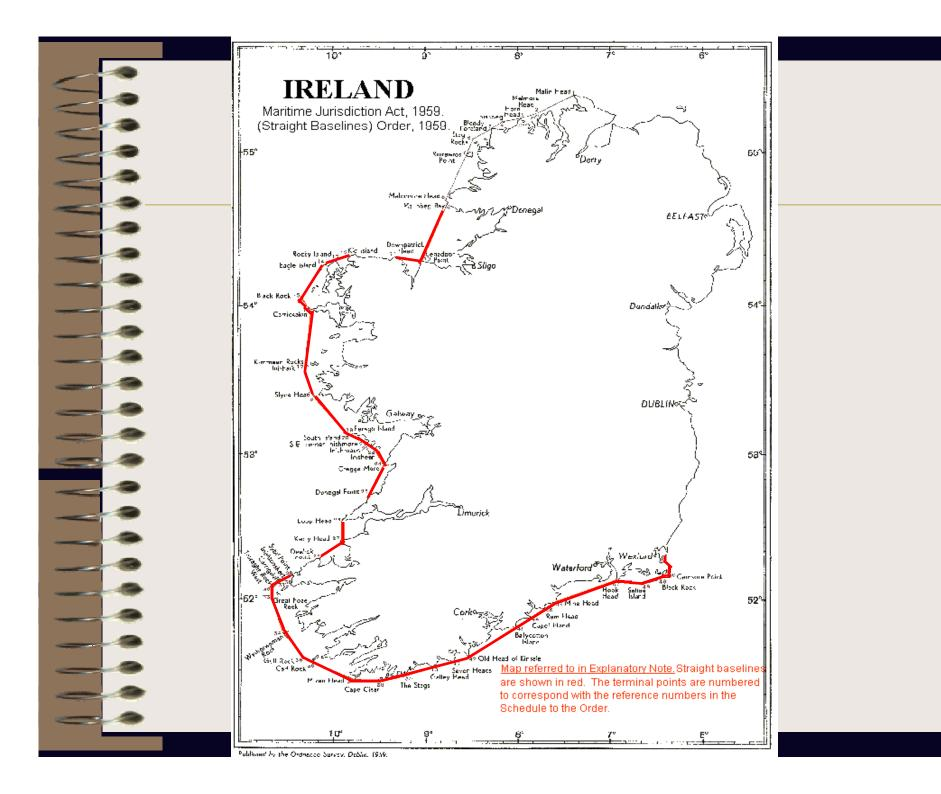
Normal Baseline Ireland

Save as otherwise provided, the baseline is the low-water mark—

(a)on the coast of the mainland or of any island, or

(b) on any low-tide elevation ... within 12 nautical miles...





Problems associated with Normal Baselines


- Coastline is dynamic
- Admiralty charts are dated
- Charts are at different scales
- Modern survey methods (LIDAR)
- Low Tide Elevations



Problems associated with Normal Baselines

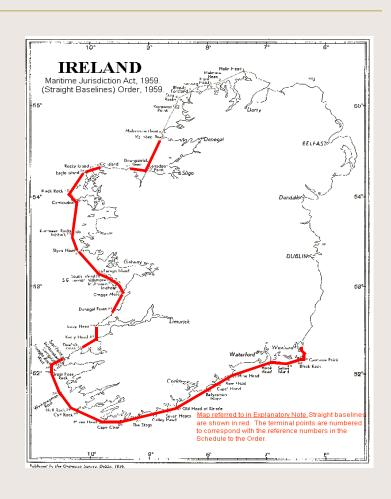
Article 5 LOSC silent on tidal datum

- State practice varies:
 - MLWS
 - Lowest Astronomical Tide



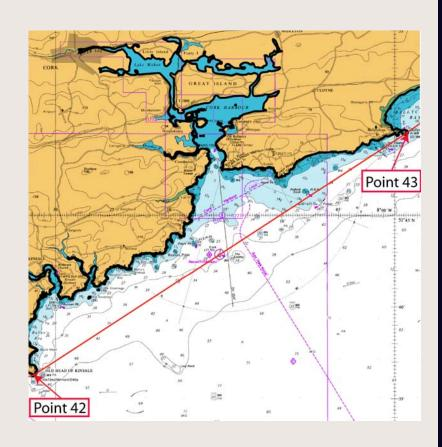
Straight Baselines Ireland

- (2) The Government may by order... prescribe straight baselines in relation to any part of the State and the closing line of any bay or mouth of a river, and any line so prescribed shall be taken as the baseline.
- (3) The Maritime Jurisdiction Act 1959 (Straight Baselines) Order 1959



Problems associated with Straight Baselines

- Existing co-ordinates are not described with sufficient precision
- Doesn't specify datum ...(WGS 84)
- Specific rules under LOSC...some straight baselines do not conform with Articles 7 or 10 LOSC




Problems associated with Straight Baselines

Irish law does not
 assert specific 'bay'
 claims as such and
 prescribes none on
 the east coast

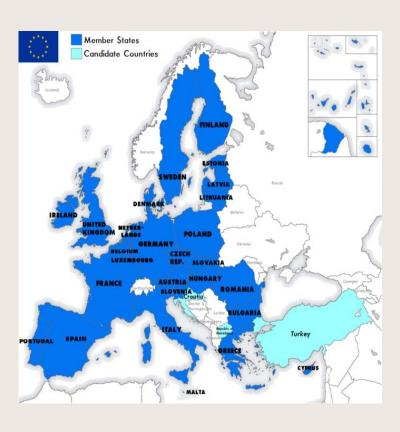


Qatar v. Bahrain [2001] I.C.J. Rep.40 at para.40

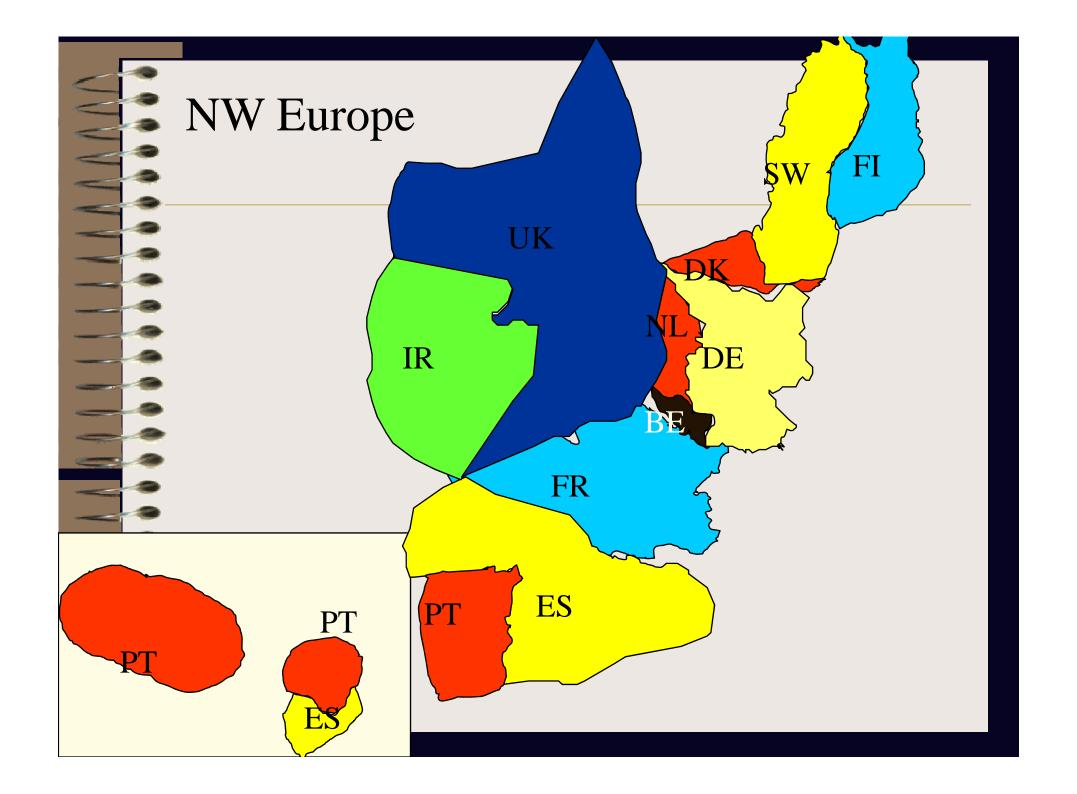
• The method of straight baseline delineation codified in the 1982 LOS Convention must be applied restrictively and is an exception to the normal rules for the determination of baselines



Europe



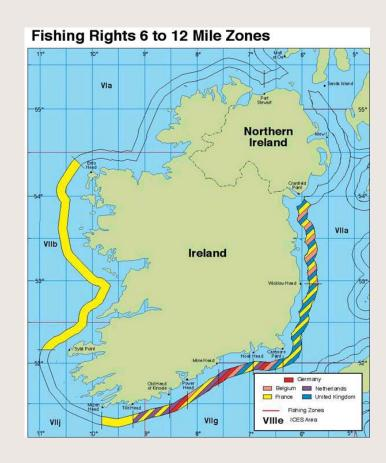
- 27 Member States
- Semi-Enclosed Seas & Regional Seas
- International Straits
- Coastline 100K KM
- Sea Area 3.9 million sq. KM
- European maritime policy



Common Fisheries Policy

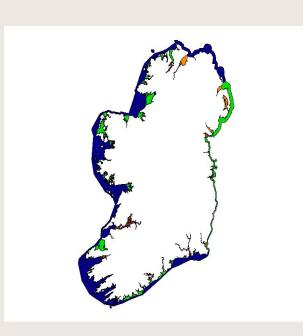
- EC competence and limited Member State competence in territorial sea
- Historic fishing rights within 6-12 miles
- UK Baseline Case (1989)
 - Rejected ambulatory baselines...for historic rights

"the regulation cannot be altered by the unilateral action of a Member State in shifting its baselines" ECJ



Water Framework Directive

- Improve water quality...river basins
- "Surface water"
 ...includes coastal waters
 (up to 1 nautical mile
 from baseline for
 ecological status)(12
 nautical miles for
 chemical status)



Marine Strategy Directive

• "protect the European marine environment by achieving good environmental status of the EU's marine waters by 2021"

• Marine waters defined in the context of the baseline (Art 3(1)(a))



European Court of Justice


- Marine Habitats Case
 - Defines maritime jurisdiction in context of baselines
 - "... the continental shelf can extend to a maximum of 350 nautical miles from the baselines." para.124



Case C-6/04 Commission v United Kingdom

Conclusions

- IHO Convention
- Update law ...and coastal survey
- EC Law
- Normative framework...1982 LOS Convention



Publication

