A SEABED SCRAMBLE:

Overlapping Outer Continental Shelf Entitlements, their Resource Potential and their Resolution

Robert van de POLL, CANADIAN
International Manager, Law of the Sea,
Fugro N.V., Leidschendam, The Netherlands
rvandepoll@fugro.com

Clive SCHOFIELD, AUSTRALIAN
Director of Research,
Australian National Centre for Ocean Resources and Security (ANCORS),
University of Wollongong, Australia
clives@uow.edu.au

6th ABLOS Conference 2010 "Contentious Issues in UNCLOS – Surely Not?" IHB, Monte Carlo, Monaco
October 25 – 27, 2010

Disclaimer

- Every effort has been made to ensure the accuracy of the graphics/figures contained in this presentation and the accompanying paper, these are necessarily:
 - Illustrative
 - Indicative
 - Independent
 - Preliminary
- It is requested that the figures contained in this paper are not quoted without the permission of the authors

What is the State of Play for Extended Continental Shelf Submissions Around the World?

There are 192 (UN Member States) Countries in the world today ...

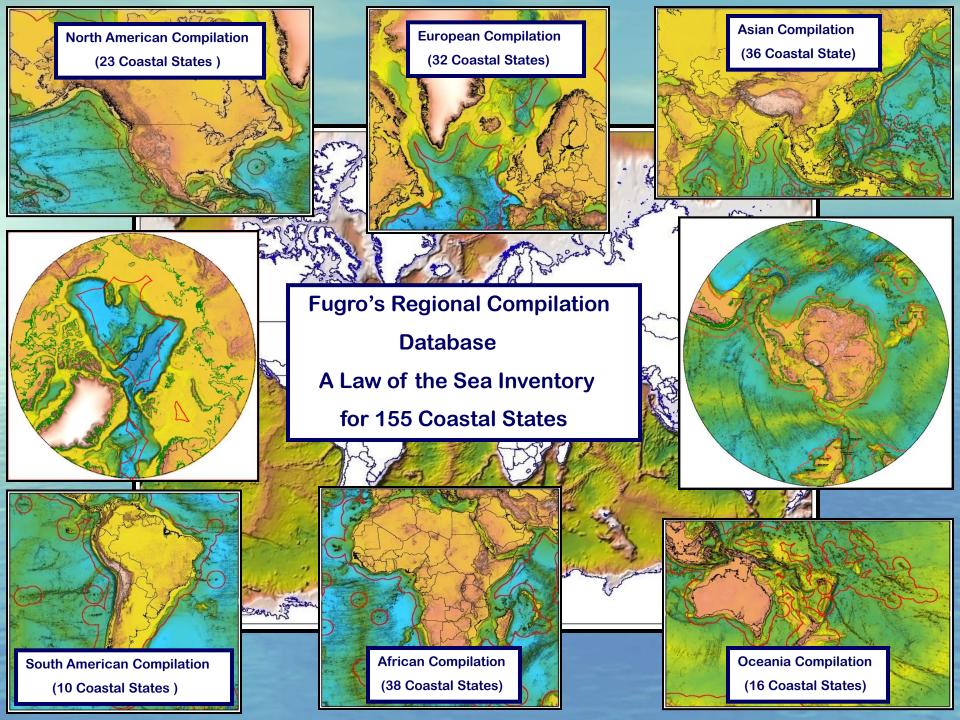
Of these, there are *155 Coastal States in the world today ..

Of these 155 as many as *84 of these Coastal States have the opportunity to formally submit an Extended Continental Shelf (ECS) Submission (in accordance with UNCLOS, Article 76) beyond 200 nautical miles (NM) (EEZ)

To date, **75 Individual Coastal States claims (both full (**53) & preliminary (**42)) submissions have been deposited with the United Nations, mapping out substantial areas of extended continental shelf subject to coastal State jurisdiction totalling over ~30,155,031 km2 (including some overlapping claims) but not including the additional 9 Coastal States possible/probable submission yet to come)

Of this 30,155,031 km2 of new possible/probable seabed based on the current 75 countries claims already submitted to the CLCS, possibly 32 areas with approximate total area of ~2,711,107 km2 (~9%) will involve Extended Continental Shelf (ECS) maritime overlapping claim Area (OCA) disputes ... and a possibility for up to 16 more areas (for the additional 9 Coastal States submissions yet to come) ...

These new potential maritime spaces will become the "Next Frontier" for all resource exploration / exploitation for decades to come



The Fugro Global Law of the Sea Database (Examples from Africa Compilation)

Complete Global
Coastlines and Borders Mapped
at 1:75,000 Scale

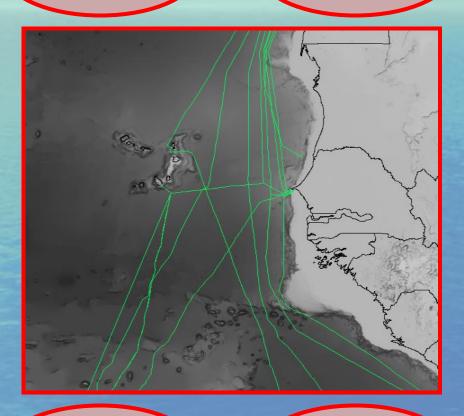
Etopo5 / Etopo2 / Etopo1
Bathymetric Raster Images
(2000 meter)

GEBCO1 Bathymetric Raster Images (2000 meter)

Seismic derived Sediment (Fine)
Thickness Raster Images
(2000 meter)

Seismic derived Sediment (Coarse) Thickness Raster Images (2000 meter) Global Landsat TM7 Coverage (Recent ~ 2000 to 2005) (14.25 meter)

Territorial Sea Baselines (Gazetted)



Free-Air Gravity
Raster Images
(2000 meter)

UNCLOS Article 76
United Nations Submissions
(75 States)

Maritime Boundary Agreements
(Gazetted)

Missing Baseline & Maritime

Boundary Lines

Interpreted (Hypothetical)

Single-Beam Bathymetry (24 Million NM of data) (Various Resolutions)

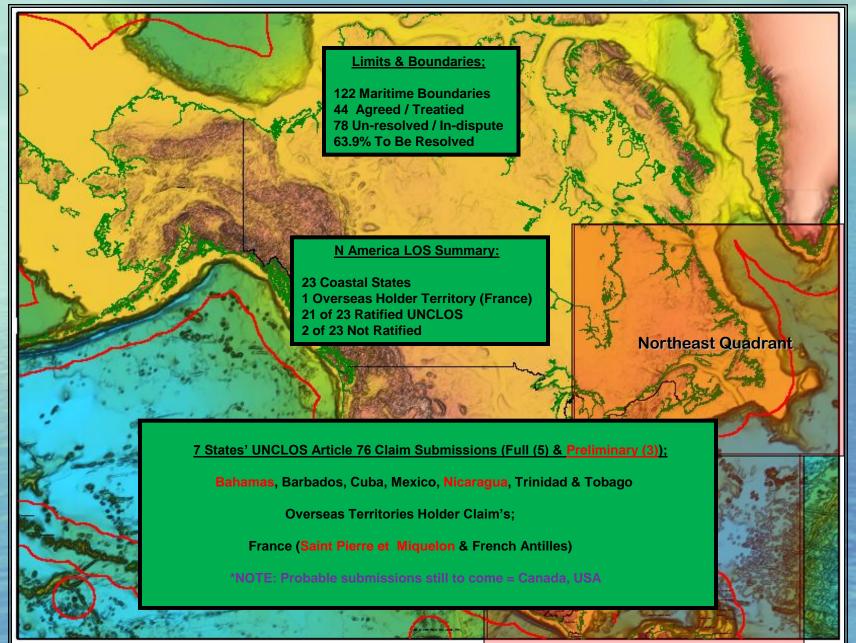
Multi-Beam Bathymetry (selective Regions) (Various Resolutions)

> Fugro Global Cable Database

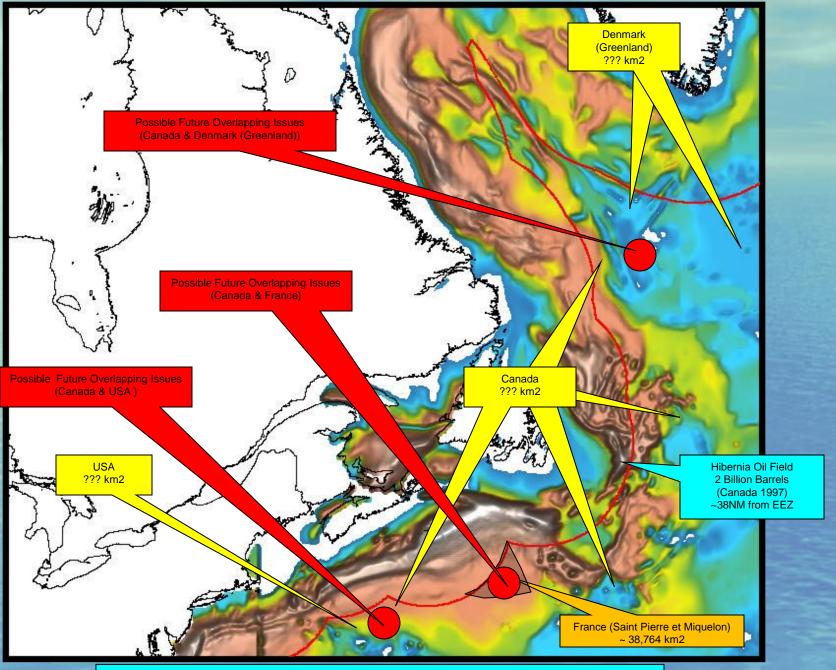
THESE EXAMPLES ARE FOR ILLUSTRATIVE PURPOSES ONLY

North American (Plus Caribbean) UNCLOS A76 Summary

(23 Coastal States 1 Overseas Holder Territory)

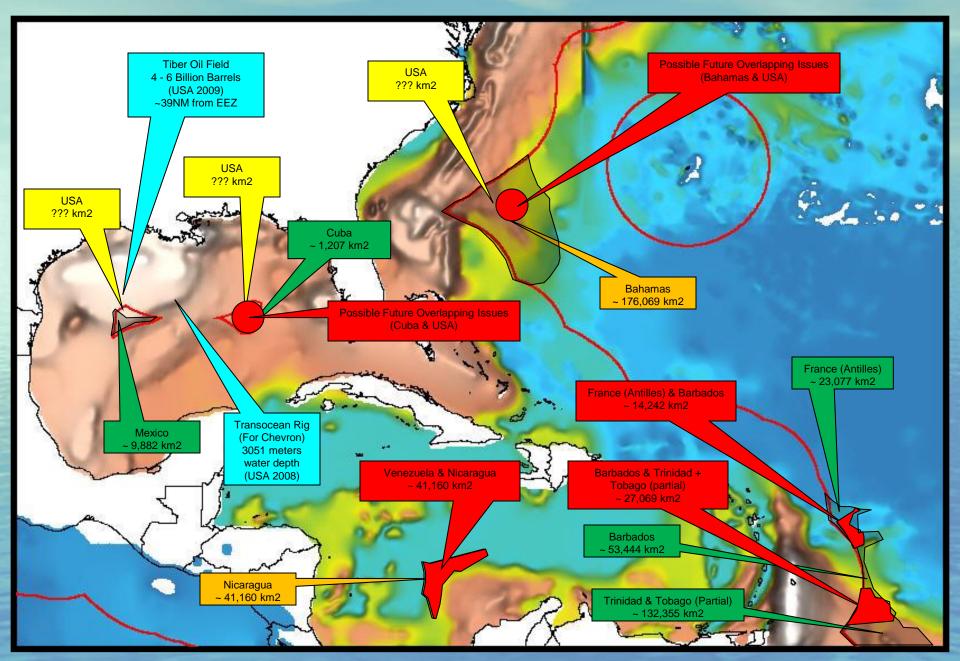


North American UNCLOS A76 Summary (Northeast Quadrant)



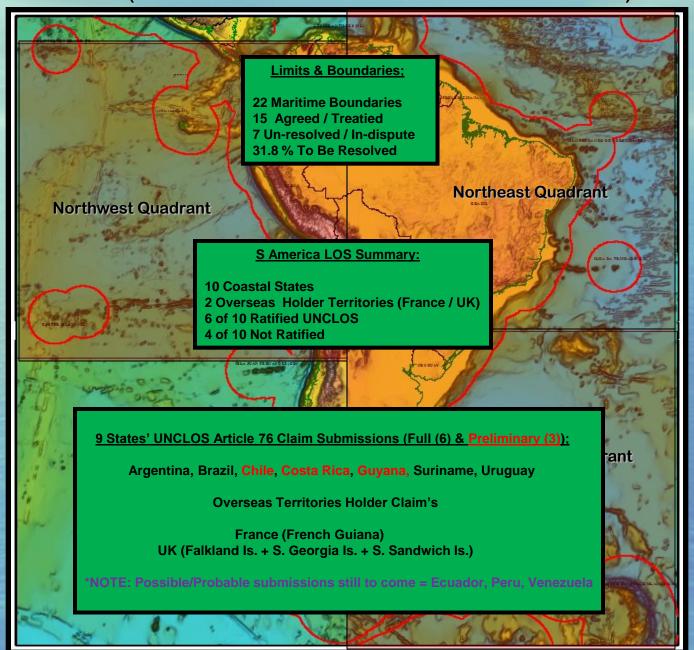
hydrocarbons examples are meant to be illustrative/selective of recent deep and ultra-deep water activities

North American UNCLOS A76 Summary (Southeast Quadrant)

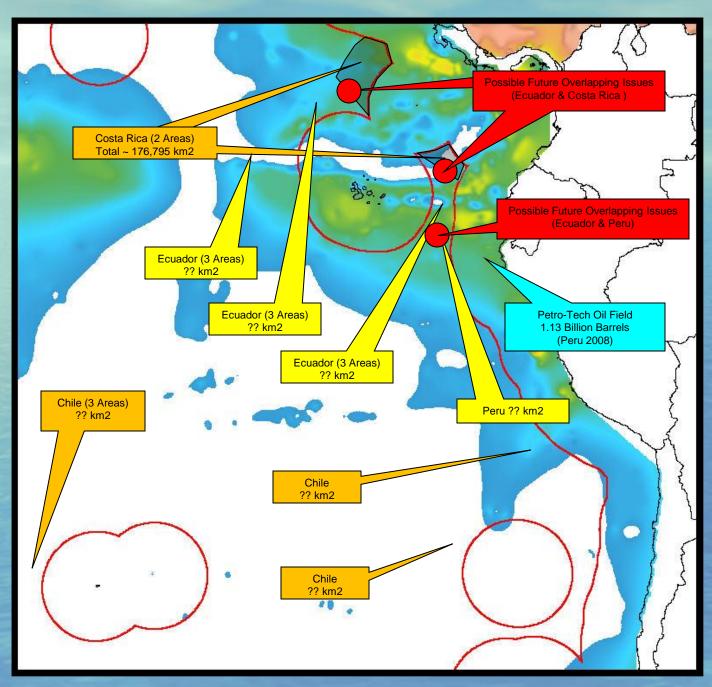


South American UNCLOS A76 Summary

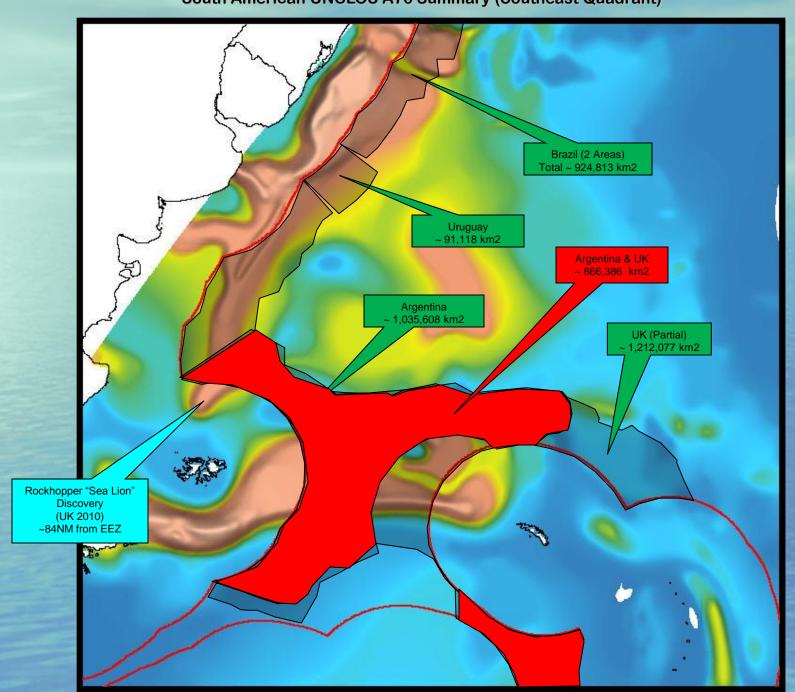
(10 Coastal States 2 Overseas Holder Territories)



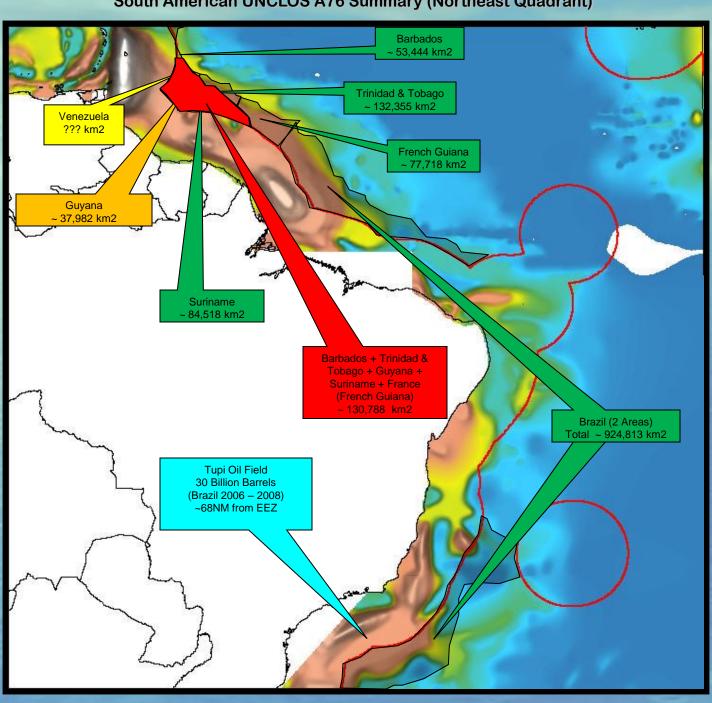
South American UNCLOS A76 Summary (Northwest Quadrant)



South American UNCLOS A76 Summary (Southeast Quadrant)

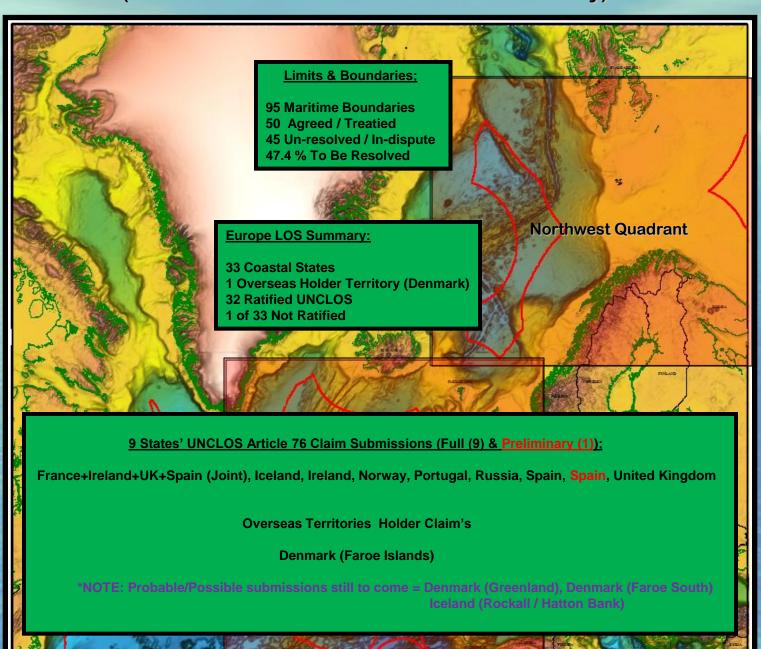


South American UNCLOS A76 Summary (Northeast Quadrant)

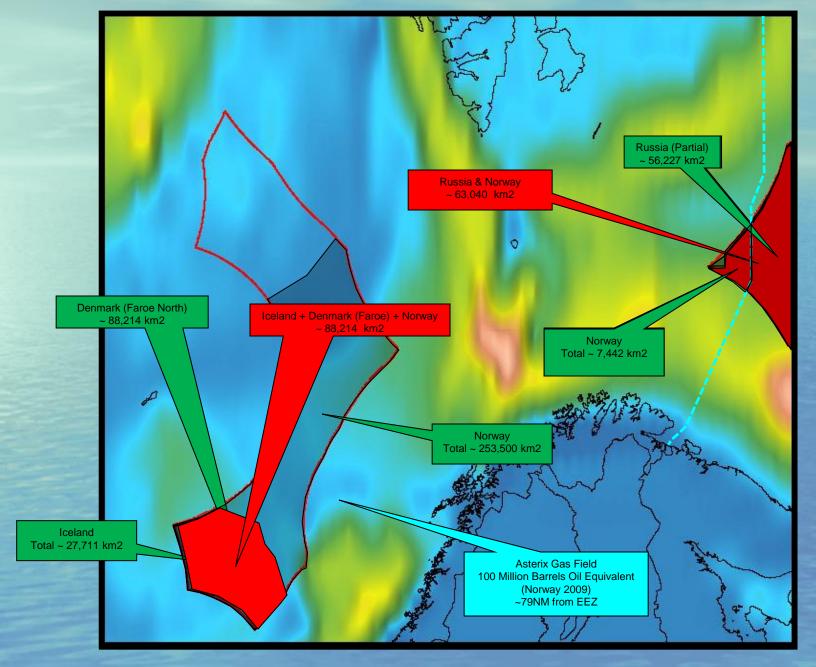


Europe UNCLOS A76 Summary

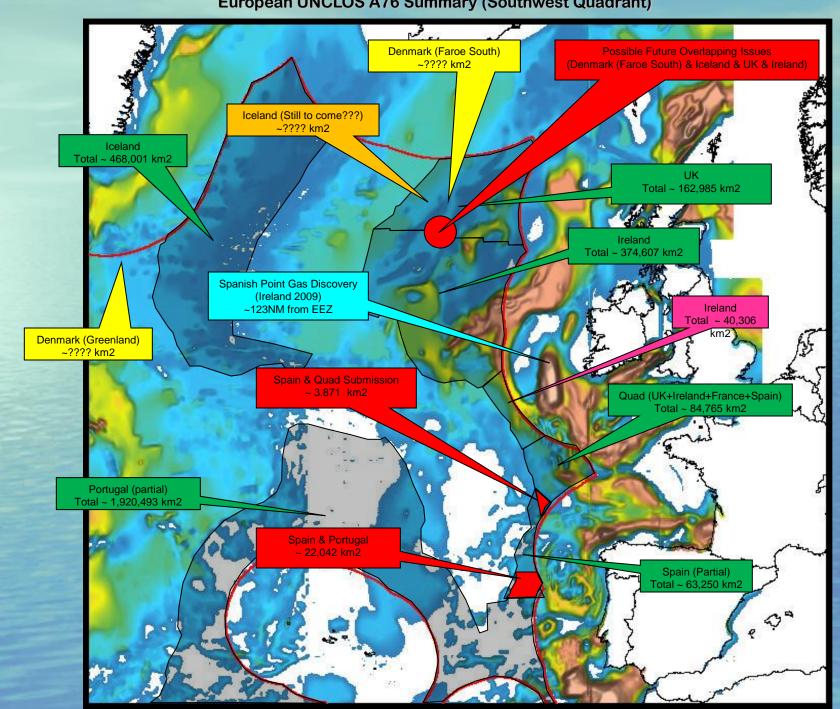
(33 Coastal States 1 Overseas Holder Territory)



European UNCLOS A76 Summary (Northeast Quadrant)



European UNCLOS A76 Summary (Southwest Quadrant)

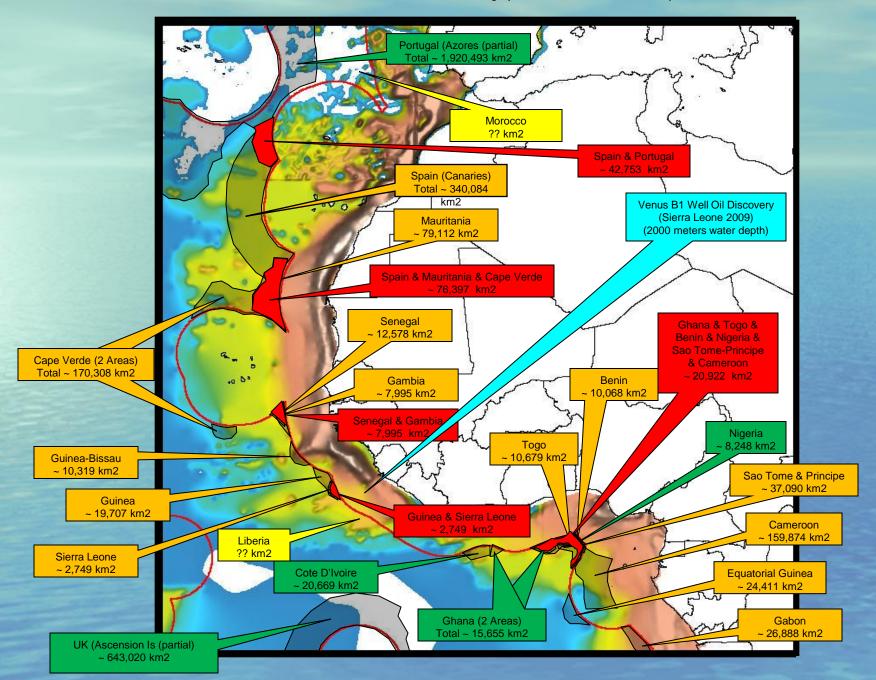


African UNCLOS A76 Summary

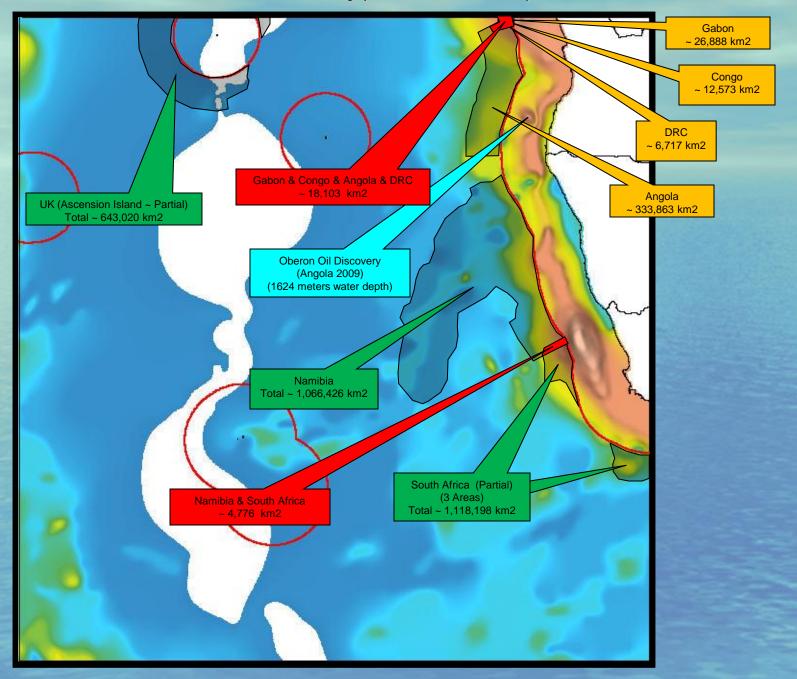
(38 Coastal States 2 Overseas Holder Territories)

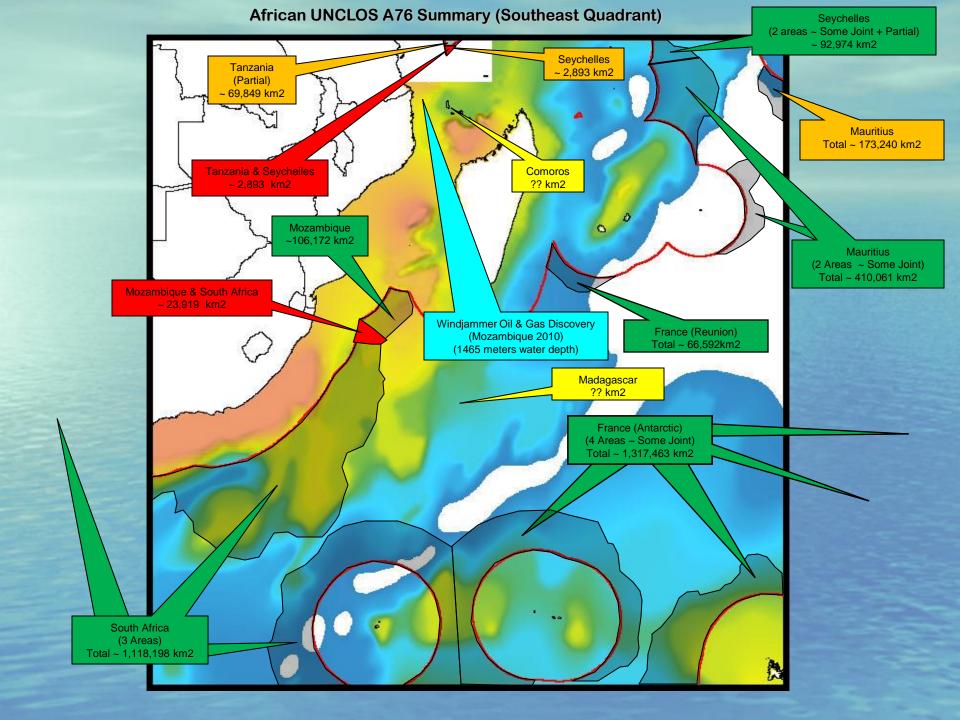


African UNCLOS A76 Summary (Northwest Quadrant)

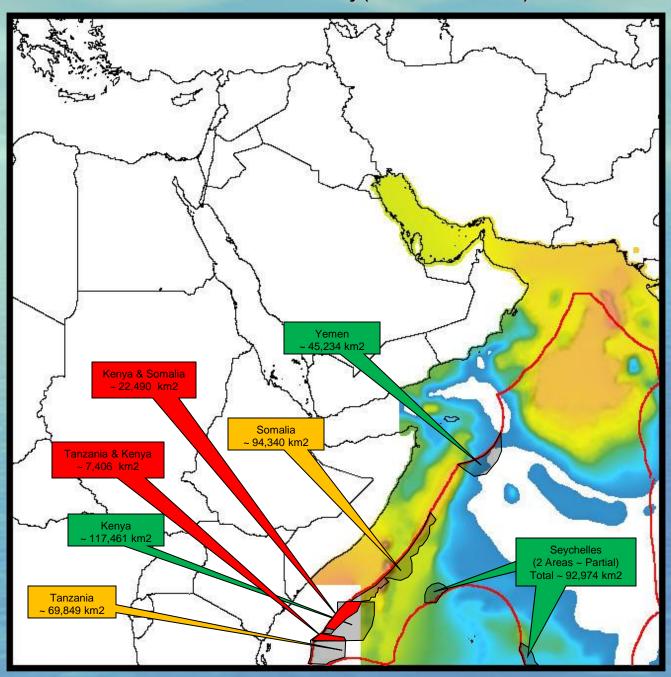


African UNCLOS A76 Summary (Southwest Quadrant)

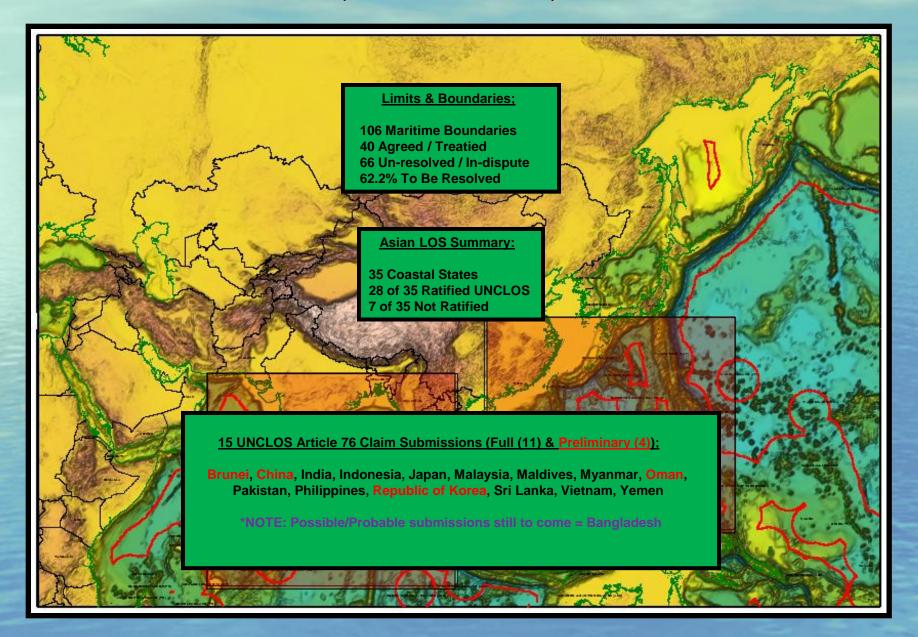


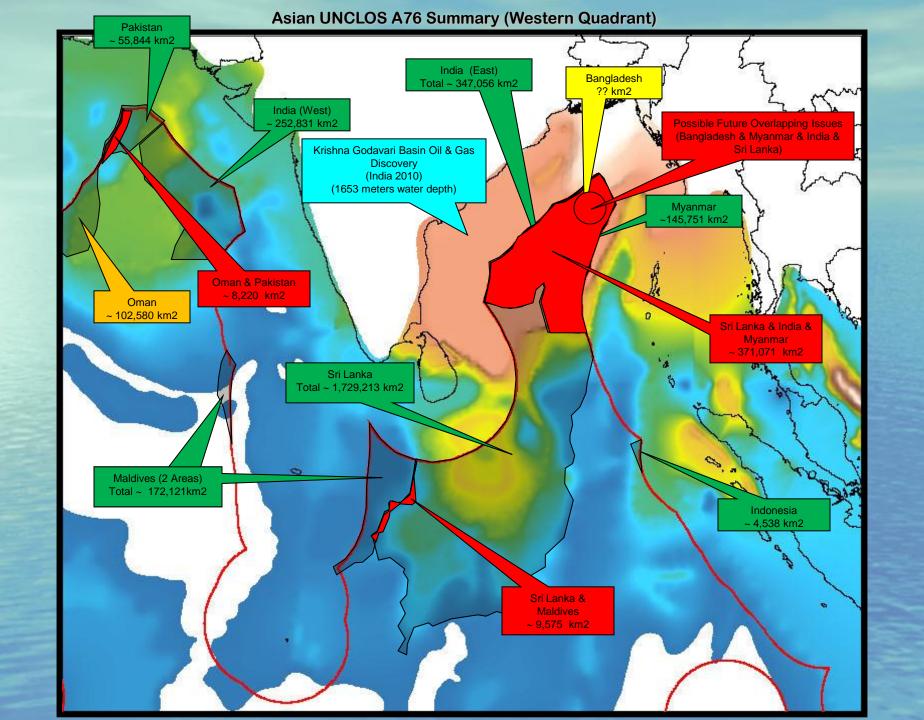


African UNCLOS A76 Summary (Northeast Quadrant)

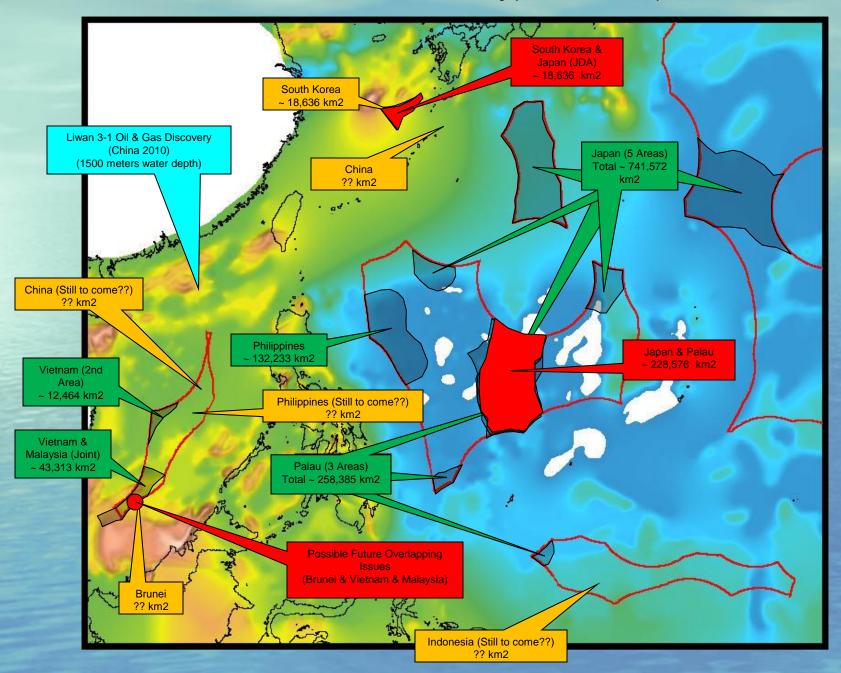


Asian UNCLOS A76 Summary (35 Coastal States)



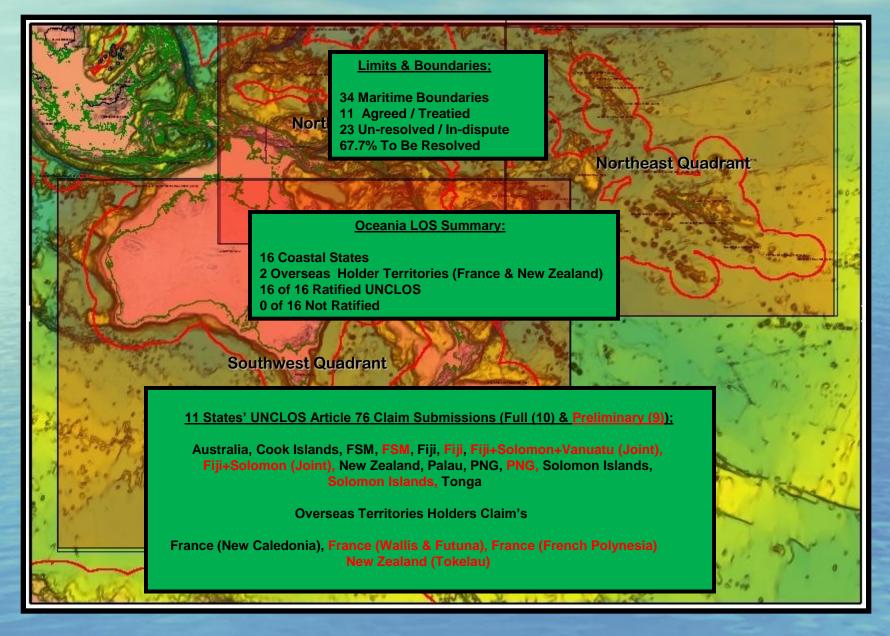


Asian UNCLOS A76 Summary (Eastern Quadrant)

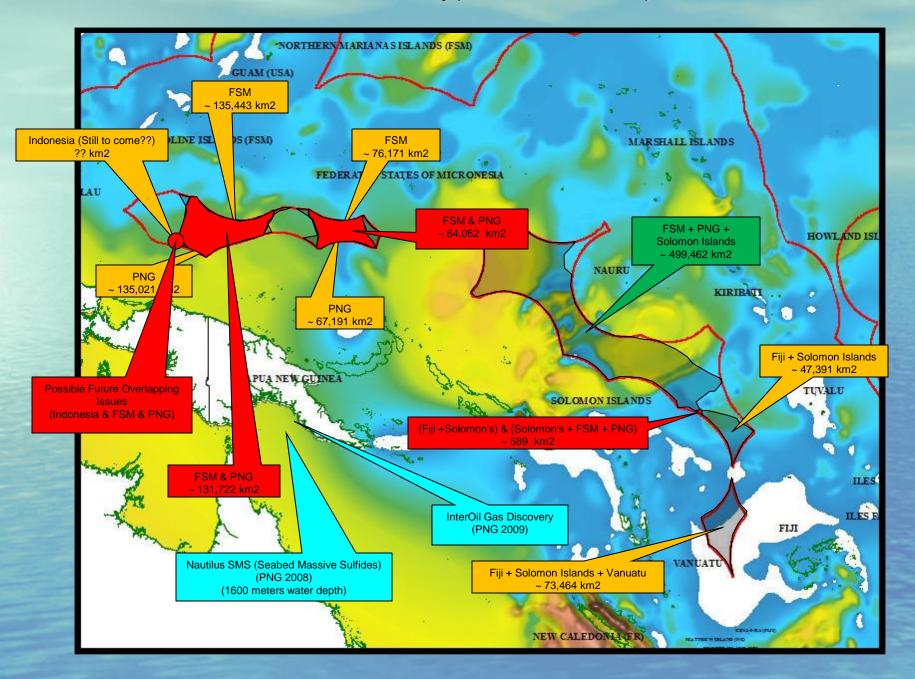


Oceania UNCLOS A76 Summary

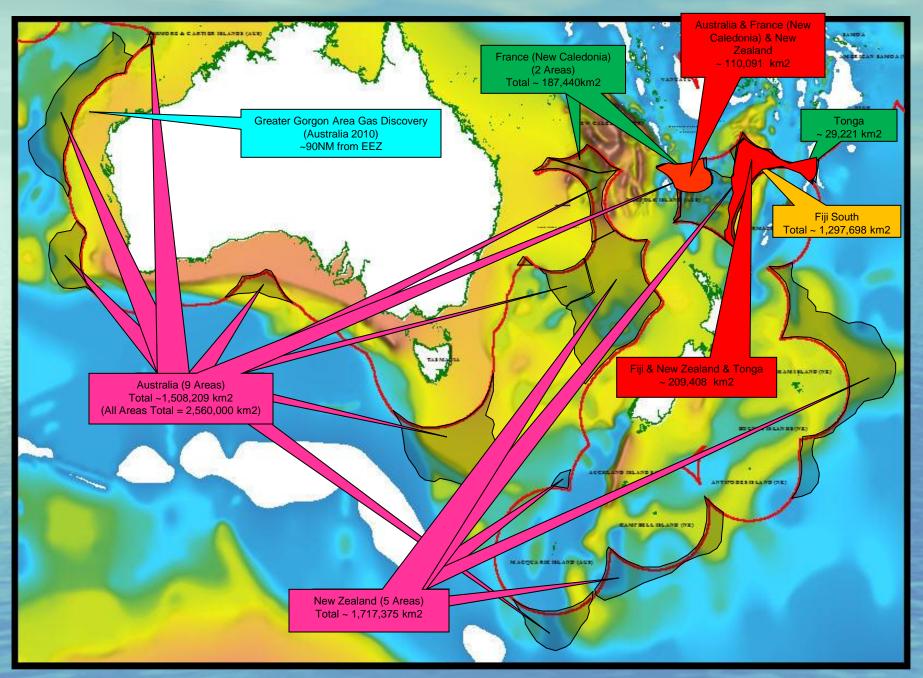
(16 Coastal States 2 Overseas Holder Territories)



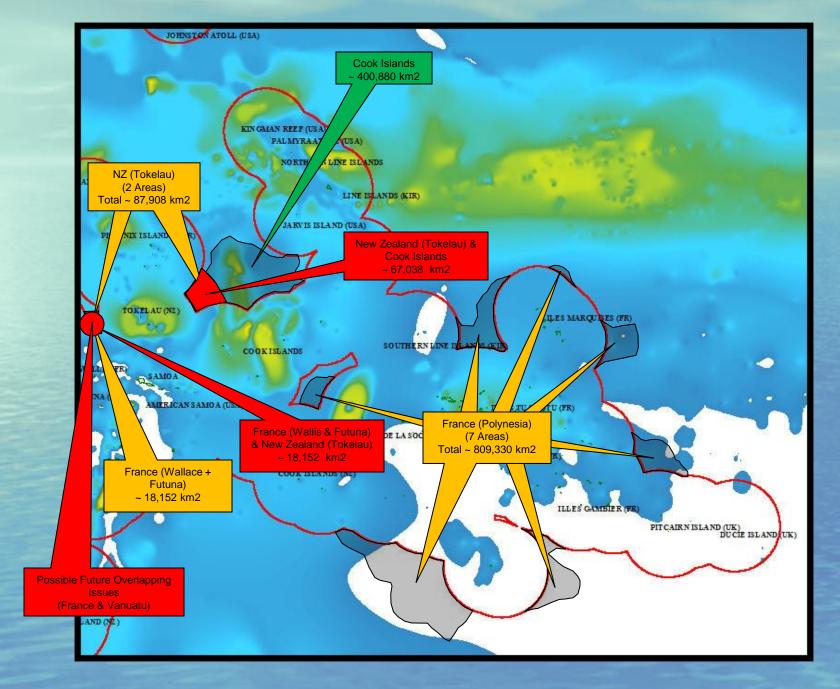
Oceania UNCLOS A76 Summary (Northwestern Quadrant)



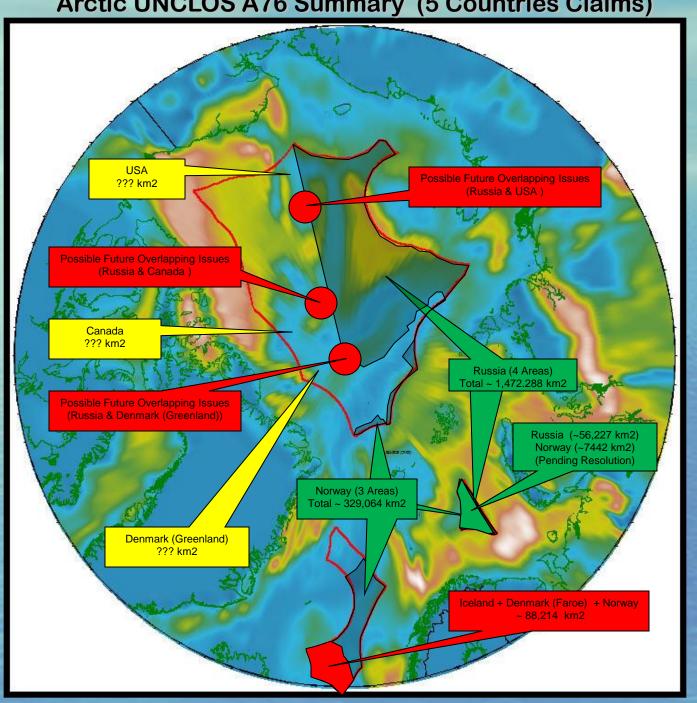
Oceania UNCLOS A76 Summary (Southwestern Quadrant)

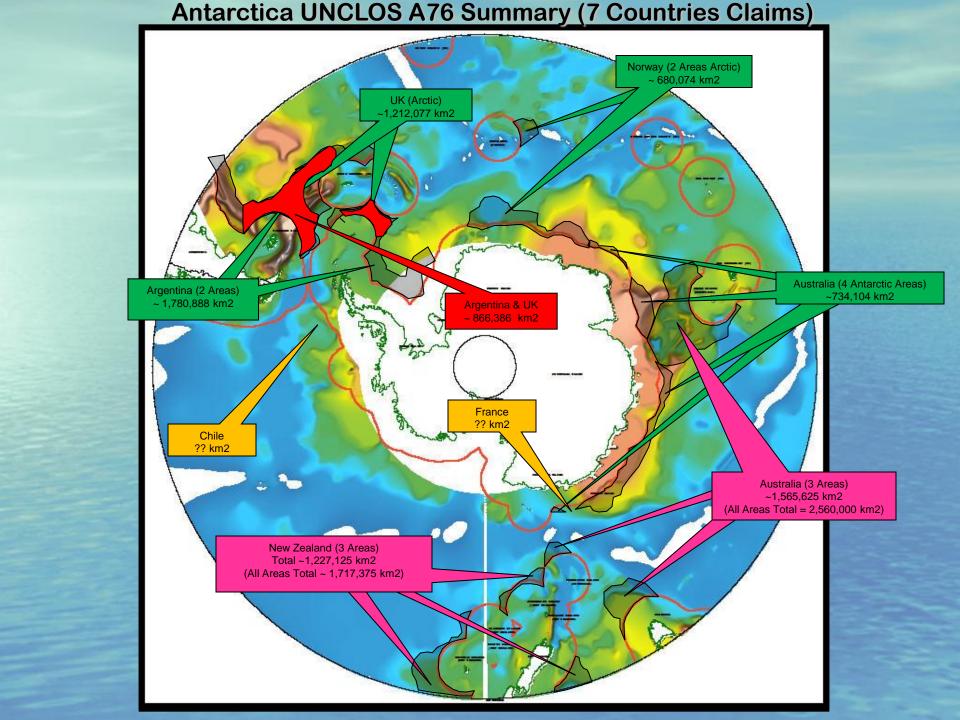


Oceania UNCLOS A76 Summary (Northeastern Quadrant)



Arctic UNCLOS A76 Summary (5 Countries Claims)





Summary

These new potential ECS maritime spaces will become the "*Next Frontier*" for all resource exploration / exploitation for decades to come

As of today, ~30,155,031 km2 of new possible/probable ECS of seabed based on the current 75 countries "Submissions & Preliminary Information" that has already been submitted to the CLCS

.... possibly 32 areas with approximate total area of ~2,711,107 km2 (~9%) will involve ECS maritime overlapping claim (OCA) disputes (beyond 200NM (EEZ)

... and a further possibility for up to 16 more areas (for the additional 9 Coastal States submissions yet to come) ...

It is quite obvious that we will be busy with

Law of the Sea activities for some time to come

Thank You

Questions ???

ROBERT VAN DE POLL

B.Sc (Earth Sciences) / M.Sc.E (Geodesy & Geomatics)
International Manager Law of the Sea
Fugro N.V.
rvandepoll@fugro.com