INTERNATIONAL HYDROGRAPHIC ORGANIZATION

INTERGOVERNMENTAL OCEANOGRAPHIC COMMISSION (of UNESCO)

IHO/IOC Form No. 1

UNDERSEA FEATURE NAME PROPOSAL

(See NOTE overleaf)

Ocean or Sea Atlantic Ocean		Name proposed	Santa Catarina Plateau	
Coordinates :	A - of midpoint or summit : I	Lat. 30° 37′ 44" S, Long. 4	4° 20′ 38"W.	
	kilometres in	lirection from		
and/or	B - extremities (if linear featu	re):		
	Lat	} to { Lat	ng	
Description (kin	nd of feature) : Plateau			
Identifying or ca	ategorizing characteristics (shape	, dimensions, total relief, leas	st depth, steepness, etc.):	
			km on its minor axis with a typical rough level of 500 m on its external escarpment.	
Associated featu	res : Rio Grande Terrace and F	lorianopolis High		
Chart reference	:			
Shown with nar	ne on chart No			
Shown but not	named on chart No			
Not shown but	within area covered by chart No	o. INT 201		
Reason for choi Santa Catarina S		ow associated with the featur	re to be named): The feature is offshore	
Discovery facts	:			
Date 1989	by (individuals or ship) The Bra	azilian ship NOc Alte Camar	ra – H-41	
By means of (ed	quipment) : Multi-channel seism	ic and Krup Atlas Deso 25		

Navigation used: Transit and GPS systems

Estimated positional accuracy in nautical miles: 0,1M


Description of survey (track spacing, line crossing, grid network, etc.) : seismic track spacing profiles were 50M while the bathymetric ones were 20M apart.

Nature and repository of other survey activities (dredge samples, cores, magnetics, gravity, photographs, etc.): Magnetic and gravity data were also acquired.

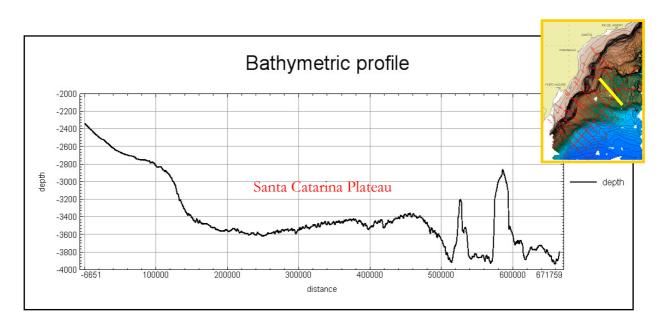
Supporting material: enclose, if possible, a sketch map of the survey area, profiles of the features, etc.,

with reference to prior publication, if any.

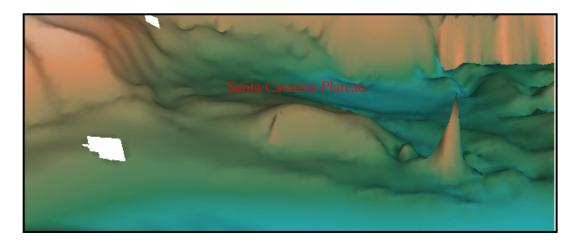
1) Seismic profile



2) Bathymetric profile



3) 3D view.



This Cruise was carried out by LEPLAC – The continental shelf survey during 1989 and were acquired by Almirante Câmara ship. The navigation systems used were Transit/GPS/Sonnar Doppler. The Bathymetric data were acquired employing echosounders suitable for deep waters and multi-channel seismic reflection equipment.

Submitted by: Brazilian Navy Hydrographic Center

Date: April, 2008

Address : Barão de Jaceguay Street – Ponta da Armação – Niterói – Rio de Janeiro - Brazil

ZIP code: 24.048-900

Concurred in by (if applicable): ___

Address:	 	 	

National Authority (if any): Directorate of Hydrographic and Navigation - DHN

Address : Barão de Jaceguay Street – Ponta da Armação – Niterói – Rio de Janeiro - Brazil

ZIP code: 24.048-900

NOTE: This form should be forwarded, when completed:

- a) If the undersea feature is located in territorial waters:to your "National Authority for Approval of Undersea Feature Names" or, if this does not
 exist or is not known, either to the International Hydrographic Bureau or to the
 Intergovernmental Oceanographic Commission (see addresses below);
- b) If the undersea feature is located in international waters:-

to the International Hydrographic Bureau or to the Intergovernmental Oceanographic Commission, at the following addresses :

International Hydrographic Bureau 4, quai Antoine 1^{er} B.P. 445 MC 98011 MONACO CEDEX

Principality of MONACO
Fax: +377 93 10 81 40

E-mail: info@ihb.mc

Intergovernmental Oceanographic Commission

UNESCO Place de Fontenoy 75700 PARIS FRANCE

Fax: +33 1 45 68 58 12 E-mail: info@unesco.org