INTERNATIONAL HYDROGRAPHIC ORGANIZATION

INTERGOVERNMENTAL OCEANOGRAPHIC COMMISSION (of UNESCO)

UNDERSEA FEATURE NAME PROPOSAL

| Name Proposed: | Maceio North Te | | | errace | Ocean or Sea: Atlantic Ocean | | | c Ocean |
|-------------------|--------------------------------------------------------------------------------|-------|--------------------------------------------------------------------|----------------------------------------------------------------------------------------------------------------------------------------------------------------------------------------------------|------------------------------|-----------------------------|----------------------------------------------------------------------------------------------------------------------------------------------------------------------------------------------------------------------------------------------------------------------------------------------------------|---------|
| Point Yes | best defines the feature Line Polygon Yes ould be clearly distinguisi | | Multiple point points | Multiple lines* | | Multiple polygons* | Combination of geometries* | |
| acometry of | | uny u | ounguior | | | 001 | | |
| | | | | Lat. | I | | Long | a. |
| | | | | | _ | | | |
| Coord | Coordinates: | | 09°16.94'S (Central Point) | | l Point) | 034°45.97'W (Central Point) | | |
| | | | 099 099 099 099 099 099 099 099 099 099 | 59.49'S 01.28'S 02.53'S 04.01'S 05.49'S 09.02'S 11.41'S 20.86'S 34.10'S 35.46'S 34.51'S 32.58'S 34.28'S 33.15'S 21.77'S 21.88'S 24.73'S 24.22'S | | | 034°49.37'W 034°39.91'W 034°39.91'W 034°36.39'W 034°31.43'W 034°31.43'W 034°36.82'W 034°36.82'W 034°40.71'W 034°29.65'W 034°29.65'W 034°40.37'W 034°40.37'W 034°40.37'W 034°44.84'W 034°44.84'W 034°50.79'W 034°50.79'W 034°59.62'W 034°59.62'W | |

| | Maximum Depth: -3800 m (considering the descending slope). | Steepness: | | |
|-------------------------|---------------------------------------------------------------|-------------------------------------------------|--|--|
| Feature Description: | Minimum Depth: -500 m (on top surface). | Shape: Irregular Triangle | | |
| | Total Relief: | Dimension/Size:60 Km x 45 Km (approximately) | | |

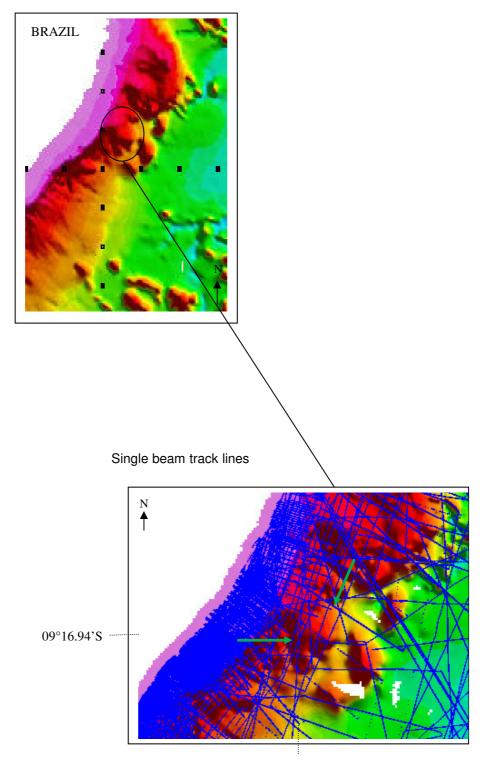
Associated Features: Recife Plateau, Alagoas Seamounts

| | Shown Named on Map/Chart: |
|-----------------------|--------------------------------------------------------|
| Chart/Map References: | Shown Unnamed on Map/Chart: 21040 (INT 2005) |
| | Within Area of Map/Chart: 20 (INT 202), 19002 (INT 22) |

Reason for Choice of Name: The feature is offshore Maceio City, the capital of Alagoas State. This name is used by the Brazilian scientific community since 70's.

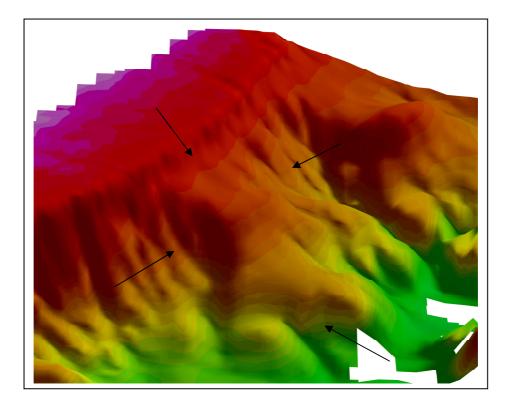
| Discovery Facts: | Discovery Date: Discoverer (Individual, Ship): | |
|------------------------------------------------------|------------------------------------------------------------------------------------------------------------------------------------------------------------------------------------------------------------|--|
| Supporting Survey Data, including Track Controls: | Date of Survey: Março/1994 Survey Ship: NHi Sirius Sounding Equipement: Sigle beam – Krup Atlas Deso 25 – Type of Navigation: GPS Estimated Horizontal Accuracy (nm): Survey Track Spacing: | |

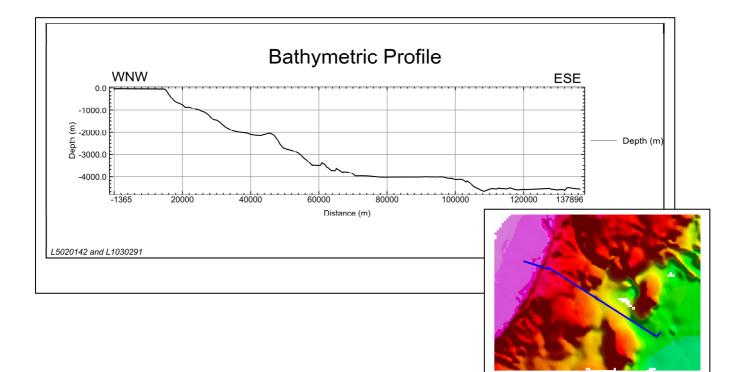
Location of Maceio North Terrace

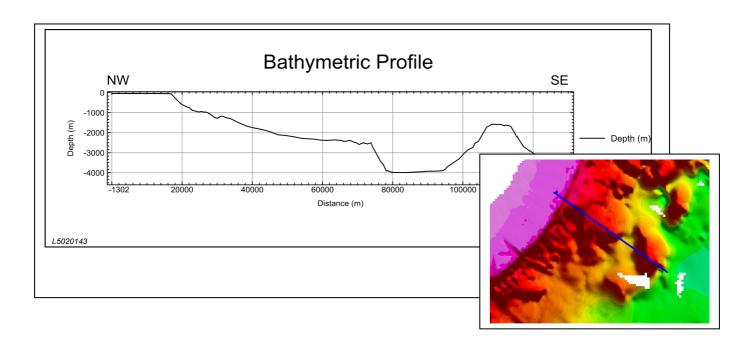


34°45.97'W

3D Model







| Proposer(s): | Name(s): Directorate of Hydrography and Navigation - DHN | | | |
|--------------|--------------------------------------------------------------------------------------------------------------------------------------|--|--|--|
| | Date: July 2010 | | | |
| | E-mail: ana.angelica@chm.mar.mil.br | | | |
| | Organization and Address: Barão de Jaceguay Street – Ponta da Armação – Niterói – Rio de Janeiro - Brazil ZIP code: 24.048-900 | | | |
| | Concurrer (name, e-mail, organization and address): | | | |