INTERNATIONAL HYDROGRAPHIC ORGANIZATION

INTERGOVERNMENTAL OCEANOGRAPHIC COMMISSION (of UNESCO)

UNDERSEA FEATURE NAME PROPOSAL

(Sea NOTE overleaf)

Note: The boxes will expand as you fill the form.

Name Proposed:	Okushiri Ridge	Ocean or Sea:	Japan Sea

Geometry that b	est defines the fea	ture (Yes/No) :				
Point	Line	Polygon	Multiple points	Multiple lines*	Multiple polygons*	Combination of geometries*
	Yes					

* Geometry should be clearly distinguished when providing the coordinates below.

	Lat. (e.g. 63°32.6'N)	Long. (e.g. 046°21.3'W)
	40°55.8'N	139°35.0'E
	41°19.7'N	139°40.8'E
	42°08.9'N	139°26.9'E
	42°16.5'N	139°33.7'E
	43°03.7'N	139°20.5'E
Coordinates:	43°09.2'N	139°14.5'E
	43°13.7'N	139°13.9'E
	43°27.7'N	139°17.4'E
	43°30.2'N	139°15.7'E
	43°58.1'N	139°14.7'E
	44°09.3'N	139°10.5'E

Faatara	Maximum Depth :	3300 m	Steepness :	
Feature Description:	Minimum Depth :	Above sea level	Shape :	
Description:	Total Relief :	> 3300 m	Dimension/Size :	~400 km in length

Associated Features:	Kaiyo Seamount, Shiribeshi Seamount, Japan Ba	sin
----------------------	---	-----

	Shown Named on Map/Chart:	Japanese bathymetric chart 6311
Chart/Map References:	Shown Unnamed on Map/Chart:	
	Within Area of Map/Chart:	

Reason for Choice of Name (if a	Named after the Okushiri Island, which is the emerged portion of the ridge.	
person, state how associated with the		
feature to be named):		l

Discovery Facts:	Discovery Date:	Unknown
Discovery Facis.	Discoverer (Individual, Ship):	Unknown

Summerting Summer Data including	Date of Survey:	July, August 1993; April, May 1995	
	Survey Ship:	S/V Meiyo	
	Sounding Equipment:	SeaBeam 2000	
Supporting Survey Data, including Track Controls (1 of 2):	Type of Navigation:	GPS with Selective Availability	
Track Controls (1 of 2).	Estimated Horizontal Accuracy (nm):	0.054 nm	
	Survey Track Spacing: See Fig. 3 (less than 8		
	Supporting material can be submitted as	Annex in analog or digital form.	

	Date of Survey:	June, July 2001; July 2003; May, June 2008
	Survey Ship:	R/V Yokosuka
Supporting Survey Data, including	Sounding Equipment:	SeaBeam 2112
Track Controls (2 of 2):	Type of Navigation:	GPS without Selective Availability
	Estimated Horizontal Accuracy (nm):	0.014 nm
	Survey Track Spacing:	See Fig. 3 (less than 7.5 km)
	Supporting material can be submitted as	Annex in analog or digital form.

	Name(s):	JCUFN
	Date:	Sep. 21, 2012
	E-mail:	ohara@jodc.go.jp
Proposer(s):	Organization and Address:	Hydrographic and Oceanographic Department of Japan 2-5-18 Aomi, Koto-ku, Tokyo 135- 0064, Japan
	Concurrer (name, e-mail, organization and address):	

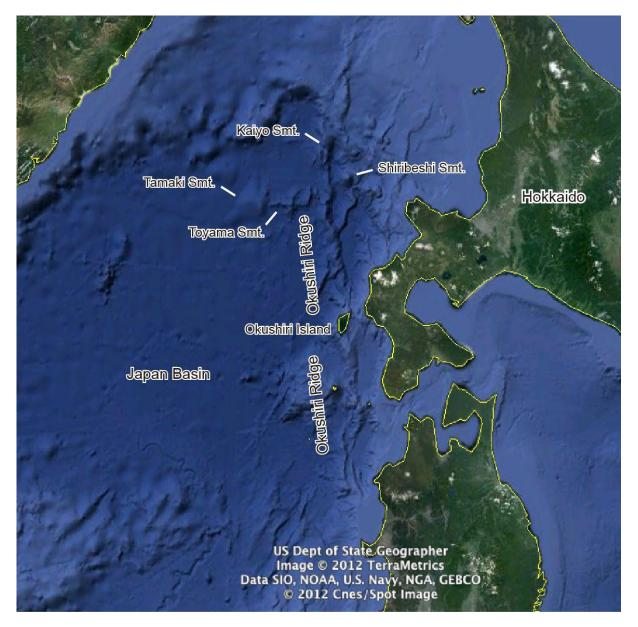
Remarks:	 Relevant papers are: Okamura et al., 2002, Tectonic, geochemical and biological studies in the eastern margin of the Japan Sea: preliminary results of Yokosuka/Shinkai 6500 YK01-06 cruise, JAMSTEC Deep Sea Res, 20, 77-114.
	 Okamura et al., 2005, Paleoseismology of deep-sea faults based on marine surveys of northern Okushiri Ridge in the Japan Sea, Journal of Geophysical Research, 110, B09105, doi: 10.1029/2004JB003135.

NOTE : This form should be forwarded, when completed :

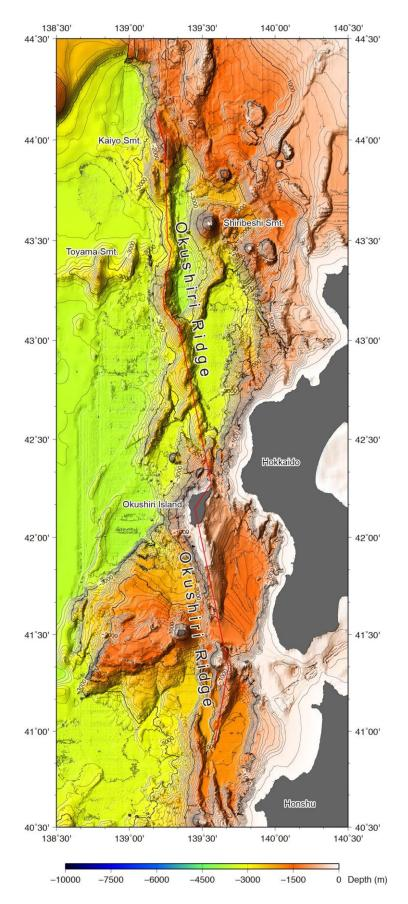
- a) If the undersea feature is located <u>inside the external limit</u> of the territorial sea :to your "National Authority for Approval of Undersea Feature Names" (see page 2-9) or, if this does not exist or is not known, either to the IHB or to the IOC (see addresses below);
- b) If at least 50 % of the undersea feature is located <u>outside the external limits</u> of the territorial sea :-

to the IHB or to the IOC, at the following addresses :

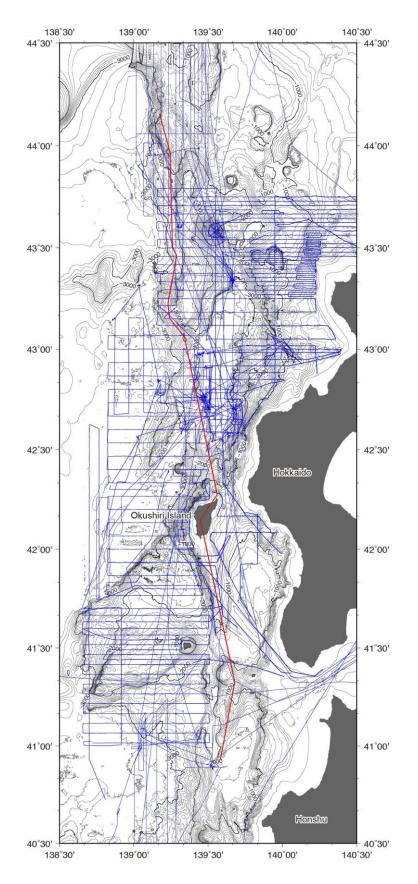
International Hydrographic Bureau (IHB) 4, Quai Antoine 1er B.P. 445 MC 98011 MONACO CEDEX <u>Principality of MONACO</u> Fax: +377 93 10 81 40	Intergovernmental Oceanographic Commission (IOC) UNESCO Place de Fontenoy 75700 PARIS <u>France</u> Fax: +33 1 45 68 58 12
E-mail: info@ihb.mc	E-mail: info@unesco.org



Fi.g 1. Index map showing the locations of Kaiyo Seamount and Okushiri Ridge based on captured Google Earth image. Hokkaio is the northernmost part of Japan. Tamaki Seamount was accredited by SCUFN-24. Toyama Seamount is included in ACUF Gazetteer.



Fi.g 2. Color shaded bathymetric map of Okushiri Ridge and Kaiyo Seamount. Contours are in 100 m. The line delineating the feature is shown in red.



Fi.g 3. Bathymetric map of Okushiri Ridge and Kaiyo Seamount. Contours are in 100 m. The line delineating the feature is shown in red. Ship tracks are aslo shown in blue.