INTERNATIONAL HYDROGRAPHIC **ORGANIZATION**

INTERGOVERNMENTAL OCEANOGRAPHIC COMMISSION (of UNESCO)

UNDERSEA FEATURE NAME PROPOSAL (See NOTE overleaf)

Note: The boxes will expand as you fill the form.

*************************************			· · · · · · · · · · · · · · · · · · ·
Name Proposed:	Penxinan Ridge	Ocean or Sea:	the South China Sea

Geometry that b	est defines the fea	ature (Yes/No) :				
Point	Line	Polygon	Multiple points	Multiple lines*	Multiple polygons*	Combination of geometries*
		Yes				

^{*} Geometry should be clearly distinguished when providing the coordinates below.

	Lat. (e.g. 63°32.6'N)	Long. (e.g. 046°21.3'W)
	09° 28.9′ N	109° 41.1′ E
	10° 08.0′ N	109° 48.5′ E
	10° 14.6′ N	110° 10.9′ E
	10° 52.6′ N	110° 20.9′ E
	11° 15.2′ N	110° 40.8′ E
	11° 41.0′ N	110° 39.4′ E
	11° 51.9′ N	110° 49.2′ E
	12° 00.5′ N	110° 25.3′ E
	12° 23.7′ N	110° 28.5′ E
	12° 38.6′ N	110° 46.3′ E
	12° 39.4′ N	111° 02.4′ E
	12° 48.6′ N	111° 07.7′ E
	13° 04.9′ N	110° 57.8′ E
	13° 20.0′ N	111° 24.6′ E
	13° 12.7′ N	111° 41.3′ E
	13° 00.6′ N	111° 47.3′ E
	12° 51.3′ N	112° 04.8′ E
Coordinates:	12° 45.2′ N	112° 09.0′ E
	12° 35.6′ N	111° 51.3′ E
	12° 11.1′ N	111° 37.6′ E
	12° 10.6′ N	111° 44.9′ E
	12° 01.3′ N	111° 52.3′ E
	11° 51.5′ N	111° 47.1′ E
	11° 49.6′ N	111° 57.2′ E
	11° 41.4′ N	111° 55.2′ E
	11° 30.5′ N	111° 35.1′ E
	11° 21.1′ N	111° 48.7′ E
	11° 14.4′ N	111° 48.8′ E
	11° 05.7′ N	111° 28.6′ E
	10° 38.0′ N	111° 11.8′ E
	10° 19.3′ N	111° 00.1′ E
	09° 58.7′ N	110° 42.3′ E
	09° 44.0′ N	110° 38.8′ E
	09° 34.2′ N	110° 30.3′ E
	09° 22.1′ N	109° 46.0′ E

	09° 28.9′ N		109° 41.1′	Е	
Maximum Depth:	4000m	Steepr	ness :		
Minimum Depth:		Shape		Irregular	
Total Relief :	3500m			450km×120km	
	comprises of several se	amounts, hi			
	Shown Named on Map/Ch	art:			
į			GEBCO 5.06		
į					
	Discovery Date: 1998		1998		
	Discoverer (Individual, Shi	al, Ship): R/V Haiyang Sih		ng Sihao	
	Data of Curron		1000 2001		
j				a Cibaa	
\$			Multi-beam sounding syste		
	· · · · · · · · · · · · · · · · · · ·		• •		
			2112)		
		racv (nm).	<=0.08 nm		
	Survey Track Spacing:	acy (IIII).	4nm		
	Supporting material can be	submitted as		g or digital form.	
				U	
	Name(s):		Zhu Benduc	o, Huang Wenxing	
	Name(s): Date:		Zhu Benduc 2016.8.10	o, Huang Wenxing	
	Date: E-mail:		2016.8.10 Zhubenduo	@163.com	
	Date:		2016.8.10 Zhubenduo Guangzhou	@163.com Marine Geological	
	Date: E-mail:		2016.8.10 Zhubenduo Guangzhou Survey, Chi	@163.com	
	me (if a ted with the i	Penxinan Ridge lies in comprises of several se from southwest to north Shown Named on Map/Charts Shown Unnamed on Map/Charts Me (if a ted with the it is to the southwest of Discovery Date: Discovery Date: Discoverer (Individual, Shipting Sounding Equipment: Including Type of Navigation:	Penxinan Ridge lies in the western comprises of several seamounts, hi from southwest to northeast. Shown Named on Map/Chart: Shown Unnamed on Map/Chart: Within Area of Map/Chart: Within Area of Map/Chart: Denxinan Ridge is named after its in it is to the southwest of South China it is to the southwest of South China Discovery Date: Discovery Date: Discovery Clindividual, Ship): Date of Survey: Survey Ship: Sounding Equipment:	Penxinan Ridge lies in the western slope of the Scomprises of several seamounts, hills and basins from southwest to northeast. Shown Named on Map/Chart: Shown Unnamed on Map/Chart: Within Area of Map/Chart: Within Area of Map/Chart: Penxinan Ridge is named after its relative positi it is to the southwest of South China Sea Basin. Discovery Date: 1998 Discoverer (Individual, Ship): R/V Haiyar Survey Ship: R/V Haiyar Sounding Equipment: Multi-beam Including (Seabeam Type of Navigation: DGPS	

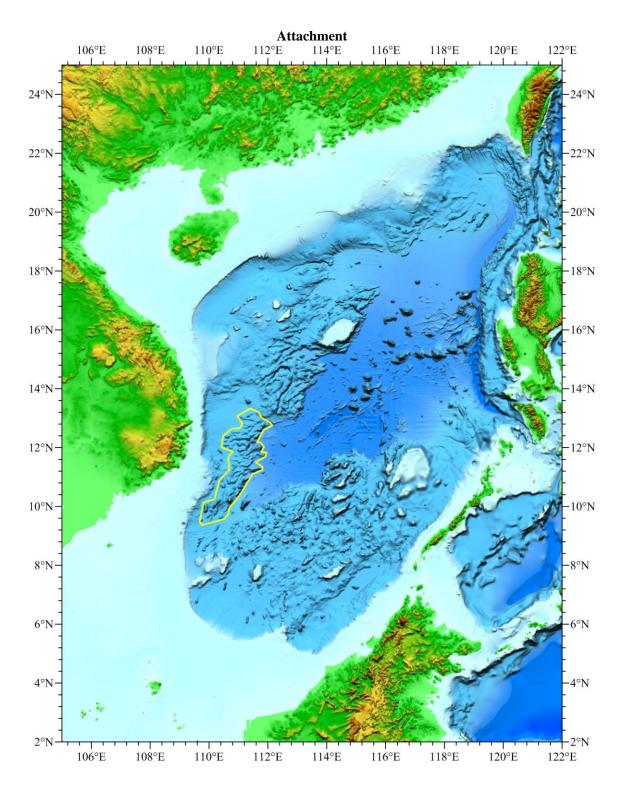
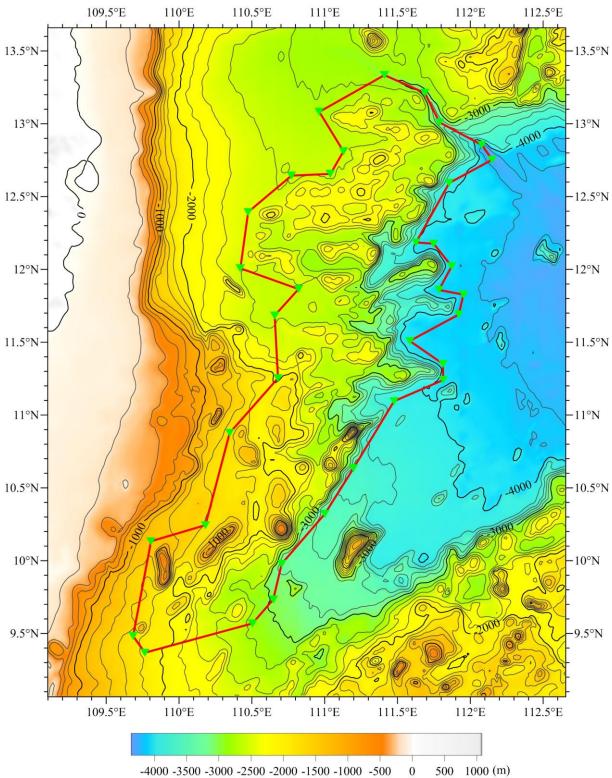


Fig.1 Index map showing the location of Penxinan Ridge



-4000 -3500 -3000 -2500 -2000 -1500 -1000 -500 0 500 1000 (Fig.2 Bathymetric map of Penxinan Ridge (Contours are in 200 m)

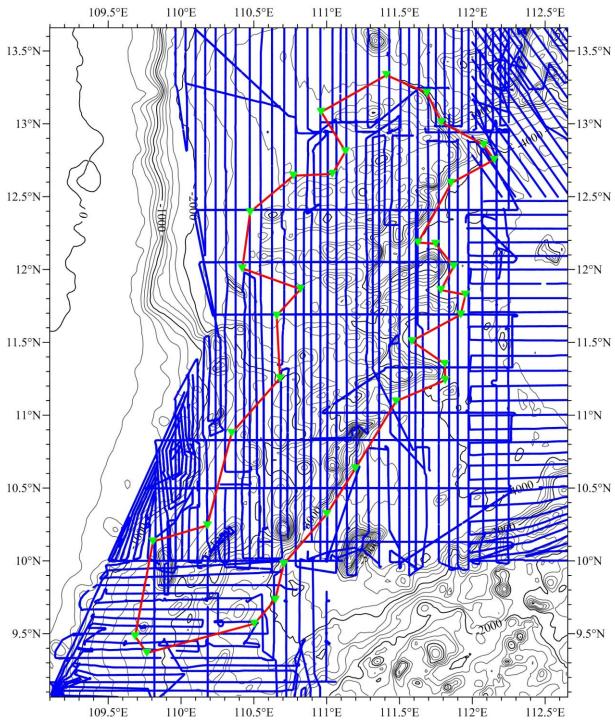


Fig.3 Bathymetric map of Penxinan Ridge overlain with track lines (Contours are in 200 m, blue lines for the track lines)

