INTERNATIONAL HYDROGRAPHIC **ORGANIZATION**

INTERGOVERNMENTAL OCEANOGRAPHIC **COMMISSION (of UNESCO)**

Atlantic Ocean

Nautical Chart 2

UNDERSEA FEATURE NAME PROPOSAL (Sea NOTE overleaf)

Ocean or Sea:

Note: The boxes will expand as you fill the form.

Name Proposed: Bigarella seamount

Associated Features:

Chart/Map References:

Geometry that bes	t defines the fea	ature (Yes/No)				
Point	Line	Polygon	Multiple points	Multiple lines*	Multiple polygons*	Combination of geometries*
Yes		Yes				
* Geometry should	be clearly distin	guished when	providing the coordina	ates below.		
			Lat. (e.g. 63°32.6'N	1)	Long. (e.g. 04	16°21.3'W)
		C	entral point 28° 41.05		Central point 37	
			28° 42.66544' S		37° 11.99366' W	
			28° 40.65484' S		37° 9.98166' W	
			28° 38.64358' S		37° 8.67	386' W
			28° 37.93357' S		37° 7.56726' W	
			28° 35.83265' S		37° 6.69	540' W
			28° 35.00392' S		37° 4.21393' W	
			28° 34.44151' S		37° 2.00073' W	
			28° 34.44151' S		36° 59.21747' W	
			28° 34.97432' S		36° 58.07733' W	
			28° 35.98062' S		36° 55.19347' W	
			28° 38.28858' S		36° 52.54	
Coordinates:			28° 40.47740' S		36° 52.04	
			28° 42.87238' S		36° 52.07	
			28° 45.03003' S		36° 52.37	
			28° 45.82787' S		36° 52.64	
			28° 47.03922' S		36° 52.57	
			28° 48.92963' S		36° 53.31560' W	
			28° 50.49469' S		36° 53.48327' W	
			28° 54.74491' S		36° 51.70600' W	
			28° 54.92194' S		36° 52.98027' W	
			28° 49.19542' S		37° 0.52527' W	
			28° 46.68470' S		37° 5.65586' W	
			28° 42.66544' S		37° 11.99366' W 37° 11.99366' W	
			28° 42.66544' S		37 11.99	300° VV
	Mavimu	m Depth:	4060 m	Steepness:	12°-	20°
Feature		m Depth:	1007 m	Shape:	Con	
	Total Re		3053 m	Dimension		km x 50 km
Description:	1 Otal Kt	1101.	JUJJ III		DIZE. JU	NIII X DU KIII

Reason for Choice of Name (if a	ão José Bigarella (1923–2	2016) is an icon of geology	in Brazil. He was born on
person, state how associated with the	september 1923 and g	raduated as a chemical	engineer, a course that


Shown Named on Map/Chart:

Shown Unnamed on Map/Chart: Within Area of Map/Chart:

feature to be named):

completed his technical training in chemistry (1943) and industrial chemistry (1945). In 1944, he began to exercise his exceptional ability as a researcher and a year later entered the Institute of Biology and Technological Research (IBTP). He was an acute observer of natural reality, which led him to try to understand why the indigenous

Inhabitant's rubbish dumps, composed mainly of shells (and called sambaguis), were located far from the coastline. His attempt to explain indigenous customs marked the beginning of his study of beach dynamics. He was a pioneer in the explanation of the sedimentation of the immense Brazilian coast and of sea-level variation during the Quaternary in Brazil. Bigarella was invited to occupy chair 22 of the Academy of Letters of the Paraná State. Bigarella established his vocation as a researcher when he joined the teaching body of the Federal University of Paraná (UFPR) in 1949, as professor of mineralogy and petrology. As recognition for the excellence of his scientific contributions he was twice decorated by the Presidency of the Federative Republic of Brazil. In 1995, he was awarded the title of Commander of the National Order of Scientific Merit (Comendador da Ordem Nacional do Merito Científico) and, in 2000, that of Commander of the Great-Cross of the National Order of Scientific Merit (Grã-Cruz da Ordem Nacional do Mérito Científico). Bigarella, who had received, from the Brazilian Society of Geology in 1966, the Jose Bonifácio de Andrade e Silva gold medal, the major decoration of the entity, also received prizes from the Institute of Engineering of Paraná (1969), from the National Research Council CNPq (1992), and from the Heleno Fragoso Center for Human Rights. He was also honored with the titles of Honorary Citizen of the State of Parana' (1997), of Emeritus Outstanding Figure of the municipality of Curitiba (1998), and Honorary Citizen of the municipality of Matinhos (1999).



Discovery Facts:	Discovery Date:	unknown
Discovery Facts.	Discoverer (Individual, Ship):	unknown

	Date of Survey:	1972, 1981, 1984, 1996, 2017.
Supporting Survey Data, including	Survey Ship:	Hayes; Melville; Knorr; Thomas
Track Controls:		Washington; Robert D. Conrad; NPqHo
		Vital de Oliveira.

Sounding Equipement:	Multibeam – Seabeam 2100, EM710 / EM122. Singlebeam –Raytheon 193 PFR; 3.5-
	12 KHz Wide Beam-Gift Recorders.
Type of Navigation:	GPS
Estimated Horizontal Accuracy (nm):	
Survey Track Spacing:	Full bottom covered
Supporting material can be submitted as Annex in analog or digital form.	

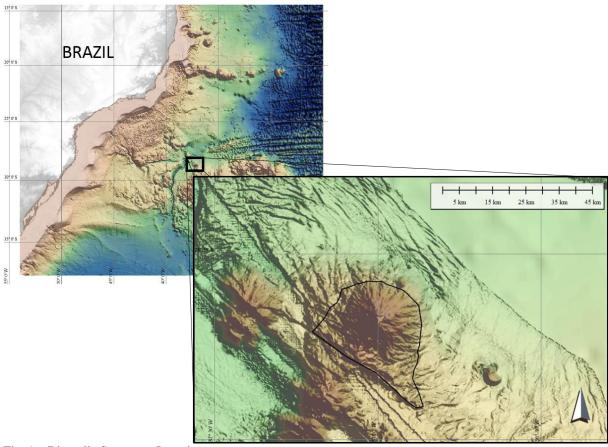


Fig. 1 – Bigarella Seamount Location.

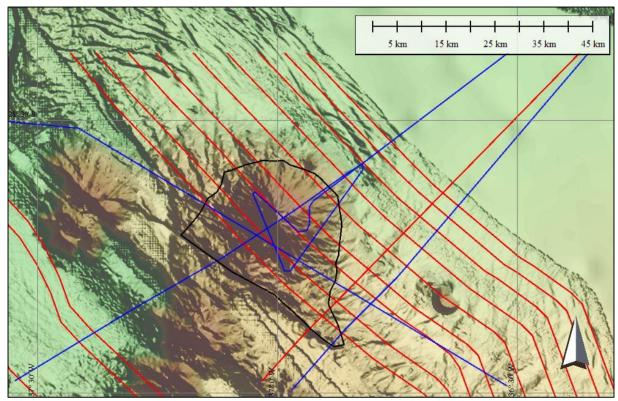


Fig. 2 - Track line: red lines: multibeam data; blue lines: singlebeam data.

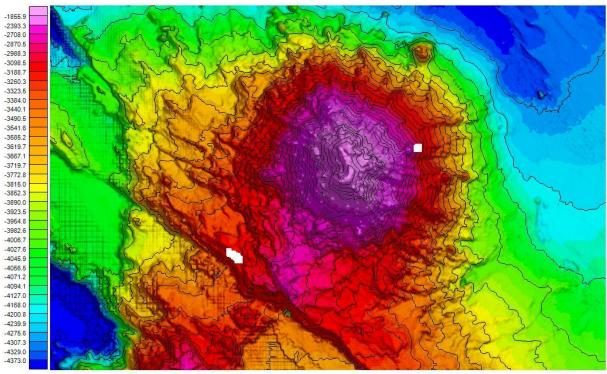


Fig. 3 - Bathymetric Grid.

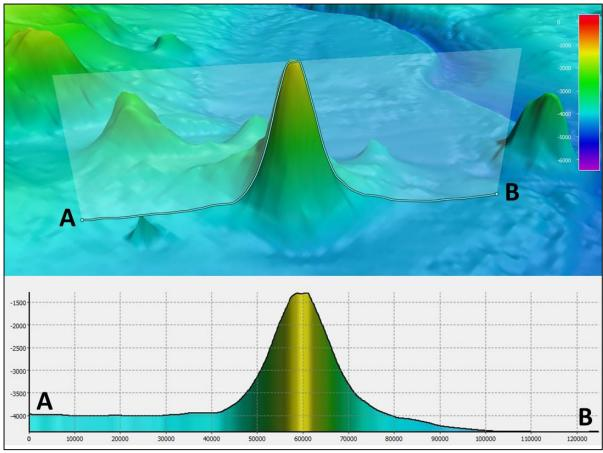


Fig. 4 - Bathymetric Grid - Profile 1.

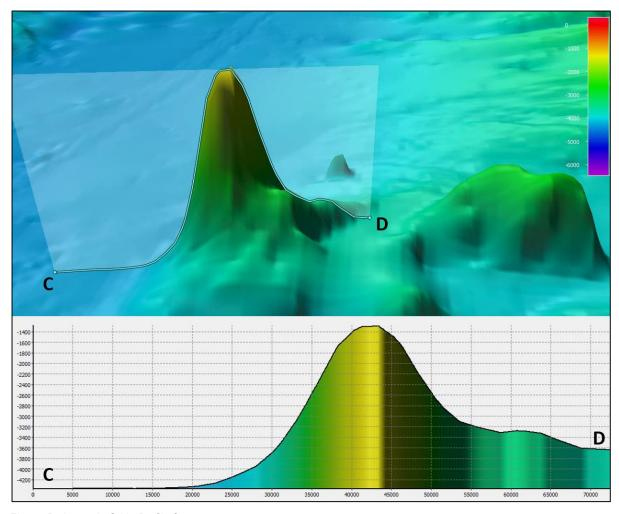


Fig. 5 - Bathymetric Grid - Profile 2.

	Name(s):	Directorate of Hydrography and Navigation		
	Date:	August 2018		
	E-mail:	lorena.sampaio@marinha.mil.br		
Proposer(s):	Organization and Address:	Directorate of Hydrography and Navigation Barão de Jaceguay Street – Ponta da Armação – Niterói – Rio de Janeiro – Brazil - ZIP code: 24.048-900		
	Concurrer (name, e-mail, organization and address):			

Remarks:	

 $\ensuremath{\textbf{NOTE}}$: This form should be forwarded, when completed :

a) If the undersea feature is located <u>inside the external limit</u> of the territorial sea :-

to your "National Authority for Approval of Undersea Feature Names" (see page 2-9) or, if this does not exist or is not known, either to the IHB or to the IOC (see addresses below);

b) If at least 50 % of the undersea feature is located <u>outside the external limits</u> of the territorial sea :-

to the IHB or to the IOC, at the following addresses :

International Hydrographic Bureau (IHB)

4, Quai Antoine 1er

B.P. 445

MC 98011 MONACO CEDEX

Principality of MONACO Fax: +377 93 10 81 40

E-mail: info@ihb.mc

Intergovernmental Oceanographic Commission (IOC)

UNESCO

Place de Fontenoy 75700 PARIS

<u>France</u>

Fax: +33 1 45 68 58 12 E-mail: info@unesco.org