INTERNATIONAL HYDROGRAPHIC ORGANIZATION

INTERGOVERNMENTAL OCEANOGRAPHIC COMMISSION (of UNESCO)

UNDERSEA FEATURE NAME PROPOSAL

(See IHO-IOC Publication B-6 and NOTE overleaf)

Note: The boxes will expand as you fill the form.

		XX 1111C
Name Proposed: Zivou Hill	Ocean or Sea:	Weddell Sea

Geometry that best defines the feature (Yes/No):						
Point	Line	Polygon	Multiple	Multiple	Multiple	Combination
			points	lines*	polygons*	of geometries*
		Yes				

^{*} Geometry should be clearly distinguished when providing the coordinates below.

	Lat. (e.g. 63°32.6'N)	Long. (e.g. 046°21.3'W)
	62 °15.0' S (Summit)	39 °50.3' W (Summit)
	62 °13.4' S (Bottom)	39 °55.2' W (Bottom)
	62 °15.4' S	39 °56.7' W
	62 °17.5' S	39 °54.0' W
Coordinates:	62 °19.5' S	39 °50.8' W
	62 °19.0' S	39 °41.8' W
	62 °15.4' S	39 °44.6' W
	62 °13.0' S	39 °42.2' W
	62 °11.3' S	39 °44.2' W
	62 °10.8' S	39 °48.8' W
	62 °11.6' S	39 °53.6' W
	62 °13.4' S (Bottom)	39 °55.2' W (Bottom)

Footomo	Maximum Depth:	2800m	Steepness:	
Feature	Minimum Depth:	1918m	Shape :	
Description:	Total Relief:	882m	Dimension/Size:	11.3km×8.8km

Associated Features:	located in the Weddell Sea
<u></u>	······································

	Shown Named on Map/Chart:	
Chart/Map References:	Shown Unnamed on Map/Chart:	GEBCO 5.16
	Within Area of Map/Chart:	

Reason for Choice of Name (if a
person, state how associated with
the feature to be named):

Ziyou is one of Confucius's most famous disciples and one of the ten great philosophers of Confucius, who is famous for versatility and being skilled in politics.

Diagovery Footo	Discovery Date:	Jan. 2018
Discovery Facts:	Discoverer (Individual, Ship):	R/V XiangyanghongNo.01

	Date of Survey:	Jan.2018
	Survey Ship:	R/V XiangyanghongNo.01
	Sounding Equipment:	Multi-beam sounding system
Supporting Survey Data,		(Seabeam3012)
including Track Controls:	Type of Navigation:	VERIPOS LD7
	Estimated Horizontal Accuracy, in nautical miles (M):	0.08nm higher
	Survey Track Spacing:	4.74nm
	Supporting material can be submitted as Annex in analog or digital form.	

	Name(s):	First Institute of
		Oceanography, State Oceanic
		Administration, China
	Date:	Jul. 2018
Proposer(s):	E-mail:	zhengyp@fio.org.cn
	Organization and Address:	No. 6 Xianxialing Road,
		Qingdao
	Concurrer (name, e-mail,	Chinese Arctic and Antarctic
	organization and address):	Administration

	This proposal has been reviewed and approved by China
Remarks:	Subcommittee on Undersea Feature Names (CCUFN).
	No.1 Fuxingmenwai Street, Xicheng District, Beijing, China,
	100860
	heyunxu@sina.com

NOTE: This form should be forwarded, when completed:

a) If the undersea feature is located <u>inside the external limit</u> of the territorial sea:

- to your "National Authority for Approval of Undersea Feature Names" (see Publication B-6) or, if this does not exist or is not known, either to the IHO or to the IOC (see addresses below);

b) If at least 50 % of the undersea feature is located <u>outside the external limits</u> of the territorial sea:

UNESCO

France

Place de Fontenoy

75700 PARIS

- to the IHO or to the IOC, at the following addresses :

International Hydrographic Organization (IHO)

Intergovernmental Oceanographic Commission (IOC)

4b, Quai Antoine 1er

B.P. 445

MC 98011 MONACO CEDEX

Principality of MONACO

Fax: +377 93 10 81 40 Fax: +33 1 45 68 58 12
E-mail: info@iho.int E-mail: info@unesco.org

Web: http://ioc-unesco.org/

ANNEX

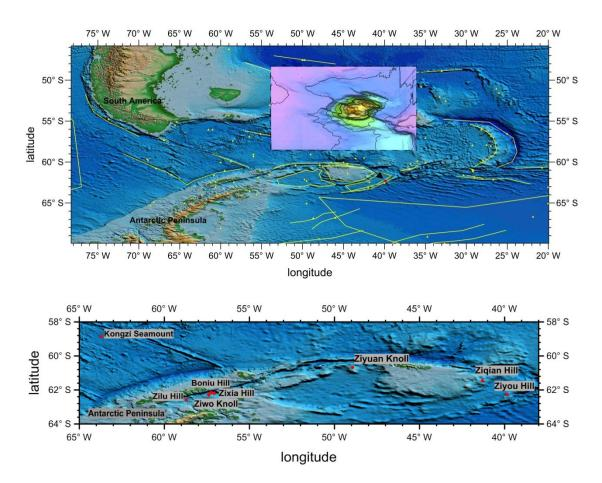


Fig.1. Index map showing the location of Ziyou Hill

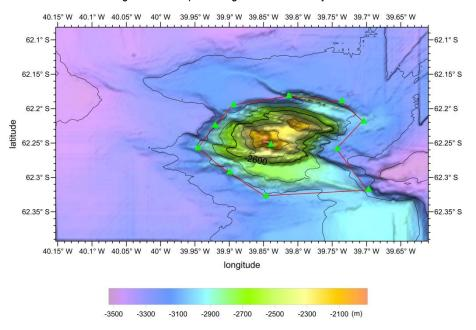


Fig.2. Bathymetric map of Ziyou Hill. Contours are in 200m

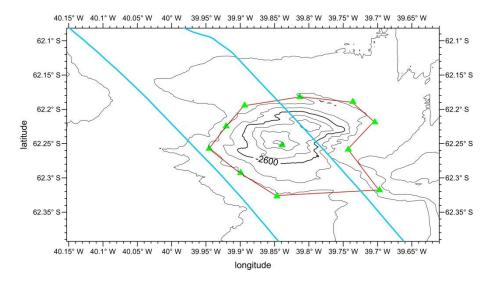


Fig.3. Bathymetric map of Ziyou Hill, showing track lines. Contours are in 200m

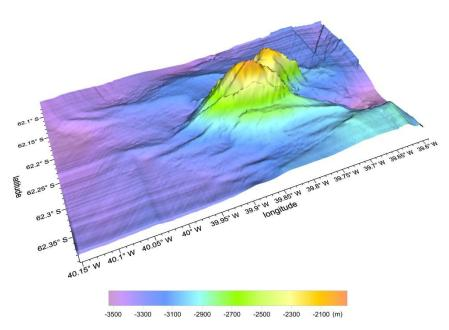


Fig.4. 3-D bathymetric map of Ziyou Hill

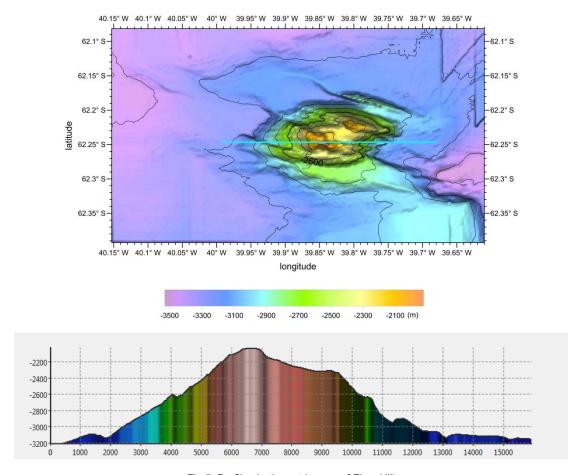


Fig.5. Profiles bathymetric map of ZiyouHill