Naming Proposal Form of Undersea Features on the International Seabed

Note: The form unit can be expanded when filling out this form.

To be named Baihou Seamount	Located Ocean	East Pacific Ocean
-----------------------------	---------------	--------------------

The geor	metry that	best delimit	ts the unde	ersea feature	s(Y/N)	
Point	Line	Polygon	Multi- points	Multi-lin es*	Multiple polygons	Multiple geometric combinations
		Y				

^{*} The geometry should be clearly reflected when the following coordinates are provided.

	Latitude (e.g. 63°32.6′N)	Longitude (e.g. 046°21.3′W)
	12°21.3′N (Vertex)	141°57.6′W (Vertex)
	12°21.7′N (Bottom)	142°00.0′W (Bottom)
	12°22.6′N	141°59.6′W
	12°23.1′N	141°58.7′W
	12°23.5′N	141°58.0′W
	12°23.7′N	141°57.1′W
	12°23.4′N	141°56.2′W
	12°22.6′N	141°55.5′W
Coordinates	12°21.5′N	141°55.1′W
	12°20.2′N	141°55.2′W
	12°19.3′N	141°55.4′W
	12°18.6′N	141°55.9′W
	12°18.3′N	141°57.0′W
	12°18.6′N	141°58.5′W
	12°19.4′N	141°59.5′W
	12°20.6′N	142°00.1′W
	12°21.7′N (Bottom)	142°00.0′W (Bottom)

	Maximum water	4865m	Slope	
Description of	depth		Stope	
Undersea	Minimum water	3597m	Chama	
Features	depth		Shape	
	Height	1268m	Scale	10km×10km

Description of	Baihou Seamount is located about 94 km northwest of Egiazarov Seamount, with an
Related Undersea	overlooking shape of circle.
Features	

Reference	Chart/Map labeled with the named undersea
Chart/Map	feature
Chart/Map	Chart/Map labeled with the unnamed undersea GEBCO 5.07

feature	
Chart/Map labeled with area of the undersea	
feature	

Reason for choosing the name (if it is a person's name, the relationship with

the entity to be named

should be stated):

We name 6 features in this area after 6 kinds of seabird of family Hydrobatidae, which usually appear in the Pacific Ocean. The Polynesian storm petrel is a typical oceanic seabird of family Oceanitidae, order Procellariiformes. It is distributed near several islands in the Pacific Ocean. This seamount is named after Baihou, the name of the Polynesian storm petrel in Chinese.



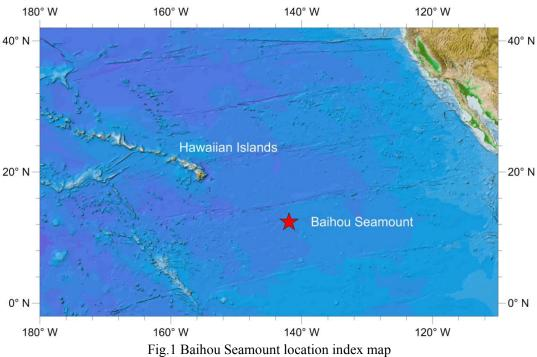
Facts	o.f	Discovery dat	e	Sep. to Nov., 2017
Facts Discovery	of	Discoverer	(individual,	Xiangyanghong 06, Chinese scientific research ship
Discovery		vessel)		

	Survey date	Sep. to Nov., 2017
	Survey vessel	Xiangyanghong06, Chinese scientific research ship
Obtained Survey	Sounding equipment	Multibeam sounding system (EM122)
Data Supporting	Navigation type	GPS
for This	Estimated horizontal	≤0.08 nm
Discovery,	accuracy (nautical miles)	
Including Line	Line spacing (nautical	5nm
Control:	mile)	
	Support materials can be s	ubmitted as attachments in mock or digital form: see
	attachment	

	Name	China Minmetals Corporation
	Date	April 8, 2018
NamingProposer	E-mail:	support@minmetals.com
	Unit and address	Block A, Minmetals Plaza, No. 3 Chaoyangmen North
	Unit and address	Street, Dongcheng District, Beijing

Remarks	This proposal has been reviewed and approved by China Subcommittee on Undersea
	Feature Names (CCUFN).
	No.64 Fuchengmennei Street, Xicheng District, Beijing, China, 100812
	heyunxu@sina.com

Appendix



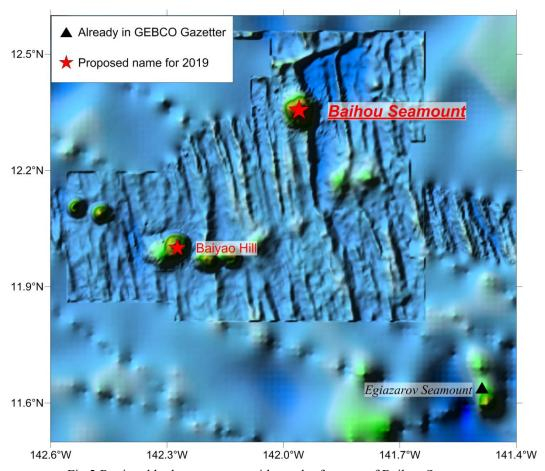


Fig.2 Regional bathymetry map with nearby features of Baihou Seamount

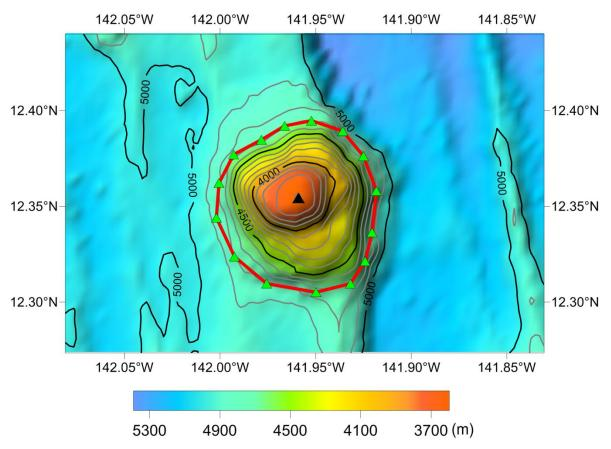


Fig.3 Baihou Seamount topographic map (isobath line spacing of 100m)

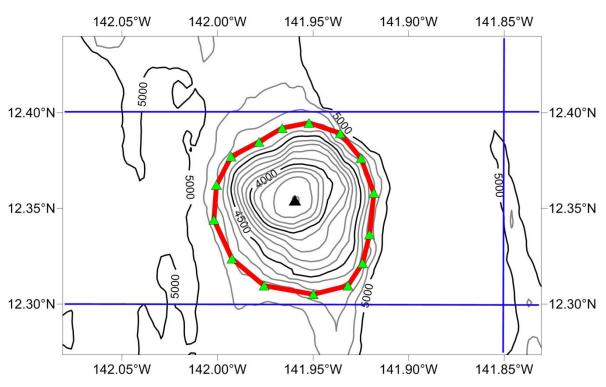


Fig.4 Yuhu Hill isobath line and survey line map (the isobath line spacing is 100m, the blue line is the survey line)

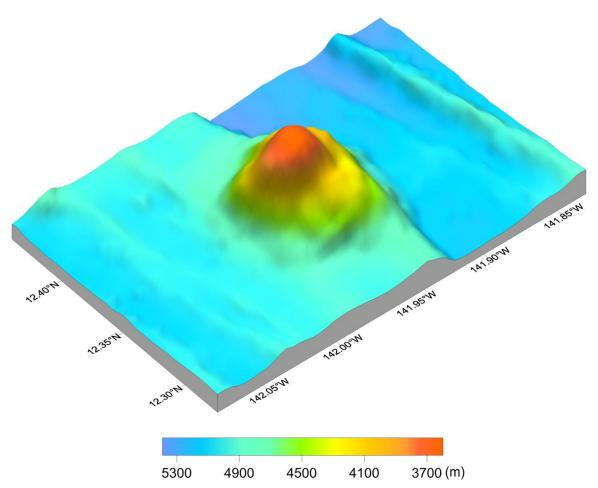


Fig.5 Three-dimensional topographic map of Baihou Seamount

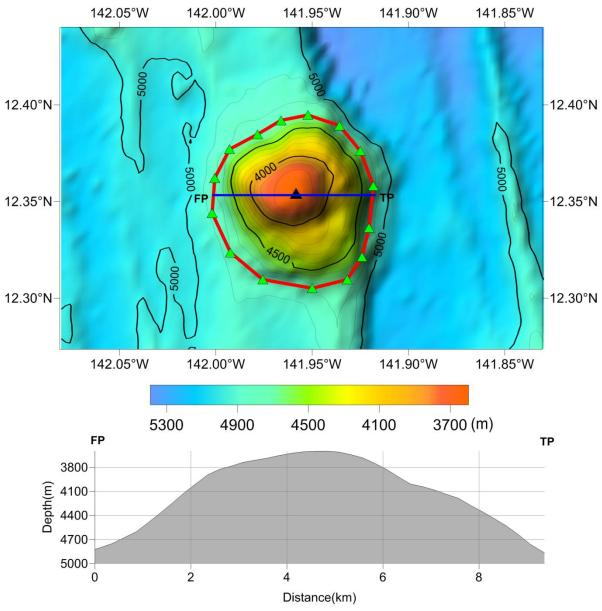


Fig.6 Terrain profile of Baihou Seamount