UNDERSEA FEATURE NAME PROPOSAL

(See IHO-IOC Publication B-6 and NOTE overleaf)

Note: The boxes will expand as you fill the form.

Hamo Fropodal Changeners Scamount Country Coun	Name Proposed	Changcheng Seamount	Ocean or Sea:	Scotia Sea	
--	---------------	---------------------	---------------	------------	--

Geometry that best defines the feature (Yes/No):						
Point	Line	Polygon	Multiple	Multiple	Multiple	Combination
			points	lines*	polygons*	of geometries*
		Yes				

^{*} Geometry should be clearly distinguished when providing the coordinates below.

	Lat. (e.g. 63°32.6'N)	Long. (e.g. 046°21.3'W)
	58° 51.5' S (Summit)	63° 43.3' W (Summit)
	58° 48.1' S (Bottom)	63° 42.6' W (Bottom)
	58° 48.2' S	63° 44.5' W
	58° 49.1' S	63° 46.8' W
	58° 50.5' S	63° 47.9' W
	58° 51.9' S	63° 47.3' W
	58° 53.1' S	63° 46.6' W
	58° 54.2' S	63° 46.2' W
Coordinates:	58° 55.5' S	63° 45.6' W
	58° 56.1' S	63° 44.2' W
	58° 55.9' S	63° 42.2' W
	58° 55.1' S	63° 40.7' W
	58° 54.2' S	63° 40.2' W
	58° 53.3' S	63° 40.4' W
	58° 52.0' S	63° 39.3' W
	58° 51.1' S	63° 38.8' W
	58° 49.3' S	63° 39.9' W
	58° 48.1' S (Bottom)	63° 42.6' W (Bottom)

E4	Maximum Depth:	3700m	Steepness:	
Feature Descriptions	Minimum Depth:	2398m	Shape :	
Description:	Total Relief:	1302m	Dimension/Size:	13.7km×7.8km

Associated Features:	located in the Drake Passage	

	Shown Named on Map/Chart:	
Chart/Map References:	Shown Unnamed on Map/Chart:	GEBCO 5.16
	Within Area of Map/Chart:	

Reason for Choice of Name (if a	This seamount is located in the Drake Passage, and it is the
person, state how associated with	first seamount discovered by R/V Xiangyanghong 01 on the
the feature to be named):	way to the Chinese Antarctic Great Wall Station.
	Changcheng means "the Great Wall" in Chinese. So we name
	is after Changcheng.

Discovery Facts:	Discovery Date:	Jan. 2018
Discovery Facts:	Discoverer (Individual, Ship):	R/V Xiangyanghong 01

	Date of Survey:	Jan.2018
	Survey Ship:	R/V Xiangyanghong 01
	Sounding Equipment:	Multi-beam sounding system
Supporting Survey Data, including Track Controls:		(Seabeam3012)
	Type of Navigation:	VERIPOS LD7
	Estimated Horizontal Accuracy, in	<=0.08nm
	nautical miles (M):	
	Survey Track Spacing:	
	Supporting material can be submitted as	s Annex in analog or digital form.

	Name(s):	The First Institute of
		Oceanography, Ministry of
		Natural Resources, China
	Date:	Jul. 2019
Proposer(s):	E-mail:	zhengyp@fio.org.cn
	Organization and Address:	No. 6 Xianxialing Road,
		Qingdao
	Concurrer (name, e-mail,	Chinese Arctic and Antarctic
	organization and address):	Administration

	This proposal has been reviewed and approved by China	
Remarks:	Subcommittee on Undersea Feature Names (CCUFN).	
	No.64 Fuchengmennei Street, Xicheng District, Beijing, China,	
	100812	
	heyunxu@sina.com	

NOTE: This form should be forwarded, when completed:

a) If the undersea feature is located <u>inside the external limit</u> of the territorial sea:

- to your "National Authority for Approval of Undersea Feature Names" (see Publication B-6) or, if this does not exist or is not known, either to the IHO or to the IOC (see addresses below);

b) If at least 50 % of the undersea feature is located <u>outside the external limits</u> of the territorial sea:

- to the IHO or to the IOC, at the following addresses :

International Hydrographic Organization (IHO)

4b, Quai Antoine 1er

B.P. 445

MC 98011 MONACO CEDEX

Principality of MONACO

Fax: +377 93 10 81 40 E-mail: info@iho.int Web: www.iho.int Intergovernmental Oceanographic Commission (IOC)

UNESCO

Place de Fontenoy 75700 PARIS

France

Fax: +33 1 45 68 58 12 E-mail: info@unesco.org Web: http://ioc-unesco.org/

ANNEX 75° W 70° W 50° W 30° W 25° W 20° W 65° W 60° W 55° W 45° W 40° W 35° W -50° S 50° S-55° S -55° S Great Wall Seamount 60° S 60° S 65° S --65° S Antarctic Peninsula

Fig.1. Index map showing the location of Changcheng Seamount

45° W

40° W

35° W

30° W

25° W

20° W

50° W

75° W

70° W

65° W

60° W

55° W

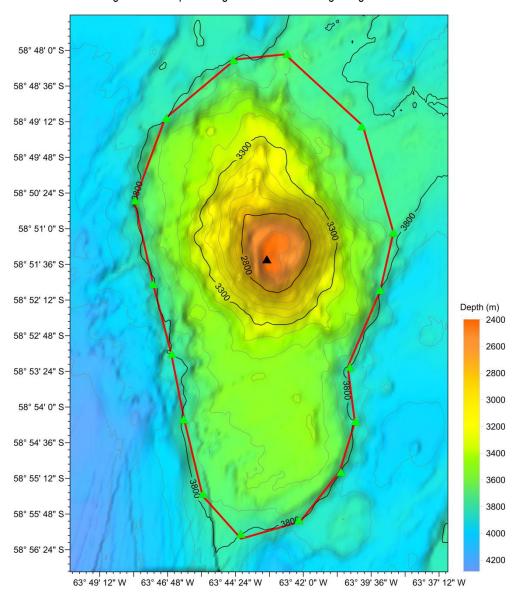


Fig.2. Bathymetric map of Changcheng Seamount. Contours are in 100m

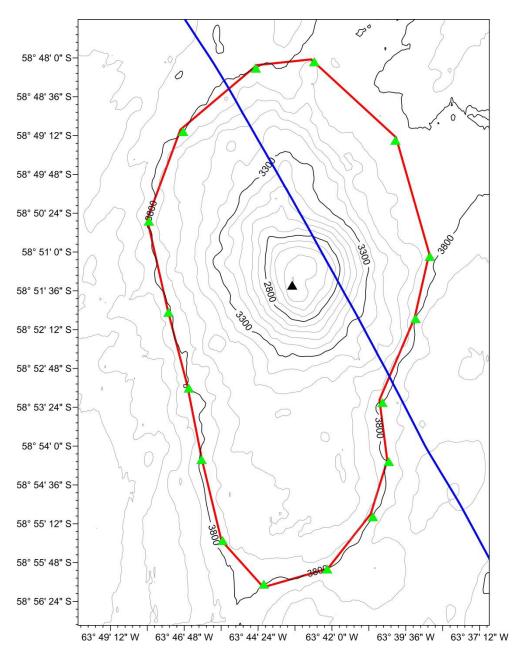


Fig.3. Bathymetric map of Changcheng Seamount showing track lines. Contours are in 100m

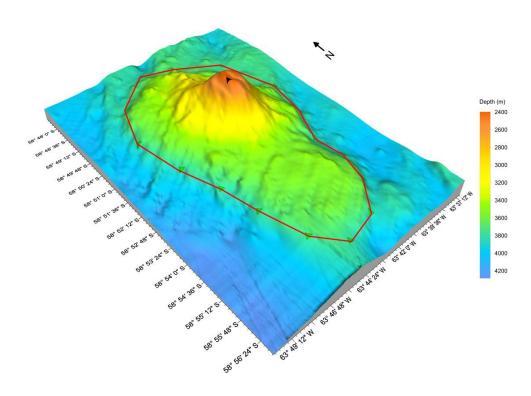


Fig.4. 3-D bathymetric map of Changcheng Seamount

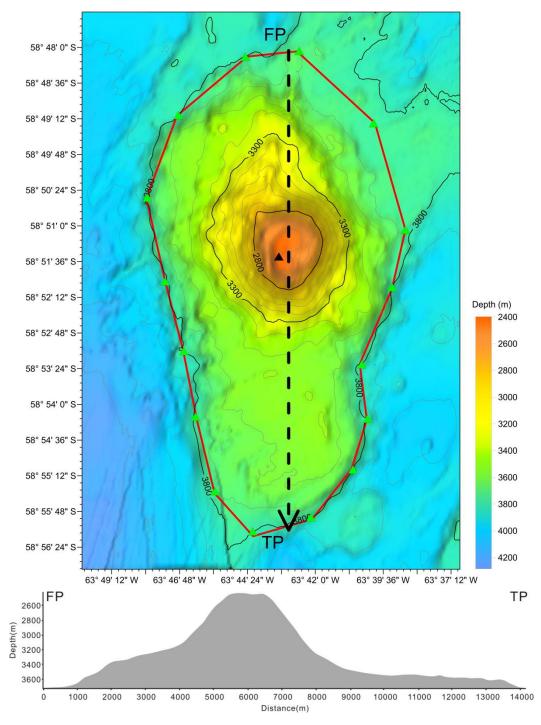


Fig.5. Profiles bathymetric map of Changcheng Seamount