INTERNATIONAL HYDROGRAPHIC ORGANIZATION

INTERGOVERNMENTAL OCEANOGRAPHIC COMMISSION (of UNESCO)

UNDERSEA FEATURE NAME PROPOSAL (See IHO-IOC Publication B-6 and NOTE overleaf)

Note: The boxes will expand as you fill the form.

,			
Name Proposed:	Usui Seamount	Ocean or Sea:	N/A

Geometry that best defines the feature (Yes/No):						
Point	Line	Polygon	Multiple points	Multiple lines*	Multiple polygons*	Combination of geometries*
		Yes				

* Geometry should be clearly distinguished when providing the coordinates below.

	Lat. (e.g. 63°32.6′N)	Long. (e.g. 046°21.3'W)
	23°12.15'N	141°23.42'E
	23°13.77'N	141°23.09'E
	23°15.03'N	141°23.95'E
	23°14.97'N	141°26.02'E
	23°14.72'N	141°27.68'E
Coordinates:	23°13.44'N	141°28.42'E
Coordinates:	23°12.17'N	141°28.53'E
	23°11.02'N	141°28.29'E
	23°09.89'N	141°27.51'E
	23°10.09'N	141°25.36'E
	23°10.90'N	141°24.10'E
	23°12.15'N	141°23.42'E

	Maximum Depth:	1,560 m	Steepness :	N/A
Des entretiens	Minimum Depth :	434 m	Shape :	Near conical
Description.	Total Relief :	1,126 m	Dimension/Size :	$11 \text{ km} \times 10 \text{ km}$

Associated Features:	West Mariana Ridge, Takasu Seamount

Chart/Man Deferences:	Shown Named on Map/Chart	Japanese chart #6723 (to be published in July 26, 2019)
Chart/Map References:	Shown Unnamed on Map/Chart:	
	Within Area of Map/Chart:	

Reason for Choice of Name (if a person, state how associated with the feature to be named):	Named from the season called "Usui" which falls on the end of winter in Japan. This undersea feature name was accredited by JCUFN in 1994.
	 This feature is located on the rear-arc of the West Mariana Ridge, a remnant island arc of the active Mariana Arc. Ishizuka et al. (2010) made an extensive sampling of this area, calling the knolls in this area "West Mariana Ridge Knolls". Ishizuka O., et al., 2010, Migrating shoshonitic magmatism tracks Izu-Bonin-Mariana intra-oceanic arc rift propagation, <i>Earth and Planetary Science Letters</i>, 294, 111-122.
	Note that the undersea feature names in the Japanese chart #6723 largely consists of two major categories. One is relevant to season names

or seasonal/annual event in Japan, and the other is to discovering ship (all
are fishery boats except one). The names belonging to the former
 category were mostly accredited by JCUFN in 1994.

Discovery Feets	Discovery Date:	Aug. 1993
	Discoverer (Individual, Ship):	Japanese survey vessel "Takuyo"

	Date of Survey:	Aug Sep. 1993
	Survey Ship:	Japanese survey vessel "Takuyo"
	Sounding Equipement:	Multibeam echo sounder
Supporting Support Data including		Seabeam
Supporting Survey Data, including Track Controls:	Type of Navigation:	GPS with Selective Availability
	Estimated Horizontal Accuracy, in	0.054 nm (100 m)
	nautical miles (M):	
	Survey Track Spacing:	0.6 nm
	Supporting material can be submitted as	Annex in analog or digital form.

	Name(s):	JCUFN
	Date:	June 4 2019
	E-mail:	ico@jodc.go.jp
	Organization and Address:	Hydrographic and Oceanographic
Proposer(s):		Department, Japan Coast Guard
		Kasumigaseki 3-1-1, Chiyoda-ku,
		Tokyo 100-8932, Japan
	Concurrer (name, e-mail, organization	
	and address):	

	The position of the summit is located in (23°11.89'N, 141°25.86'E).
Remarks:	
- L	ii

NOTE: This form should be forwarded, when completed:

a) If the undersea feature is located inside the external limit of the territorial sea: to your "National Authority for Approval of Undersea Feature Names" (see Publication B-6) or, if this does not exist or is not known, either to the IHO or to the IOC (see addresses below);

b) If at least 50 % of the undersea feature is located <u>outside the external limits</u> of the territorial sea:

- to the IHO or to the IOC, at the following addresses :

International Hydrographic Organization (IHO)	Intergovernmental Oceanographic Commission (IOC)
4b, Quai Antoine 1er	UNESCO
B.P. 445	Place de Fontenoy
MC 98011 MONACO CEDEX	75700 PARIS
Principality of MONACO	France
Fax: +377 93 10 81 40	Fax: +33 1 45 68 58 12
E-mail: info@iho.int	E-mail: info@unesco.org
Web: <u>www.iho.int</u>	Web: http://ioc-unesco.org/

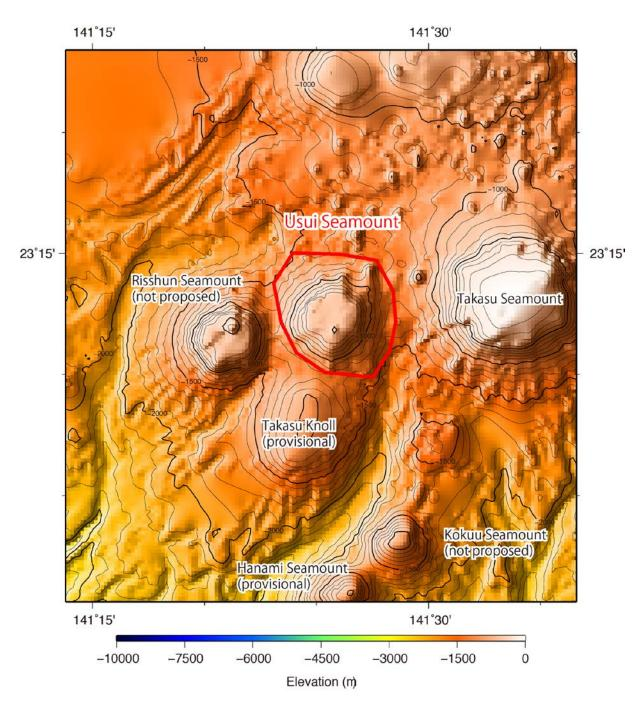


Fig. 1. Bathymetric map of the Usui Seamount. Contours are in 100 m.

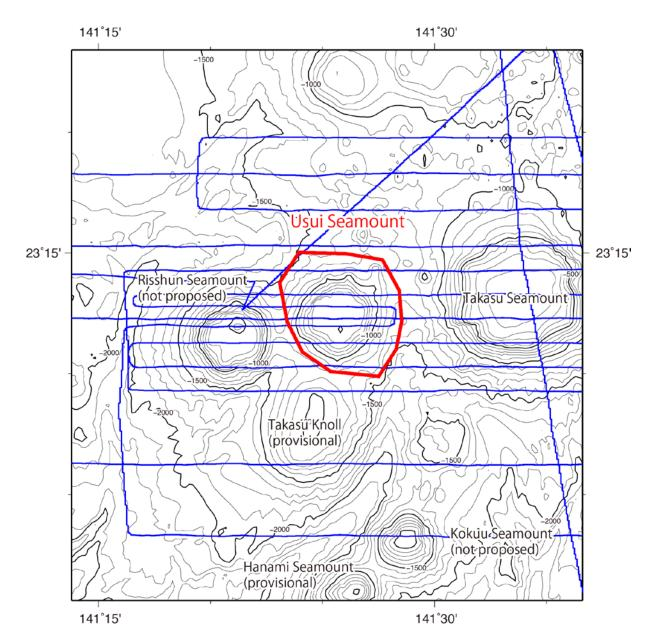


Fig. 2. Bathymetric map of the Usui Seamount, shown with track lines. Contours are in 100 m.

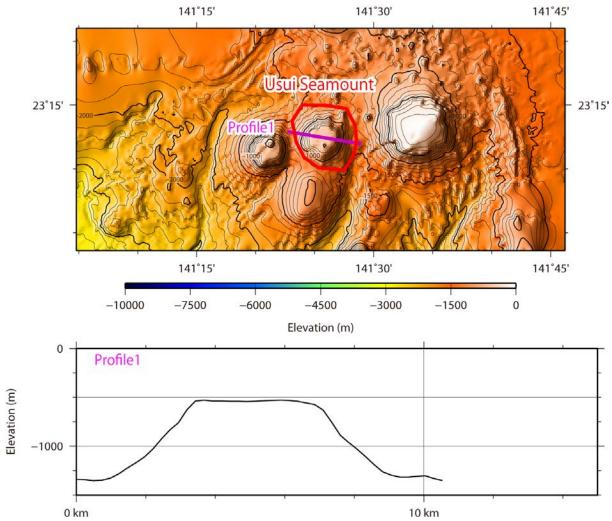


Fig. 3. Bathymetric profile across the Usui Seamount.

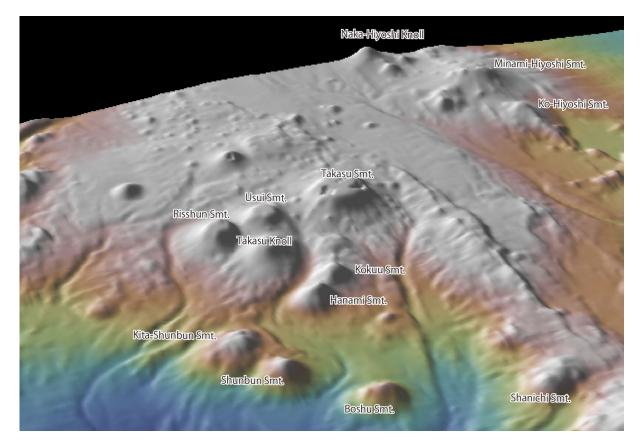


Fig. 4. 3D image of the Usui Seamount and its vicinity.