## INTERNATIONAL HYDROGRAPHIC ORGANIZATION

## INTERGOVERNMENTAL OCEANOGRAPHIC COMMISSION (of UNESCO)

## UNDERSEA FEATURE NAME PROPOSAL

(See IHO-IOC Publication B-6 and NOTE overleaf)

Note: The boxes will expand as you fill the form.

Name Proposed:	Anubing Hill	Ocean or Sea:	Philippine Sea

Geometry that best defines the feature (Yes/No) :						
Point	Line	Polygon	Multiple points	Multiple lines*	Multiple polygons*	Combination of geometries*
Yes		Yes				

\* Geometry should be clearly distinguished when providing the coordinates below.

	Lat. (e.g. 63°32.6'N)	Long. (e.g. 046°21.3'W)
	16° 20.8'N (summit)	124° 17.6"E (summit)
	16° 23.9'N (bottom)	124° 15'E (bottom)
	16° 23.1'N	124° 15.4'E
	16° 22.6'N	124° 17.4'E
	16° 22.1'N	124° 19.9'E
	16° 21.4'N	124° 20.2'E
	16° 20.2'N	124° 19.8'E
	16° 19'N	124° 19.3'E
	16° 18.8'N	124° 17.5'E
Coordinates:	16° 18.9'N	124° 15.7'E
	16° 19.8'N	124° 14.6'E
	16° 20.8'N	124° 14'E
	16° 20.7'N	124° 13'E
	16° 20.8'N	124° 12.8'E
	16° 21.2'N	124° 13.1'E
	16° 22.2'N	124° 13.9'E
	16° 23.6'N	124° 14.4'E
	16° 23.9'N	124° 14.8'E
	16° 23.9'N (bottom)	124° 15'E (bottom)

	Maximum Depth:	2400.427 m	Steepness:	6.50°
Feature	Minimum Depth:	1846.925 mm	Shape:	Fish shape
Description:	Total Relief:	553.502 m	Dimension/Size:	13,204 m x
				9,433 m

Associated Features: Philippines Rise (Benham Rise)

	Shown Named on Map/Chart:	
Chart/Map References:	Shown Unnamed on Map/Chart:	Chart 4726A
	Within Area of Map/Chart:	Chart 4726A

Reason for Choice of Name (if a person, state how associated with the feature to be named):	<i>Anubing</i> is a widespread tree in the Philippines which is popularly used in making furniture, boats, and cabinets.	
Discovery Facts:	Discovery Date:	September 13 2004
Discovery Facts.	Discoverer (Individual, Ship):	NAMRIA

	Date of Survey:	May 8 2004 September 13 2004
	Survey Ship:	BRP HYDROGRAPHER PRESBITERO
Supporting Survey Data, including	Sounding Equipement:	Seabeam 2112
Track Controls:	Type of Navigation:	GPS with IMU
	Estimated Horizontal Accuracy, in nautical miles (nm):	0.027 nm (50m)
	Survey Track Spacing:	4500m
	Supporting material can be submitted as Annex in analog or digital form.	

	Name(s):	Usec. PETER N. TIANGCO, PhD
	Date :	May 2019
	E-mail :	pntiangco@namria.gov.ph
	Organization and Address:	National Mapping and Resource Information Authority (NAMRIA)
		Lawton Avenue, Fort Andres Bonifacio, Taguig City, Philippines 1634
Proposer(s):	Concurrer (name, e-mail, organization and address):	Department of Foreign Affairs (DFA), Roxas Boulevard, Pasay City, Philippines 1300 <u>moao.div2@dfa.gov.ph</u>
		Department of National Defense (DND), Camp Emilio Aguinaldo, Quezon City, Philippines 1110

Remarks:	The proposal was prepared by the Technical Working Group on Undersea Feature Names of the Hydrography Branch of NAMRIA, in cooperation with the
	National Institute of Geological Sciences – University of the Philippines and Mines
	and Geosciences Bureau.

**NOTE**: This form should be forwarded, when completed:

- a) If the undersea feature is located <u>inside the external limit</u> of the territorial sea:
  to your "National Authority for Approval of Undersea Feature Names" (see Publication B-6) or, if this does not exist or is not known, either to the IHO or to the IOC (see addresses below);
- b) If at least 50 % of the undersea feature is located <u>outside the external limits</u> of the territorial sea:

- to the IHO or to the IOC, at the following addresses :

International Hydrographic Organization (IHO)	Intergovernmental Oceanographic Commission (IOC)
4b, Quai Antoine 1er	UNESCO
B.P. 445	Place de Fontenoy
MC 98011 MONACO CEDEX	75700 PARIS
Principality of MONACO	France
Fax: +377 93 10 81 40	Fax: +33 1 45 68 58 12
E-mail: info@iho.int	E-mail: info@unesco.org
Web: <u>www.iho.int</u>	Web: <u>http://ioc-unesco.org/</u>

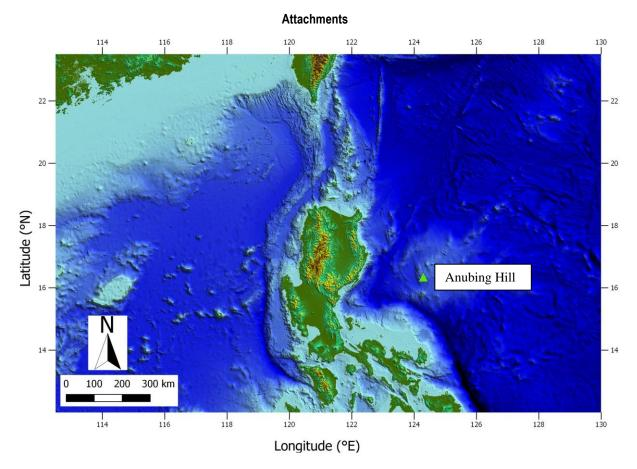


Figure 1. Index map showing the location of Anubing Hill.

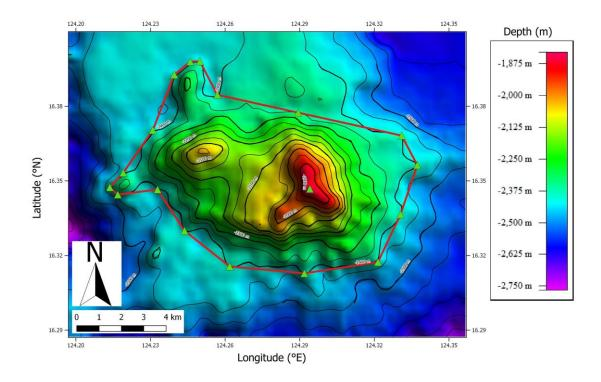


Figure 2. Bathymetric map of the Anubing Hill. Contour interval is 50 meters.

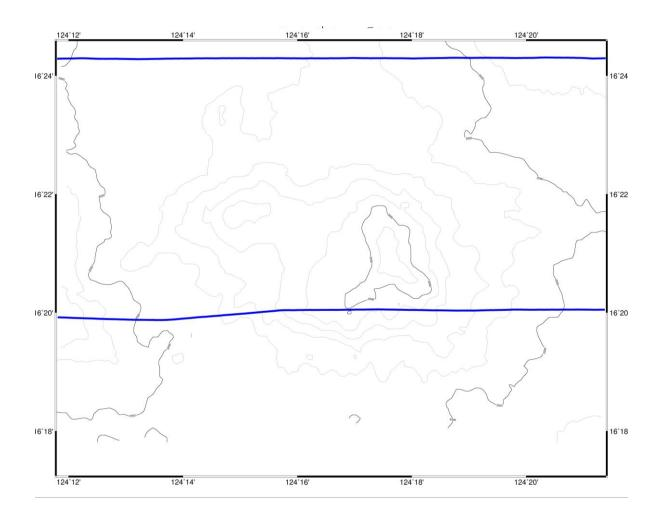


Figure 3. Bathymetric map of Anubing Hill showing track lines.

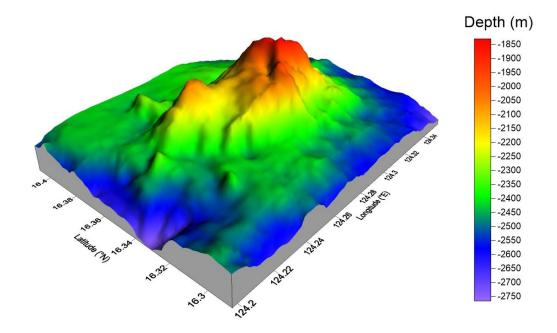


Figure 4. 3D bathymetric map of the Anubing Hill. View looking northeast.

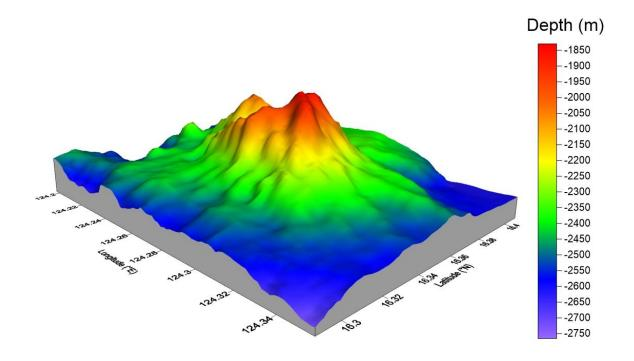


Figure 5. 3D bathymetric map of the Anubing Hill. View looking northwest.

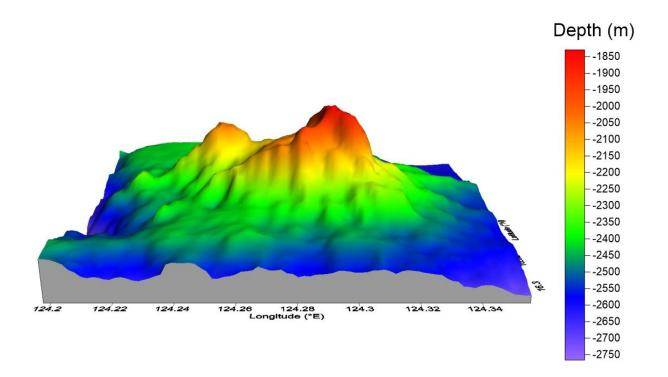


Figure 6. 3D bathymetric map of the Anubing Hill, view looking north.

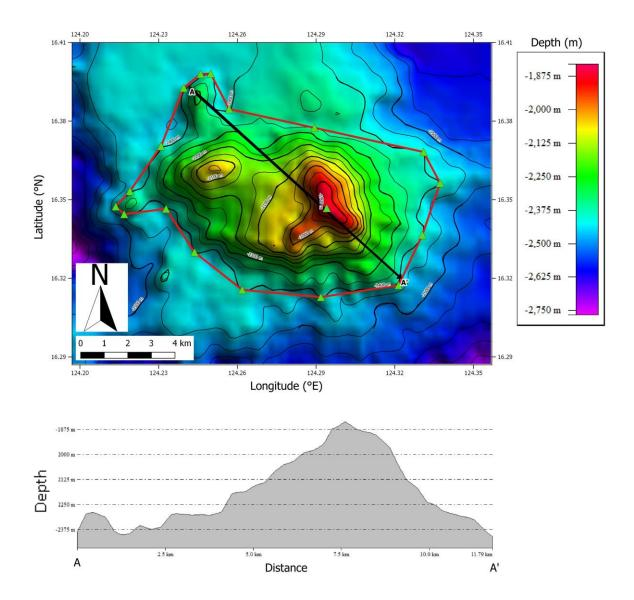


Figure 7. Profile of the Anubing Hill from northwest to southeast (A-A').