



National Report of Finland

Executive Summary

This Report highlights the main activities and achievements of the Finnish Hydrographic Office since BSHC 22nd Conference in September 2017.

- The amount of Hydrographic surveys has been reduced due to the lack of personnel. However, LiDAR has been piloted successfully in very shallow water.
- The number of published nautical charts has been reduced, due to the ongoing development projects
- Project for developing Bathymetric Data management System (MERTA) final delivery accepted.
- Project for renewal of the Nautical Chart Production System (AHTI) is in the implementation phase.

1. Finnish Hydrographic Office

There have been no major changes in the Hydrographic Office after the last meeting. Staff is now about 50 including 6 consultants. Annual budget for hydrographic activities is about 10 million euros.

The Ministry of Transport and Communications is planning a major reorganization for the year 2019. According the plan, two administrations will be established to where existing functions and tasks from the Finnish Transport Agency, the Finnish Transport Safety Agency and the Finnish Communications Regulatory Authority will be reorganized. In addition, a new state owned Traffic Management Ltd. including i.e. VTS will be established.

The FHO has been working according to the Quality Management System based on the new ISO 9001 (2015) standard. External Audit by DNV GL was performed successfully on 1.-4. June 2018.

2. Hydrographic surveys

During 2017 surveys were completed on inland lake area in Lake Saimaa Savonlinna - Varkaus (SAVA2016) up to IHO S-44 ed5 standard and FSIS-44. A pilot project with LiDAR and MBES was conducted in the Archipelago Sea area with field work during 2017 and data deliveries completed during Q2/2018. One of the main efforts during 2017 had been in developing bathymetric data management system (Merta). In the <u>Table 1</u> there are statistics of 2017 on survey task. In <u>Fig.1</u> there are shown survey projects 2017 and Fig.2 shows re-survey status in Finnish territorial sea and EEZ area at the end of 2017.

Task	Surveyed by	Multibeam [Km²]	Line sounding [Km ²]	
Lake Survey 2016 SAVA2016	IIC Technolo- gies Ltd	300	130	
Archipelago Sea areal surveys	Meritaito Oy	450	LiDAR 60	

<u>Table 1</u>: Survey statistics for 2017.

Page: 1 of 9









Fig. 1. Survey projects 2017

Fig. 2. Hydrographic re-survey coverage in 2017

The Finnish part of the HELCOM-BSHC Revised Harmonised Hydrographic Re-Survey Scheme has been enhanced and the database updated. The HELCOM survey plan has been the driving force to perform the hydrographic surveys in Finnish waters until these days. The focus of hydrographic surveys now moves towards the inadequately surveyed coastal nearshore areas. As a total Baltic Sea Re-survey scheme, the requirements of the HELCOM Moscow 2010 Ministerial Declaration are in progress in all Baltic Sea countries.

Co-operation with Swedish Maritime Administration in service-provider work supervision and LiDAR planning has been most helpful. LiDAR has been utilized to replace SBES surveys from shoreline to 6 m of waters, if receiving data.

Finland is participating in the EU INEA CEF Transport TEN-T grant FAMOS Odin (2016-2018), headed by Swedish Maritime Administration for support on renewing the bathymetric DB and chart production system. FAMOS Odin has provided fruitful cooperation platform for benchmarking various HO activities.

Hydrographic data processing and management

The renewal of the Bathymetric database is continuing. The Bathymetric Data Management System (MERTA) will be a system for validating, handling, storing hydrographic survey data and creating surface models and other deliverable data products out of it. Merta final delivery was accepted at the end of February 2018. The aim is that Merta will be taken into use step by step during the summer-autumn 2018. Migration of the data started in June 2018.

External human resources have been rent from private companies in order to ease the workload on data processing and validation tasks.





Several data sets of bathymetric data have been provided for the Baltic Sea Depth Model within the limits of Finnish national legislation. Information will be updated continuously after new surveys.

3. Nautical Charts

Printed charts

Printed charts in 2017 have been produced as scheduled. New INT chart 1210/ FI954 (1:250 000) according original INT -scheme was published in April 2017. A new edition of nautical chart folio for yachtsmen, F (Merenkurkku, Kvarken) was published. A totally re-surveyd yachting chart from inland waters (482 Vuotjärvi Syväri) was published in April.

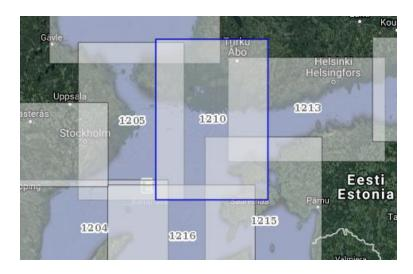


Fig.3. New INT chart 1210

Published printed charts	2012	2013	2014	2015	2016	2017
General charts	3	2	4	3	3	1
Approach charts	10	18	13	11	7	9
Harbour charts	6	10	8	2	4	9
Chart series	3	3	4	2	2	1
Other charts			-			1

 $\underline{\textit{Table 2}}$ Statistics of published New Editions of Finnish nautical charts in 2012 – 2017.

In <u>2018</u> a new nautical chart folio for yachtsmen, D (Turunmaan saaristo, Åbolands skärgård) and K (Keitele and Keitele Canal) have been published during the spring 2018.

Link to a new Finnish chart catalogue 2018.







Fig.4. New edition of nautical charts series for leisure craft in spring 2018.



Fig.5. New edition of nautical chart series D and K for leisure craft spring 2018. New Chart catalogue.

Statistics for sold charts are shown below in <u>Table 3</u>. In addition to these there are many adopted charts sold by UKHO. There was a big drop in the sales of paper charts during the year 2016.

Chart product (printed)	2012	2013	2014	2015	2016	2017
International traffic						
General charts	1620	1977	1984	1874	1241	1361
Coastal charts						
Approach charts	5379	4943	5434	3939	2800	2513
Harbour charts	1267	1313	2162	718	991	1127
Chart series (inland areas)	1998	1490	1538	1412	1525	1075
Domestic traffic						
General & approach charts	1000	748	645	747	341	513
Chart series (sea areas)	11116	11489	12600	16574	7419	7236
Chart series (inland areas)	1503	1913	2496	1750	698	1588
Other charts	0	0	0	74	28	15
Total sold copies	24006	24078	26 859	27088	15043	14555

23rd BSHC Conference 27-29 August 2018 Aalborg, Denmark

Agenda Item B.3.3 **National Report** Finland

Sales reduction has contributed etc.:

- limited number of new editions of most selling charts
- increased use of ENC on SOLAS vessels
- increased use of chart plotters on leisure crafts
- economic downturn

ENC production and distribution

ENC production and distribution have been realized mainly according to the plans. In 2017, 5 new cells and 50 new editions have been released. The number of sold ENCs increased 6 %, number of customers 16% and amount of ships using ENCs increased 14 % in 2017. The number of ENC Statistics are shown in *Table 4* and *Table 5*.

Table 4. Statistics of produced Finnish ENCs

Releasd ENCs	2012	2013	2014	2015	2016	2017
New ENCs	8	4	3	25	17	5
New editions	44	33	43	48	38	50
Number of Finnish ENCs						208

Table 5: Statistics for the use of Finnish ENCs

Use of ENC	2012	2013	2014	2015	2016	2017
ENCs sold annually (excluded trial and demo usage)	50832	61022	69982	77533	89927	95193
No of ships(annually)	1769	1908	2270	2713	3212	3659
No of customers (annually)	595	669	793	898	1054	1232

S-57 ENC service for derived product producer's and for governmental users i.e. the Finnish Navy and the Finnish Coast Guard was taken into operational use in 2016.

Quality control of ENCs has been further improved in the chart production process. Some software tools for hydrographic data quality control and operation quidance have been enhanced.

Chart data processing and management

Implementation of new ENC and paper chart production system is continuing with Teledyne Caris.. System design milestones and first system implementation milestone was passed in 2017. The aim for production to start with AHTI is in November 2018.

23rd BSHC Conference 27-29 August 2018 Aalborg, Denmark

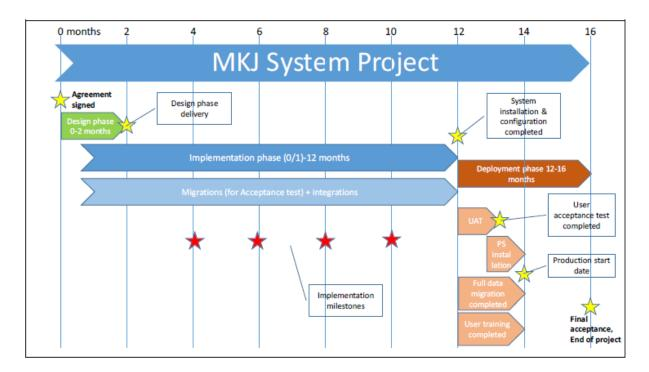


Fig.6. Implementation plan of AHTI-project

Nautical chart production system implementation, data migration, system integrations and deployment (2018):

- ✓ Pilot system testing 5/18
- ✓ Implementation milestones (4) delivered 6/2018
- ✓ System installations and configurations completed and accepted 8/18
- ✓ User acceptance testing of complete system 9/18
- ✓ User training 10/18
- ✓ Data migration and system integrations completed and production start 11/18
- ✓ Deployment phase completed and final acceptance of delivery 02/19

Other projects

Study to determine specifications and a portfolio for Bathymetric Surface products (based on IHO/S-102), was continued as a part of Smart Marine Fairway Project under FTA's DIGI 2016 - 2018 Program.

External human resources have been rent from private companies in order to ease workload on depth data processing to the chart database and quality assurance of printed charts and ENC.

4. Nautical publications

NtMs has been published according to the plans. Notices to Mariners are distributed from website as download service (PDF), free of charge. In the beginning of 2017 the additional NtM Online web-service was opened, with capability of viewing the Notices filtered by time of publication, area or charts affected.

The Lists of Lights are published for coastal areas and inland waterways. The Lake Saimaa area is now included as a part of the publication for inland waterways. Lists of Lights are available as downloadable PDFs and in addition, information of lights can be search based on ID, area of interest or related chart product.





Statistics of nautical publications are shown in *Table 6*.

Table 6: Statistics for nautical publications

Publication /service	2012	2013	2014	2015	2016	2017
Notices to Mariners, vol of publications	32	33	34	34	35	35
Number of NtM notices	398	422	397	391	366	388
Number of ER updates	449	431	534	605	504	668

5. MSDI

National Geodata Portal

The non-navigational use of hydrographic data has increased exceedingly. View service is in use via the interface of National Geodata Portal The FHO is actively supporting hydrographic data to the National Geodata Portal. The metadata of FHO is also available at the National Geodata Portal. Inspire specific national spatial data sets have also been created.

FTA Open data view and download services

File download service for viewing and downloading datasets

- Web Map Service
- Web Feature Service
- Tiled map service (WMTS) for viewing FTA's nautical chart data in raster format

The data available from these services is not suitable for navigation and does not meet the requirements for an official nautical chart.

Links:

Finnish Transport Agency:

https://julkinen.liikennevirasto.fi/oskari/?lang=en

National Geodata Portal Paikkatietoikkuna: http://www.paikkatietoikkuna.fi/?lang=en

6. MSI

Finnish Transport Agency is responsible for safety radio communications in Finnish territorial waters and for distress radio communications in the deep channels of the Saimaa waterways system..

In total 239 navigational warnings were published during 2017.

Table 7: Statistics for navigational warnings

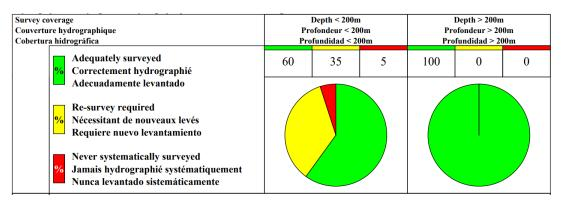
Publication / Service	2012	2013	2014	2015	2016	2017
Navigational Warnings	412	276	234	236	237	239

BSHC23_National Report of Finland Page: 7 of 9 03 August 2018

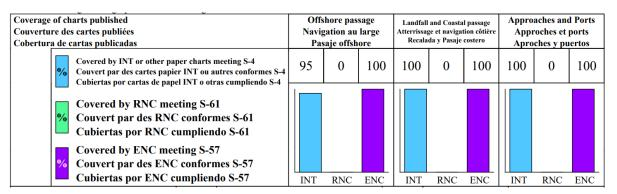
23rd BSHC Conference 27-29 August 2018 Aalborg, Denmark Agenda Item B.3.3 National Report Finland

7. C-55

Status of hydrographic Surveys



Status of Nautical Charting

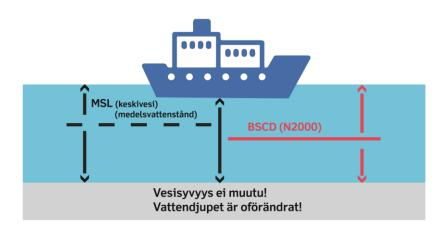


8. Capacity building

Nothing to report.

9. Oceanographic activities

The implementation project for "New vertical chart reference N2000" (Baltic Sea Chart datum 2000) has started with data conversation, planning and customer information. Detailed project plan will be write down in summer 2018.





23rd BSHC Conference 27-29 August 2018 Aalborg, Denmark

Agenda Item B.3.3 **National Report** Finland

Fig.7. New vertical system N2000 (Baltic Sea Chart Datum 2000)

10. Other activities

FHO has bilateral Arrangements with Estonia, Sweden, Norway, Germany and UKHO. The arrangement with Estonia is under review.

Finland is participating to the following IHO Committees and WGs: HSSC, IRCC/WEND-WG (representing BSHC), IRCC/MSDIWG, HSSC/ENCWG, HSSHC/S-100 WG, HSSC/DQWG, HSSC/NCWG (Chair), HSSC/NIPWG, HSSC/TMCWG, HSSC/S-101PT, HSSC/UKCMPT, BSHC, BSHC/CDWG, BSHC/BSICCWG (Chair), BSHC/BSDIWG, BSHC/BS-NSMSDIWG, BSHC-HELCOM/MWG (Chair), NHC, NHC/NCPEG, NSEG, and ARHC (Associate member), ARHC/OTWG, ARHC/ARMSDIWG

Finland is member of PRIMAR and current chair of the PRIMAR Advisory Committee. Finland is actively participating Primar WGs.

11. Conclusions

This report highlights the main activities of the Finnish Hydrographic Office since BSHC 22nd Conference in September 2017.

Page: 9 of 9