



NATIONAL REPORT FOR THE 13th MEETING OF THE EAST ATLANTIC HYDROGRAPHIC COMMISSION (EAtHC) (NOV 2012 – SEP 2014)

INSTITUTO HIDROGRÁFICO DE LA MARINA (IHM)

CÁDIZ, SPAIN


Captain JOSÉ RAMÓN FERNANDEZ DE MESA TEMBOURY







HYDROGRAPHIC SERVICE: IHM HTTP://WWW.ARMADA.MDE.ES/IHM











SURVEYS

18 HYDROGRAPHIC CAMPAIGNS IN THE AREA OF EAtHC to update Nautical Chart Scheme:

8 in the Gulf of Cádiz
10 in the North of the Iberian Peninsula









SHIPS

2 "MALASPINA" CLASS

2 "ANTARES" CLASS

2 TRANSPORTABLE HYDROGRAPHIC LAUNCHES













SHIPS

2 "MALASPINA" CLASS

1 "ANTARES" CLASS

2 TRANSPORTABLE HYDROGRAPHIC LAUNCHES

















SHIPS

1 Oceanic Research Vessel For EEZ campaigns











SHIPS

Cooperation agreements with Spanish State agencies to carry out hydrographic surveys in their ships











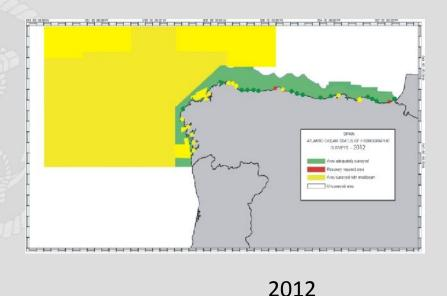


SURVEY STATUS NORTH

Green: Area adequately surveyed

Yellow: Area surveyed with multibeam

Red: Resurvey required area







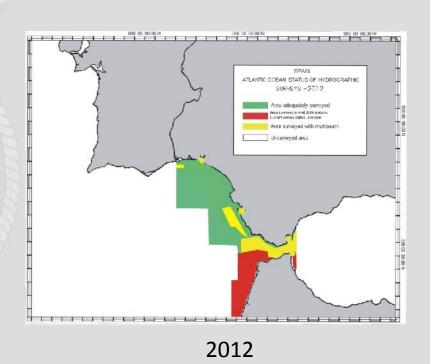


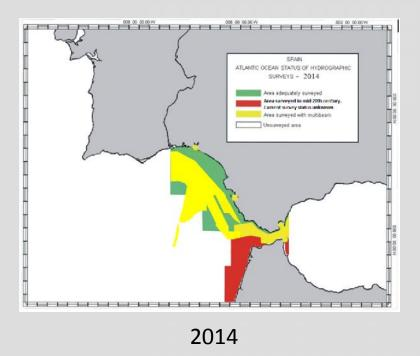
SURVEY STATUS SOUTH

Green: Area adequately surveyed

Yellow: Area surveyed with multibeam

Red: Areas surveyed by IHM in mid 20th century. Current survey status unknown







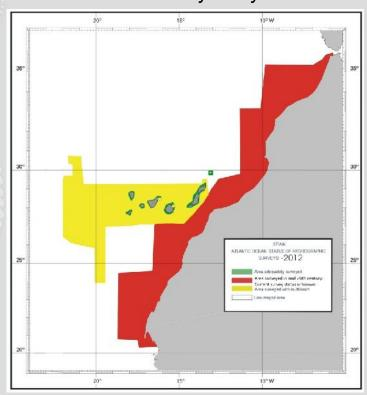


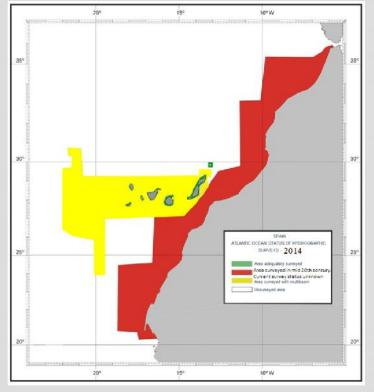
SURVEY STATUS NW AFRICA – CANARY ISLANDS

Green: Area adequately surveyed

Yellow: Area surveyed with multibeam

Red: Areas surveyed by IHM in mid 20th century. Current survey status unknown





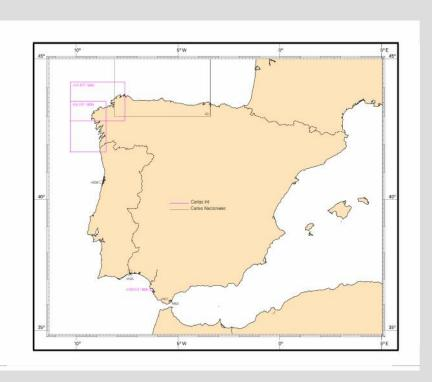
2012 2014

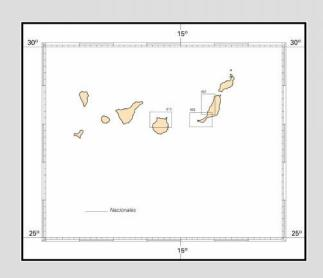






NEW CHARTS / UPDATES
PAPER CHARTS





- 3 NEW EDITIONS of INT CHARTS (in red)
- 4 NEW CHARTS and 4 NEW EDITIONS of NATIONAL CHARTS (in black)







NEW CHARTS / UPDATES ELECTRONIC NAVIGATIONAL CHARTS (ENCs)

Purpose 2	Purpose 3	Purpose 4	Purpose 5 Harbour	
General	Coastal	Approach		
4	11	38	51	

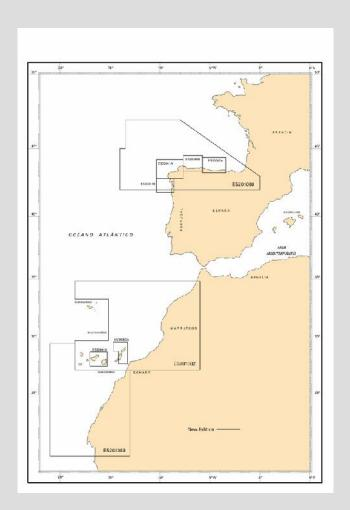
EAtHC ENC Production until July 5, 2014							
Purpose	Planned	Published	Pending	% Published	% Pending		
2	4	4	0	100%	0%		
3	11	11	0	100%	0%		
4	38	38	0	100%	0%		
5	94	51	43	54,26%	45,74%		
Total	147	104	43	70,75%	29,25%		







NEW CHARTS / UPDATES ELECTRONIC NAVIGATIONAL CHARTS (ENCs)



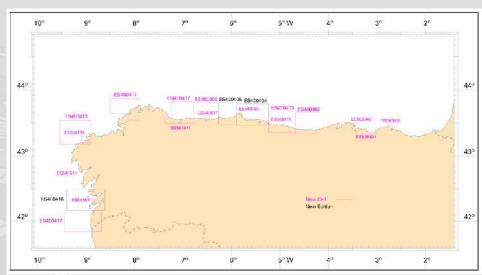
9 New ENC editions for purposes 2 and 3







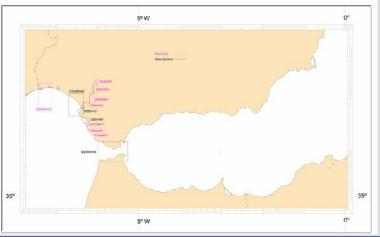
NEW CHARTS / UPDATES ELECTRONIC NAVIGATIONAL CHARTS (ENCs)

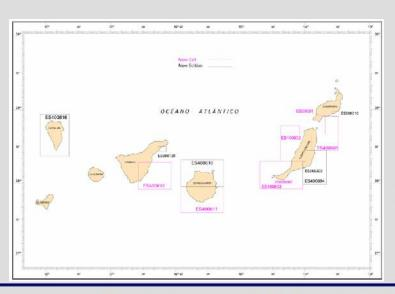


32 new ENC cells (in red)

13 new editions (in black)

for purposes 4 and 5





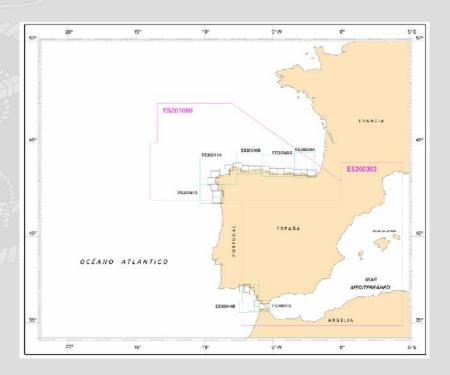


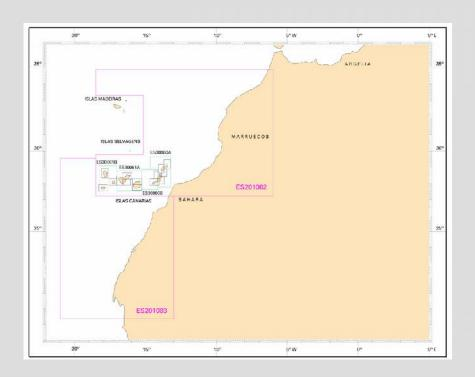




NEW CHARTS / UPDATES ELECTRONIC NAVIGATIONAL CHARTS (ENCs)

Current Spanish ENC coverage in the area











ENC Distribution







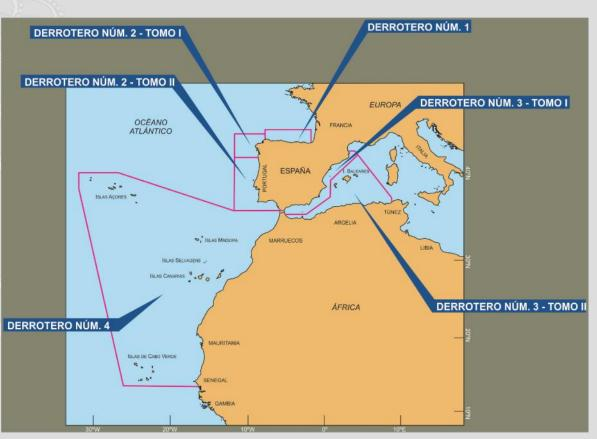





NEW PUBLICATIONS and UPDATES

No new publications

New editions: Please refer to the national report document to see the updates











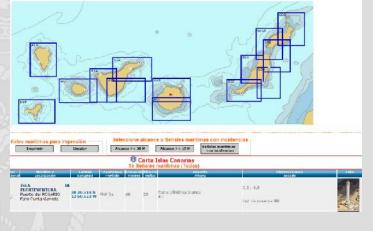


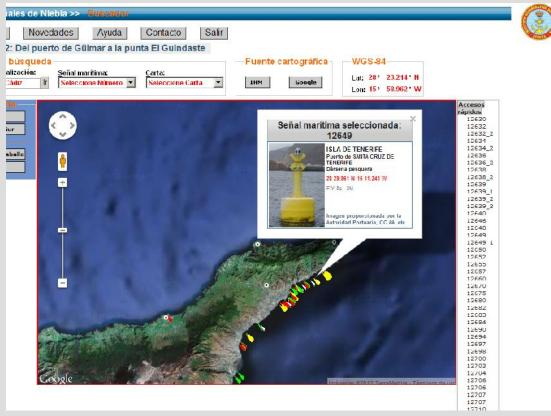
NEW PUBLICATIONS and UPDATES

Means of delivery

interactive internet tool for the List of Lights and fog signals:

http://www.armada.mde.es/ihm/Aplicaciones/LibroFaros/LF_jquery/index.html











OCEANOGRAPHIC ACTIVITIES

IHM cooperates with other institutions in Spain to create a national tidal database, which will be available online in the future.





Cooperation with the Portuguese IHPT for an Iberian Peninsula oceanographic network







OTHER ACTIVITIES

IHM takes part in several committees and working groups of the IHO:

Hydrographic Services and Standards Committee (HSSC)

Standardization of Nautical Publications Working Group (SNPWG)

Chart Standardization and Paper Chart Working Group (CSPCWG)

Tidal and Water Level Working Group (TWLWG)

Surface Current Working Group (SCWG)

Marine Spatial Data Infrastructure Working Group (MSDIWG)

World-Wide Navigational Warning Service Sub-Committee (WWNWS)

Hydrographic Dictionary Working Group (HDWG)

Finance Committee (FC)

Hydrographic Commission on Antarctica (HCA)

East Atlantic Hydrographic Commission (EAtHC)

Mediterranean and Black Sea Hydrographic Commission (MBSHC)







OTHER ACTIVITIES
Spatial Data Infraestructure (SDI)

IHM takes part in the national SDI programme http://www.idee.es along with other cartographic institutions





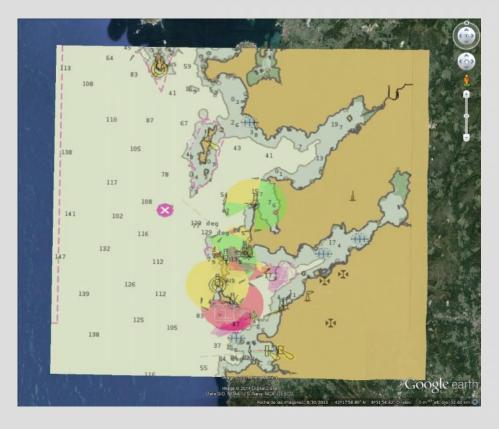




OTHER ACTIVITIES Spatial Data Infraestructure (SDI)

Marine SDI IHM geoportal (viewer + Web Map Service)



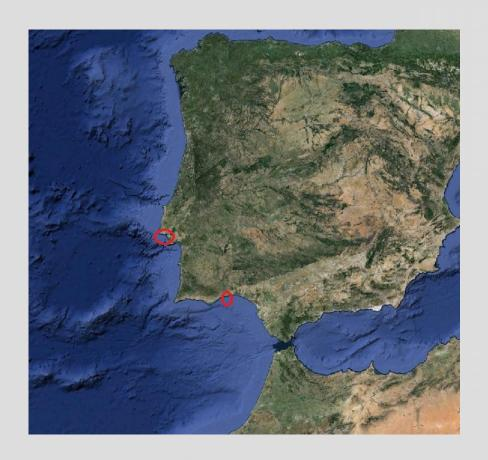






INTERNATIONAL COOPERATION

Joint survey campaigns with the Portuguese IHPT

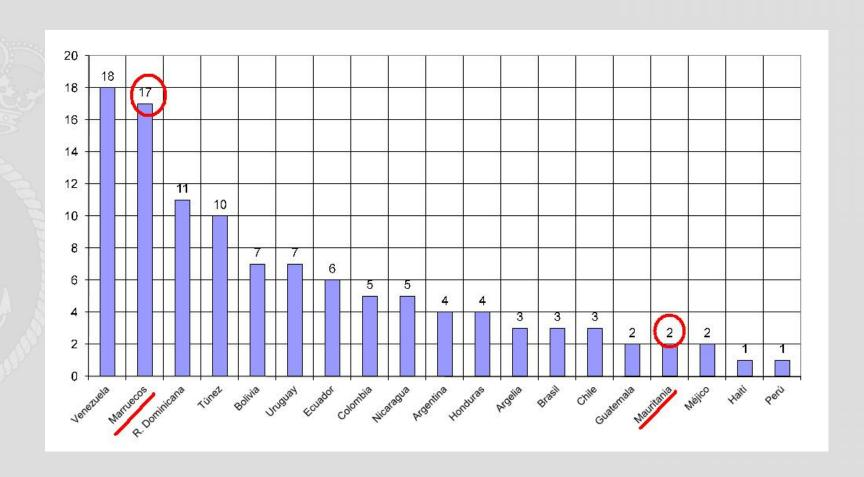








CAPACITY BUILDING TRAINING OFFERED







CAPACITY BUILDING TRAINING RECEIVED

- One officer from IHM has completed the Nippon Foundation / GEBCO training program in Ocean Bathymetry at the University of New Hampshire, USA
- One officer from IHM is currently being trained at the UKHO, in the IHO Nippon Foundation Cartography, Hydrography and Related Training Project.









