HYDROGRAPHIC COMMISSION

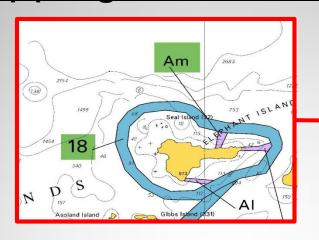
ON ANTARCTICA

HCA10-08B

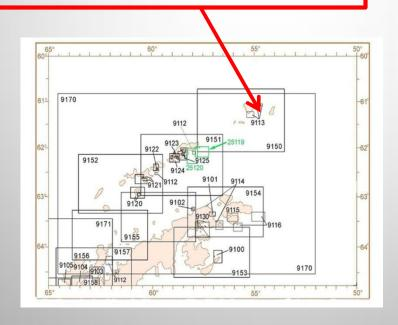


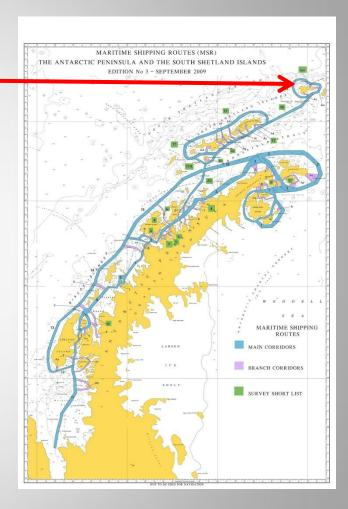
SURVEY PRIORITISATION WORKING GROUP HCA SHORT LIST

Maritime Shipping Route Numbers: 18 & Am



INT Chart Numbers: 9113 & 9150





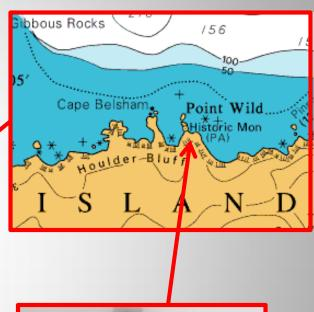
Point Wild, Elephant Is. Vessel traffic and History

Point Wild Tourist visits 2009-10 = 3757



Shackleton's





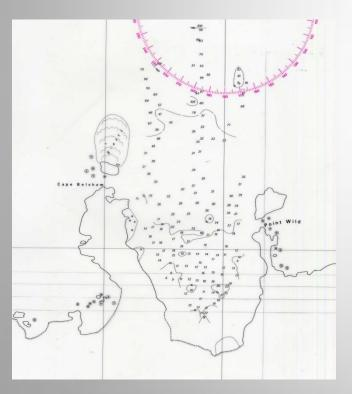


Historic Site & Monument No.53

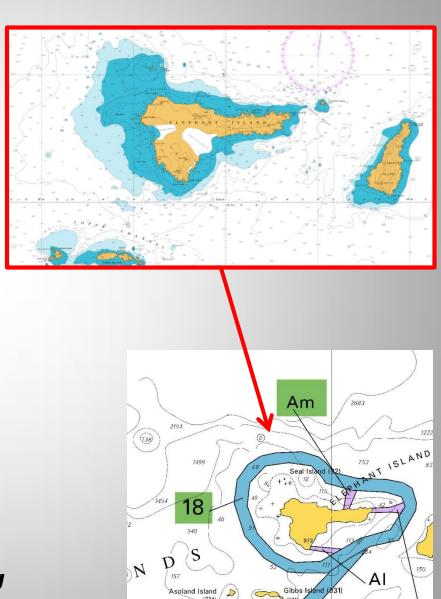
Outstanding survey requirements

MSR 18 = Single beam coverage, no Multibeam

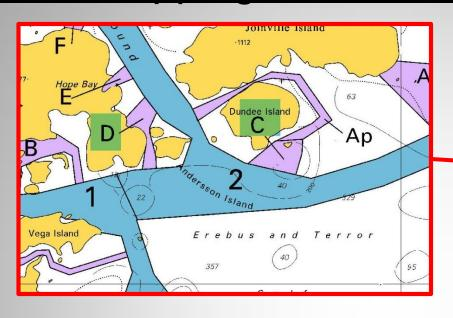
MSR Am = No survey coverage! INT 9113

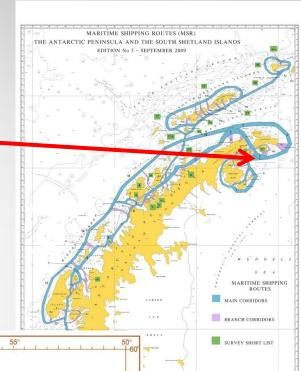


Cruise vessel soundings – Captain L Skog

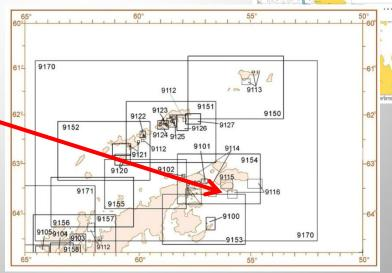


Maritime Shipping Route Numbers: C & D





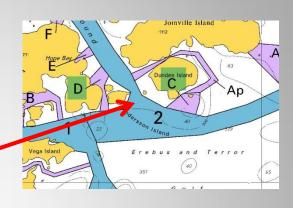
INT Chart Numbers: 9154, 9114 & 9116



Paulet Is. and Brown Bluff Vessel traffic and History

Paulet Is. Tourist visits 2009-10 = 2869 Brown Bluff Tourist visits 2009-10 = 5292











Brown Bluff

Paulet Is. HSM No.41. Site of hut where Nordenskjold overwintered following wreck of "Antarctic"

Antarctic Treaty Visitor SiteGuidelines.

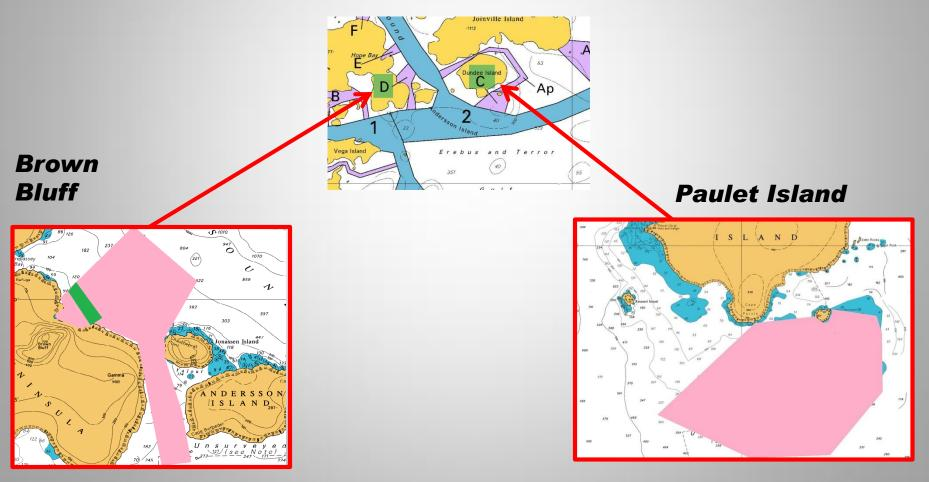




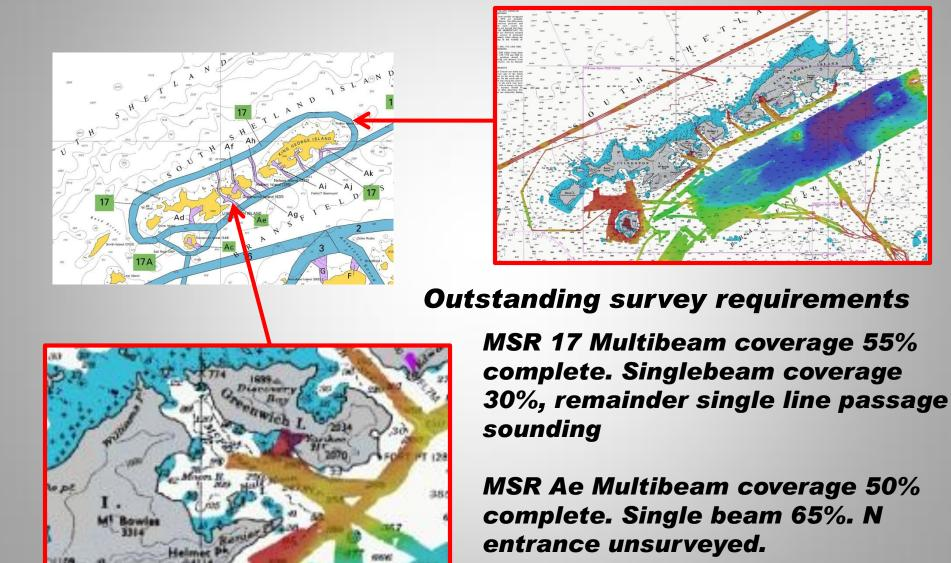
Outstanding survey requirements

MSR C = Medium scale single beam coverage & unsurveyed, no Multibeam. INT 9116

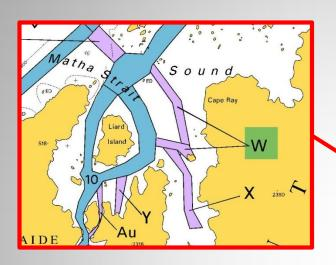
MSR D = Small Multibeam swathe up to 50m contour, medium scale singlebeam and unsurveyed (Fridtjof Sound) INT 9114



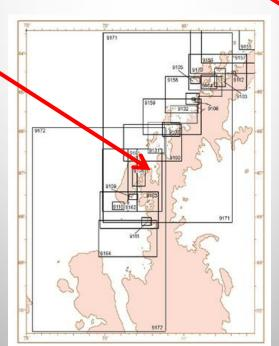
Maritime Shipping Route Numbers: 17 & Ae

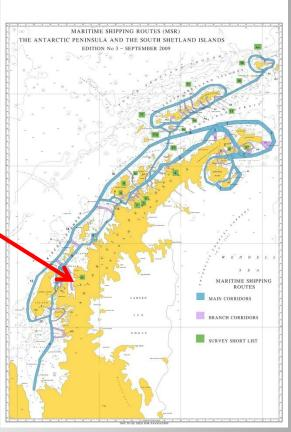


Maritime Shipping Route Number: W



INT Chart Number 9161

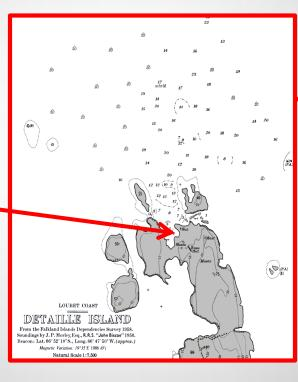


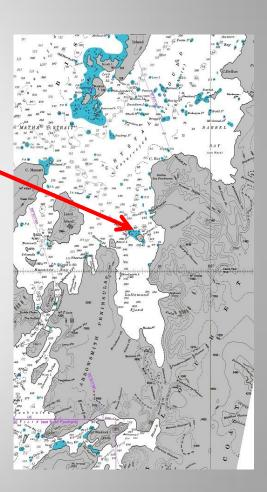


Detaille Island Vessel traffic and History

Tourist visits 2009-10 = 1751







HSM No 83. Site of former UK Scientific base "Base W"

Antarctic Treaty Visitor Site Guidelines.



Description

TOPOGRAPHY Detaille is a small island set in the Lallemand Fjord off the Loubet coast. The ground is predominantly

rocky with areas of gravel.

FAUNA There are no records of any breeding fauna on Detaille Island.

FLORA In the absence of any detailed floristic survey, only one species of lichen has been recorded at Detaille

THEO Base W' is d

Base W is designated as Historic Site and Monument No. 83. It is sited at the northern end of the island. It is noteworthy as a relatively unaltered British scientific base of the late 1950s, providing an evocative insight into the way the bases were occupied during this period. It was built in 1958 and closed in 1959 due to the difficulty of accessing the base; it was subsequently reccupied for as months in 1953/66. During its short history as an occupied base it contributed towards the geophysical programme of the International Geophysical Year (IGY). In addition to the base building, there are also dog kennels, an emergency store, fuel drum and cargo depots, an amenometer tower and wireless masked.

Visitor Impact

KNOWN IMPACTS None kno

POTENTIAL IMPACTS Fire. Minor fuel spills. Disturbance of historic artefacts.

Landing Requirements

SHIPS* Ships* carrying 500 or fewer passengers (however, note visitor restrictions below). One ship at a time

Maximum 2 ships per day (midnight to midnight), of which no more than 1 can carry over 200

passengers.

VISITORS No more than 50 visitors ashore at any time, exclusive of expedition guides and leaders. No more than

12 visitors are allowed inside the base at any one time **. Visitors must be closely supervised.

Base "W" was proposed as HSM No. 83 by the UK. Visits to the hut may only take place with prior

permission given by a Party. The Party undertaking management of the site should also be informed prior

to the visit.

Visitor Area

LANDING AREA The preferred landing site is in the small bay to the south of the hut.

CLOSED AREAS Visitors should not access any of the secondary huts or other structures

GUIDED WALKING AREAS Nor

FREE ROAMING AREAS Visitors may roam freely under close supervision.

Visitor Code of Conduct

BEHAVIOUR ASHORE No.

No overnight stays in the hut are allowed. The hut is available for educational visits and, except in

emergency circumstances, should not be used for any other purpose.

The hut windows are all covered with fixed shutters and so electric torches will be needed to see

anything of the interior.


Artefacts should not be handled or removed from the site. Do not sit on chairs or other furniture, or lay objects down on tables or work surfaces.

A ship is defined as a vessel which carries more than 12 passengers.
 "Visitors enter the base at their own risk and the UK authorities will not be itable for any personal injury or damage to properly that may be sustained.



CAUTIONARY NOTES

Boat drivers should be aware of submerged rocks on approaching the landing site.
The rocks at the landing site can be slippery when wet.



Outstanding survey requirements

MSR W = Totally unsurveyed with minimal single line passage sounding. Full survey required. Possible additional INT chart required?

