#### HYDROGRAPHIC COMMISSION

ON

HCA10-INF11

ANTARCTICA



#### IAATO 21<sup>st</sup> Annual Meeting Turin

# IAATO request for simple access to National charts of Antarctica

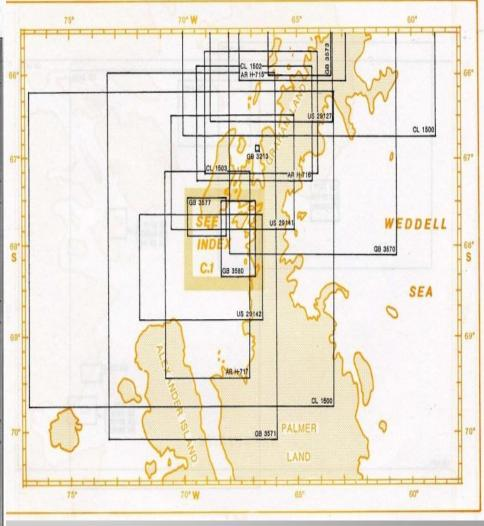
Possible interim options to be accessed from links within IHO website:

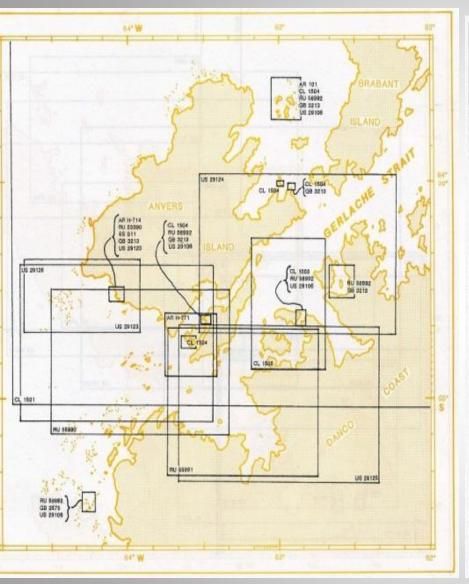
- Updated version of cancelled IHO publication S-59
- Extracts from the chart catalogue of producer Nations
- Link to producer Nation website

## Updated version of cancelled S-59 publication

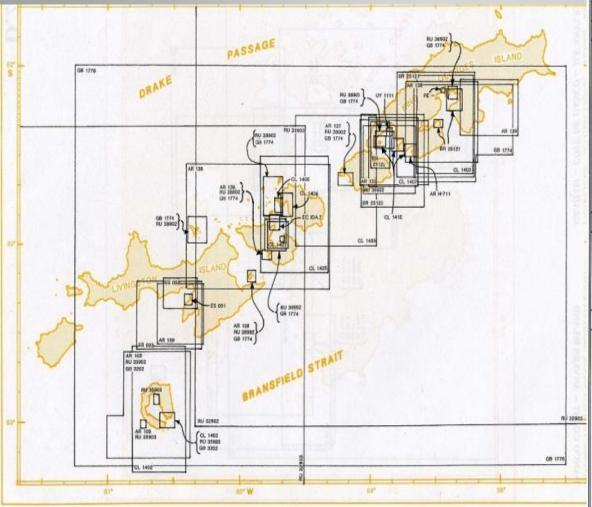
ANTARCTIC PENINSULA, GRAHAM LAND - PALMER LAND PENINSULE ANTARCTIQUE, TERRE DE GRAHAM - TERRE DE PALMER

National No.	Title/Titre	Scale/Echelle	N.Edition	INT No.
ARGENTINA/	ARGENTINE (AR)	aby M35	additions.	
H-715	Canal Grandidier y estrechos de Bismark			14244
H-716	y Pendleton 1:200 000 Estrecho Pendleton y Matha, bahia		1969	9159
	Lallemand	1:200 000	1981	9160, 9161 9162
H-717	Bahia Margarita 1:250 000		1969	9161, 9162, 9163, 9164
CHILE/CHILI	(CL)	Colonial Control	Agamental per	110
1500	Isla Trinidad a estrecho Matha	1:500 00	1963 (Corr.to 1972)	
1502	Canal Grandidier	1:200 000	1962 (Corr.to 1969)	9159
1503	Estrecho Pendleson a estrecho Math	a 1:200 000	1963	9160, 9161, 9162
1600	Estrecho Marha a isla Rothschild	1:500 000	1963	9172
UNITED KING	GDOM/ROYAUME-UNI (GB)		and followed	
3213	Detaille island		08/1973	
3570	Brabant island to Adelaide island		07/1991	9171
3571	Lavoisier island to Alexander island		09/1991	9172
3573		1:200.000	12/1987	9159
3577	Adelaide island, south western appr Plan: Adelaide anchorage		03/1995	9162, 9163
3580		I:100 000	09/1995	9161, 9163
USA (US)		11,111		
29127 29141	Matha strait to Argentine islands	1:200 000	07/1976	9159, 9160
27(4)	Square bay to Matha strait including Adelaide island	1:200 000	08/1988	9160, 9161 9162
29142	Alexander island to Square bay incl Marguerite bay		06/1983	9163, 9164



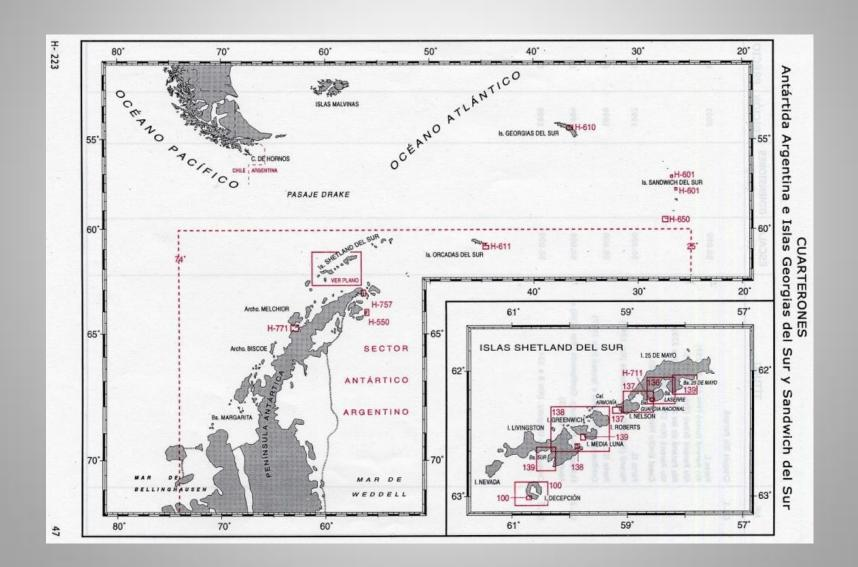


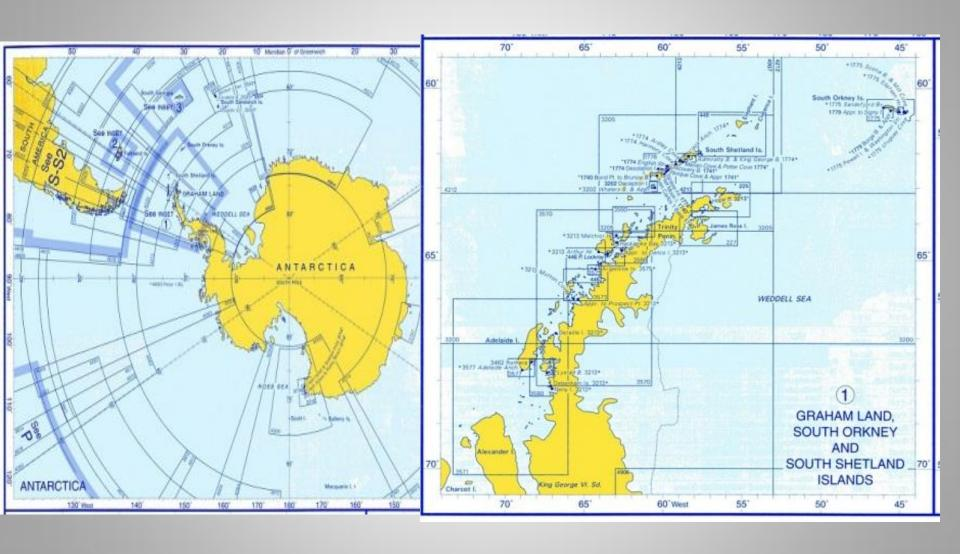
National No.	Title/Titre	Scale/Echelle	N.Edition	INT No.
ARGENTINA/	ARGENTINE (AR)	and the same of th		MAN SETTING
101 H-714 <sup>(1) (2)</sup> H-771	Archipiélago Melchior y alrededores . 1:20 000 Puerto Arturo		1957 1990 1964	9105, 9156
CHILE/CHILI	(CL)		Malabay adalah	
1501 (1) (2)	Estrecho de Gerlache		1963	13026
1504 (1)	Archipiélago Melchior		(Corr.to 1972) 1955	9101, 9158
1505	Bahía South			9103, 9104
RUSSIAN FEI	DERATION/FEDERATION DE RUS			603(0
55990	FOR THE RESIDENCE	1:50 000	1993	9104, 9105
55991 58992 <sup>(2)</sup>	Flandres bay and approaches Melchior islands Port Lockroy Waterboat point Argentine islands Prospect point	1:50 000 1:30 000 1:10 000 1:7 500 1:15 000	1986 1985	9104 9106, 9158
SPAIN/ESPAC	ENE (ES)			
011 ANT	Puerto Arturo	1.:5 000	10/1991	9105

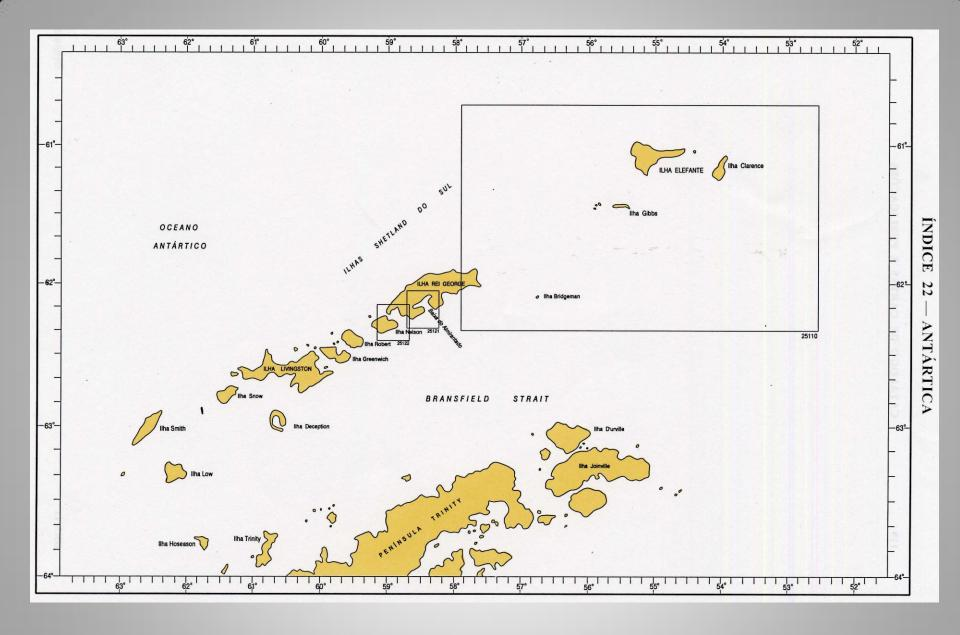


National No.	Title/Titre	Scale/Echelle	N.Edition	INT No.
ARGENTINA	ARGENTINE (AR)		TO SUMMAN	inimus?
100	Isla Decepción		1968	9120
136	Bahía Lasserre	1:30 000	1957	9125
137	Bahia Guardia Nacional 1:25 000		1957	9124
	Caleta Armonía		7107	
138	Estrecho Nelson, Espora y Mac Faria	me 1:50 000	1957	9121
	Isla Media Luna 1:10 000		200	2.50
139	Cuarterones en las islas Shetland del	Sur	1957	9121
	Plans: Isla Greenwich, puerto Yanà	cee 1:10 000		11850
	Isla 25 de Mayo, bahía 25 de Mayo	1:50 000		100
	Isla Livingston, bahías Sur y Falsa	1:30 000		(DEE)
H-711	Islas Shetland del Sur, isla 25 de May	10,		
	caleta Potter	1:10 000	1984	9123, 9124
	and the second of the second of the second			9151
BRAZIL/BRES	IL (BR)	Salle		
25121	Baia do Almirantado	1:40 000	10/1992	9125
	Plans: Enseada Martel (Plano A) .	1:20.000	10/1992	9123
	Estação Commandante Ferraz/	1.20 000		
	Fundeadouro Visca (Plano B)	1:5.000		
25122		1:40 000	9/1994	9123, 9124
107	Pian: Baia Edgell e Enseada Ardle	v 1:20 000	3/1234	9123, 9124
CHILE/CHILI				
1402	Isla Decepción	1.50.000	1050	
1402	Isla Decepción Bahía Yankee		1953	9120
	Caleta Balleneros	1:10 000		
1403		1:50 000	1961	0.04
1403	bana Amiranazgo	1:50 000	47.00	9125
1405	Estrecho Inglès y paso Lautaro	1.40.000	(Corr.to 1969)	
	Estrecho nigres y paso Lauraro	1:40 000	1963	
1406	Caleta Copper Mine	1:6.000	(Corr.to 1975) 1958	
1407	Bahía Fildes		1975	9123, 9124
1408	Caleta Nailon		1975	9123, 9124
1409	Estrecho Nelson		1978	9123, 9124
1410	Caletas en Bahía Fildes		1980	9123, 9124
4.44	Plans: Caleta Potter	1-10-000	1900	
	Caleta Ardley			
	Caleta Marian	Control of the contro		
1427	Bahía Chile, Puerto Soberania y Ense			9122
	Rojes e Iquique		1991	9144
	Plans: Bahia Chile	1:20,000	1371	
	Puerto Soberania y Ensenadas Rojas			
	e Iquique			

### **Extracts from the chart catalogue of Producer Nations**







Link to producer Nation website:

www.shoa.cl www.ukho.gov.uk

www.shom.fr www.statkart.no

www.mar.mil.br www.linz.govt.nz

www.hidro.gov.ar www.hydro.gov.au

www.dhn.mil.pe Etc, etc, etc......