## JUSTIFICATION FOR PROPOSED ADDITIONS TO INT CHARTING FOR REGION M

#### Melchior Islands

HCA12-07.1D

### Usage:

- Argentine scientific station "Melchior"
- Tourist vessel visits and small boat cruising in and around Melchior Islands and Dallmann Bay (2010-11 season 5300)
- Used by vessels transiting North and South

#### Charting:

- Existing INT chart coverage INT9157 (Chile) 1:150 000
- Existing National chart coverage:
  - Argentina H101 (1:20 000)
  - Chile 15215 (1:20 000)
  - Russia 58992 (1:30 000)
  - UK 3213 (1:35 000)
  - USA 29106 (1:35 000)
- WGS84 charting required and updated satellite imagery to reconcile retreating ice fronts/glaciers and channels that are now known to be open.
- To provide adequate large scale navigational INT coverage

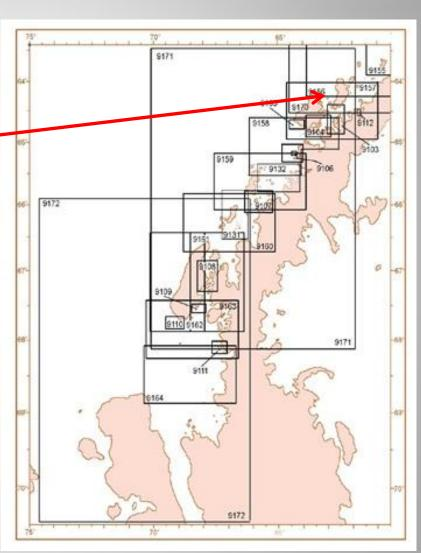
### **MELCHIOR ISLANDS**

Existing INT coverage INT 9157 (1:150,000)

2010-11 visits 4728

**Argentinian Base "Melchior"** 





### **PROPOSED NEW CHART 1:30,000**

INT \*\*\*\*

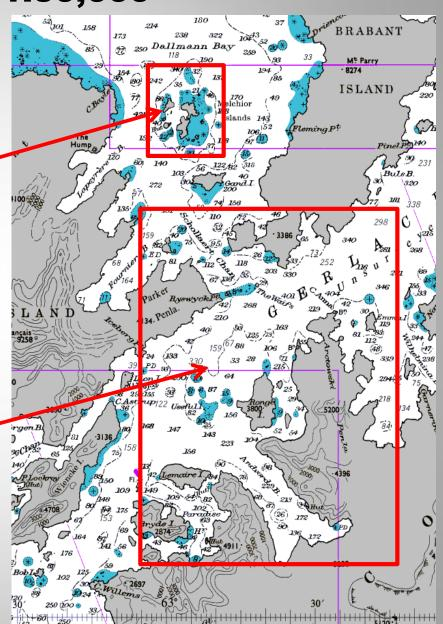
NORTH = 64° 14'.5 S

SOUTH = 64° 23'.0 S

WEST = 63° 04'.0 W

EAST = 62° 50'.0W

INT 9103 (CHILE) 1:50,000



# JUSTIFICATION FOR PROPOSED ADDITIONS TO INT CHARTING FOR REGION M

### **English Strait (Northern part)**

### Usage:

- Scientific Stations:
  - "Capitán Arturo Prat" Chile
  - "Pedro Vicente Maldonado" Ecuador
- Tourist vessel visits and small boat cruising in and around Aitcho Islands and Discovery Bay (2010-11 season 5400)
- Used by vessels transiting North and South

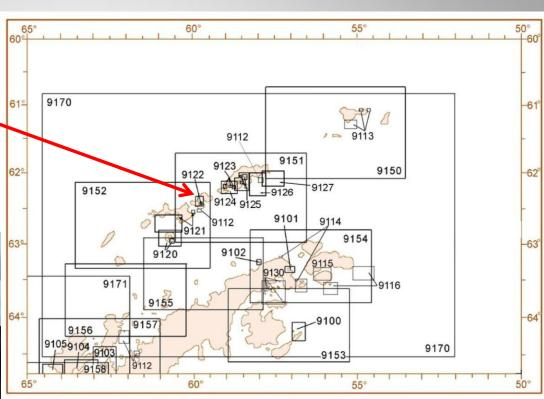
### Charting:

- Existing INT chart coverage INT9151 & INT9152 (Chile & Brazil) 1:150 000
- Existing National chart coverage:
  - Argentina H138 (1:50 000)
  - Chile 14230 (1:40 000)
  - Chile 14232 (1:6 000)
  - Russia 38902 (1:25 000)
  - UK 1774 (1:30 000)
- WGS84 charting required and updated satellite imagery.
- To provide adequate large scale navigational INT coverage

# PROPOSED ADDITIONS TO INT CHARTING FOR REGION M

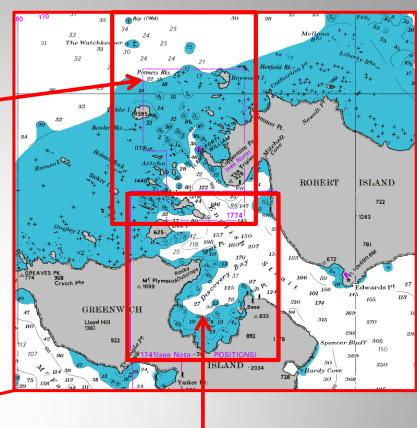
English Strait
Existing INT coverage
INT 9151 & 9152





LIMITS OF INT \*\*\*\*
1:25,000
NORTH = 62° 16.5 S
SOUTH = 62° 25.0 S
WEST = 59° 38.1 W
EAST = 59° 51.0 W





EXISTING INT CHART INT 9122 1:20,000 (CHILE)