HCA LONG TERM SURVEY PLAN Updated to September 2012

HCA12-08B

Table of MSRs, base/site calls, usage category, and current survey category

Note: In the tables below, high priority surveys have been emphasized in **yellow**. Indications of planned surveys appear in red. Indications of surveys completed appear in blue.

I. ANTARCTIC PENINSULA

Categories

Category	Usage	Catego	ry Current survey status
Α	Frequent	Α	Adequately surveyed
В	Regular	В	Requires re-survey at larger scale or to S-44 standard
С	Infrequent	C	Has not been systematically surveyed/Unsurveyed

Main corridors (see diagram on last page for MSR references)

MSR *	Name	Usage category	Survey category	Notes and INT chart coverage. Published and proposed.
1	James Ross Island cicular route	B+C	A + C	Prince Gustav Channel & Eastern corridor 55% surveyed. 45% unsurveyed. <i>Blocks surveyed by UK</i> 2005-07. <i>Blocks planned by UK for future seasons</i> . INT 9153
2	Joinville Island circular route	A+B	A + C	45% surveyed (Antarctic Sound), 55% unsurveyed. Blocks surveyed by UK 2005-07 and Uruguay & Venezuela 2008. Blocks planned by UK for future seasons INT 9154
3	Orleans Strait to Antarctic Sound	В	B + C	INT 9155
<mark>4</mark>	Gerlache strait	A	<mark>A + C</mark>	97% surveyed. INT 9156 & 9157 Blocks surveyed by Chile 2010-12 & UK 2005-07 also Flandres Bay 35% surveyed
5	Bismarck Strait	A+B	A + B	Approaches to Palmer Station and Port Lockroy. INT 9158. <i>Block surveyed by UK 2005-06, 2011 & Chile</i> 2010, 2011
6	Lemaire Channel	A	A+B	Petermann Is, Pleneau Is, Argentine Is, Yalour Is. 65% surveyed.INT 9106. <i>Block surveyed by UK 2005-06</i>
<mark>7</mark>	Grandidier Channel	A+B	B	INT 9158 & 9159
8	Cape Garcia to Jagged Island	B	C	INT 9159
<mark>9</mark>	Crystal Sound	B	B	Numerous reports of uncharted rocks. INT 9160
<mark>10</mark>	Liard Island to Rothera	B	C	INT 9161, 9108 AND 9163
<mark>11</mark>	Marguerite Bay	C	<mark>B + C</mark>	<mark>INT 9163 & 9164</mark>
<mark>12</mark>	Woodfield Channel	C	B	INT 9163
<mark>13</mark>	Woodfield Channel to Matha Strait	B	C	INT 9162 & 9160
13a	Northern transit from Adelaide Is.	С	С	INT 9162
<mark>14</mark>	Matha Strait to Hugo Island	B	C	INT 9160, 9159 & 9158

^{*} MSR = Maritime Shipping Route. The figures / letters in this column are shown on the MSR diagram which is on the last page.

15	Exit fom melchior Islands	В	B + C	INT 9156, 9157 & 9158
16	Deception Island to Antarctic Sound	В	B + C	INT 9151, 9152, 9154, & 9155. Blocks planned by UK for future seasons
<mark>17</mark>	South Shetlands MSR	A	A+C	INT 9151. SW corridor surveyed by UK, Livingstone Island to Penguin Island complete. Blocks surveyed by UK 2005-11,Brazil 2007-08 & Spain 2011/12
<mark>17A</mark>	Deception Island circular route	A	A	INT 9120 Deception Island circular route 100% complete. Blocks surveyed by UK in 2005-08. Large block from Livingston Is. To Deception Is. Surveyed by Spain 2011/12
<mark>18</mark>	Elephant Island MSR	A+C	A+C	INT 9150 Blocks surveyed by Brazil 2006
<mark>19</mark>	Elephant Island to KGI	A	C	INT 9150, INT 9151 Blocks surveyed by Brazil 2005
<mark>20</mark>	Deception Is to Brabant Island	A	C	INT 9120, INT 9155, 9156, 9157 Blocks surveyed by UK 2005-06
21	Elephant Islands to Danger Islands	В	С	INT 9150, 9154 & 9170
22	Elephant Island to Antarctic Sound	В	В	INT 9150, 9151 & 9154

Branch corridors and approaches

MSR	Name	Usage category	Survey category	Notes and INT chart coverage. Published and proposed
A	Marambio	B	C	INT 9100
В	Duse Bay and Eagle Island	В	C	Includes Crystal Hill. INT 9154
C	Paulet Island	A	<mark>A + C</mark>	50% surveyed, remaining area top of UKHO priority. INT 9112 Blocks surveyed by UK 2005-06
D	Brown Bluff and Fridtjof Sound	A	<mark>A+C</mark>	INT 9154 Blocks surveyed by UK 2006-07 Approaches to Brown Bluff complete up to 50m contour
Е	Hope Bay	A	A	INT 9101. 95% complete. Blocks surveyed by UK 2006-07 and Uruguay 2008
F	Gourdin Island and Siffrey Point	В	С	INT 9154
G	Bernado O' Higgins and approaches	С	С	INT 9102
Н	Curtiss Bay	С	С	INT 9155 & <i>915</i> 6
1	Hydrurga Rocks	В	С	INT 9156 & 9157
J	Alcock Island	С	С	INT 9156 & 9157
K	Portal Point	С	A+C	INT 9112 Charlotte Bay surveyed by UK 85% complete.
L	Enterprise Island	В	С	INT 9157
M	Melchior Islands and approaches	<mark>A+C</mark>	<mark>A+C</mark>	INT 9157 Blocks surveyed by UK 2005-06
N	Errera Channel	A	<mark>A+C</mark>	Includes Cuverville Is, Danco Is and Ronge Is. <i>INT</i> 9103 70% complete. <i>Blocks surveyed by UK</i> 2005-06
<mark>0</mark>	Andvord Bay	A	<mark>A+C</mark>	Includes Neko Harbour. INT 9103. 70% complete. Block surveyed by UK 2005-06
P	Paradise Harbour	A	<mark>A+B</mark>	Almirante Station and Waterboat Point. <i>INT 9104</i> . Paradise Harbour 95%, Bryde Channel 90%, Furguson Channel 80%. <i>Blocks surveyed by UK 2007-08 & Chile</i> 2010-12
<mark>Q</mark>	Neumayer Channel and Port Lockroy	A	A	100% complete. INT 9158 & 9104 Blocks surveyed by UK 2005-06 & Chile 2010-12
R	Arthur harbour	В	С	INT 9105
S	French Passage	В	В	INT 9106
Т	Prospect Point	В	С	INT 9107
U	Pendleton Strait	В	В	INT 9159
V	Matha Strait	В	С	INT 9160

MSR	Name	Usage	Survey	Notes and INT chart coverage. Published and
		category	category	proposed
<mark>VV</mark>	Detaille Island and	C	C	INT 9161 Detaille Island now has Historic Monument
	approaches			status, and following restoration will receive increased
				vessel traffic.
Х	Lallemand Fjord	С	С	INT 9161
Y	Shumskiy Cove	С	С	INT 9108
Z	Rothera	В	A	BAS and RN vessels. INT 9109. 100% complete. <i>Blocks</i>
				surveyed by UK 2007-08
Aa	Avian Island	С	В	INT 9110
Ab	Approaches to	С	В	INT 9111
	Millerand Island			
<mark>Ac</mark>	Port Foster and	A	<mark>A+B</mark>	INT 9120 Port Foster and Whalers Bay 99% complete.
	Neptunes Bellows			Neptunes Bellows completed to position Ravn Rock.
				Blocks surveyed by UK 2005-12 & Spain 2011/12
Ad	South bay and	A	A	INT 9121. 96% complete. Block surveyed by UK in
	Hannah Point			2006-07 & Spain 2011-12
<mark>Ae</mark>	McFarlane Strait	A	<mark>A + C</mark>	Half Moon Is cat A, Yankee Harbour 100%, McFarlane
				Strait 50%.
				INT 9121 & 9112. Blocks surveyed by UK in 2005-07
Af	English Strait	Α	A+B	Aitcho Islands and Discovery Bay. INT 9122 & 9152.
				78% complete.NE section still unsurveyed. <i>Blocks</i>
				surveyed by UK in 2005-07, Ecuador in 2004-12 and
				Chile.
Ag	Robert Point	С	С	INT 9151
Aĥ	Nelson Strait	С	A+C	INT 9151.80% complete. Block surveyed by UK in
				2005-07, Blocks surveyed by Chile in 2005-08
Ai	Maxwell Bay and	A	A+C	Ardley Cove, Marian Cove and Potter Cove. INT 9123.
	approaches			80% complete. Blocks surveyed by UK in 2005-07,
				Potter Cove surveyed by Argentina 2005-06, Uruguay
				2008 & UK 2011/12. Block planned by Brazil 2011
Aj	Admiralty Bay	Α	А	Artowski Station, Ferraz Station and Martel Inlet. INT
,				9125. Block surveyed by UK in 2006-07, Blocks
				surveyed by Peru 2002-06, Block surveyed by Brazil
				2007-08. Block planned by Peru 2009. Block planned by
				Brazil 2011
Ak	Penguin Island and	Α	A+C	Endurance 2005 survey. INT 9151 Approach channel
	approaches			surveyed by UK 2006, 50% complete. Block planned by
				Brazil 2011
AI	Cape Lookout	В	С	INT 9112
Am	Point Wild	A	C	INT 9150
An	Cape Valentine	B	C	INT 9150
Ao	Danger Islands	C	C	INT 9154
Ар	Dundee Island	B	A+C	INT 9154 60% Blocks surveyed by UK in 2005-07, Block
·		_		surveyed by Argentina in 2005-07
Aq	Herbert Sound	В	A+C	INT 9153. 90% complete. <i>Blocks surveyed by UK in</i>
4		_		2005-07
Ar	Historic Monument	В	С	INT 9153
As	Freud Passage	B	C	INT 9156 & 9157
At	Booth Is, Port	B	C C	INT 9158
<u>~~</u>	Charcot & Pleneau Is		∽	
Au	Gunnel Channel	В	С	INT 9108 & 9161
Av	Pourgoi Pas Island	C	C	INT 9163 & 9161
ΛV	i ourgor ras isianu	U	U	1141 J 100 & 3101

Main corridors

MSR	Name	Usage category	Survey category	Notes and INT chart coverage. Published and proposed.
1	Hobart to Macquarie Island	C	A + B	Annual re-supply station by Aurora Australis. Tourist vessels and fishing boats Charts - Hobart AUS173 and 174 Macquarie Island – AUS604 Cape Darnley to Tasmania - INT 74 (AUS 4074)
2	Hobart to Casey station	С	A + B	Annual re-supply of station by Aurora Australis and other vessel plus occasional tourist vessels. Charts. Hobart AUS173 and 174 Casey - INT9021 (AUS601) Cape Darnley to Tasmania - INT 74 (AUS 4074)
3	Hobart to Davis	С	A + B	Annual re-supply of station by Aurora Australis and other vessel plus occasional tourist vessels Charts - Hobart AUS173 and 174 Davis – INT9032(AUS602) Cape Darnley to Tasmania - INT 74 (AUS 4074)
4	Hobart to Mawson	С	A+B	Annual re-supply of station by Aurora Australis and other vessel plus occasional tourist vessels Charts Hobart AUS173 and 174 Mawson – AUS600 Cape Darnley to Tasmania - INT 74 (AUS 4074) Magnet Bay to Cape Rouse – INT 9035 AUS449
5	Hobart to Heard Island	С	A+C	Marine science voyage by Aurora Australis, customs patrol vessels plus occasional tourist and fishing vessels. Charts Hobart AUS173 and 174 Heard Island – AUS605 Cape Darnley to Tasmania - INT 74 (AUS 4074) Magnet Bay to Cape Rouse – INT 9035 AUS449
6	Fremantle to Heard Island	С	A+C	Marine science voyage by Aurora Australis, customs patrol vessels plus occasional tourist and fishing vessels.
7	Hobart to Commonwealth Bay	С	A+C	Occasional visits by Aurora Australis, Astrolabe and occasional tourist vessels Charts - Hobart AUS173 and 174 Commonwealth Bay – INT 9014 AUS603
8	Davis to Larsemann Hills	С	A+C	Occasional visits by Aurora Australis, Chinese re- supply vessel Xue Long and Russian re-supply vessels. No charts exist of the approaches to the Larsemann Hills Sandjeford Bay to Cape Rundingen INT 9030 AUS 451
9	Davis to Sansom Island	С	С	No chart coverage except at small scale. Scandjeford Bay to Cape Rundingen – INT 9030 AUS 451 scale 1:500,000. No chart exists on the approaches to Sansom Is.

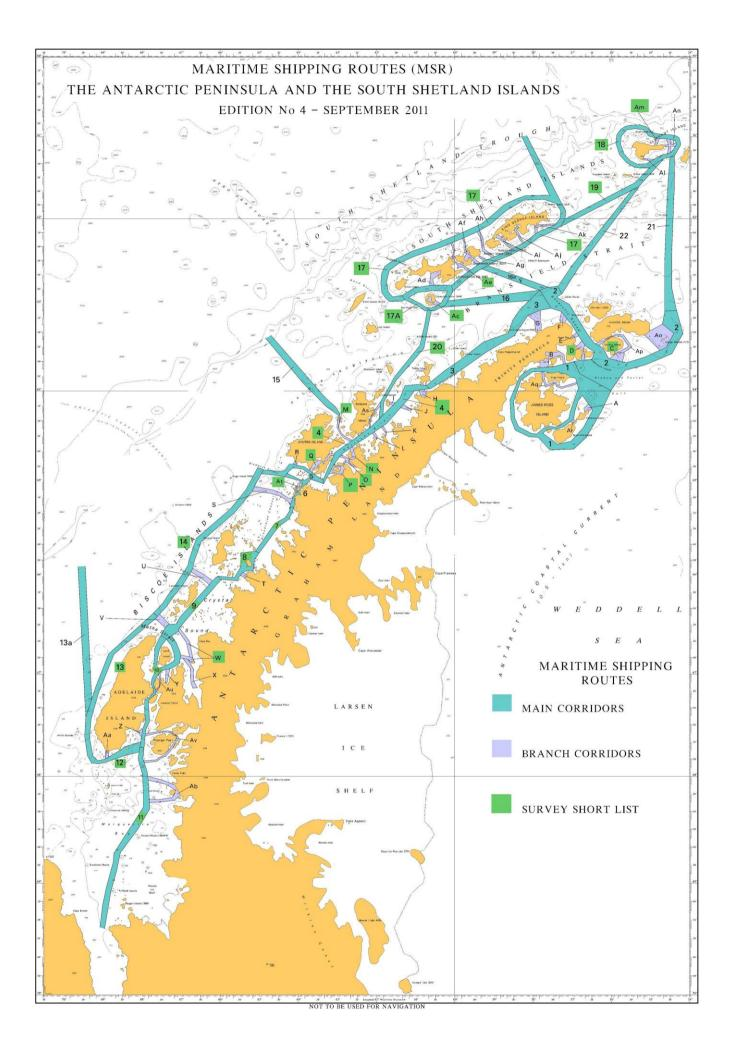
^{**} Australian Antarctic Division Submission

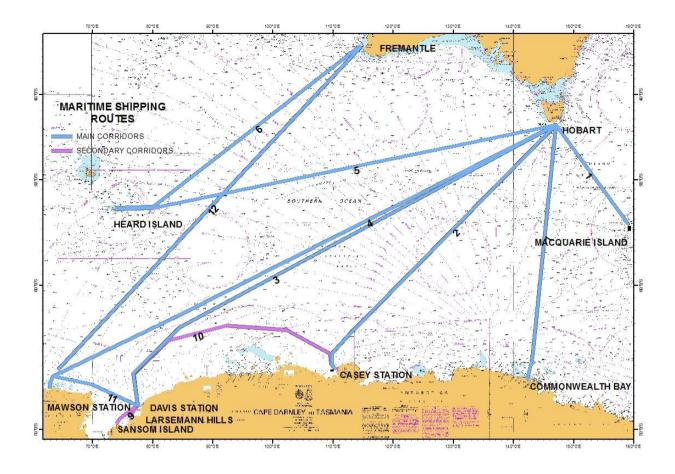
MSR	Name	Usage category	Survey category	Notes and INT chart coverage. Published and proposed.
10	Casey to Davis	C	C	Occasional use by Aurora Australis during re- supply voyages. Small scale Chart coverage only. Approaches to Casey - INT 9021 (AUS601), Mill Island to Cape Poinsett - INT 9020 (AUS454), Cape Darnley to Tasmania - INT 74 (AUS4074), Cape Rundingen to Cape Filchner - INT 9031 (AUS452) Sandefjord Bay to Cape Rundingen - INT 9030 (AUS451)
11	Davis to Mawson	С	С	Approaches to Davis Anchorage Annual resupply voyages. Small scale chart coverage only. Approaches to Davis Anchorage - INT 9032 (AUS 602) Sandefjord Bay to Cape Rundingen - INT 9030 (AUS451) Cape Rouse to Sandefjord Bay – INT 9033 (AUS450) Magnet Bay to Cape Rouse – INT 9035 (AUS449) Approaches to Mawson – INT 9036 (AUS600)
12	Fremantle to mawson	С	A + C	Occassional use by Aurora Australis for resupply voyages. Fremantle AUS113, AUS112, AUS754, AUS334 Cape Leeuwin to Southeast Indian Ridge – INT 710 (AUS 4710) Cape Darnley to Tasmania - INT 74 (AUS4074), Approaches to Mawson – INT 9036 (AUS600)
-	Hobart and Fremantle to Southern Ocean	С	A+C	Marine science voyages

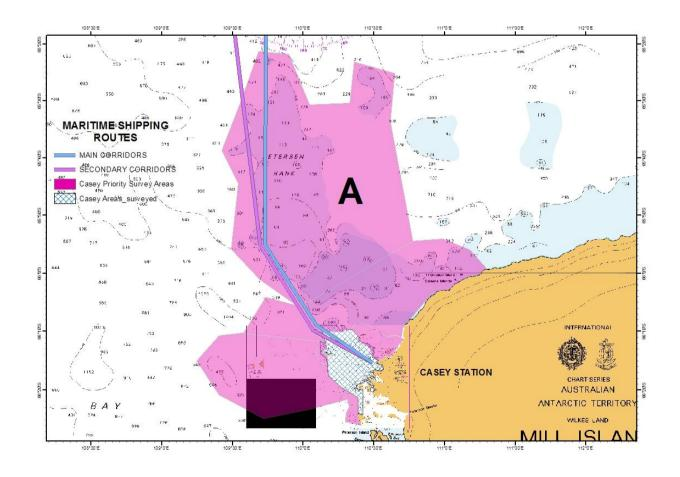
Branch corridors and approaches

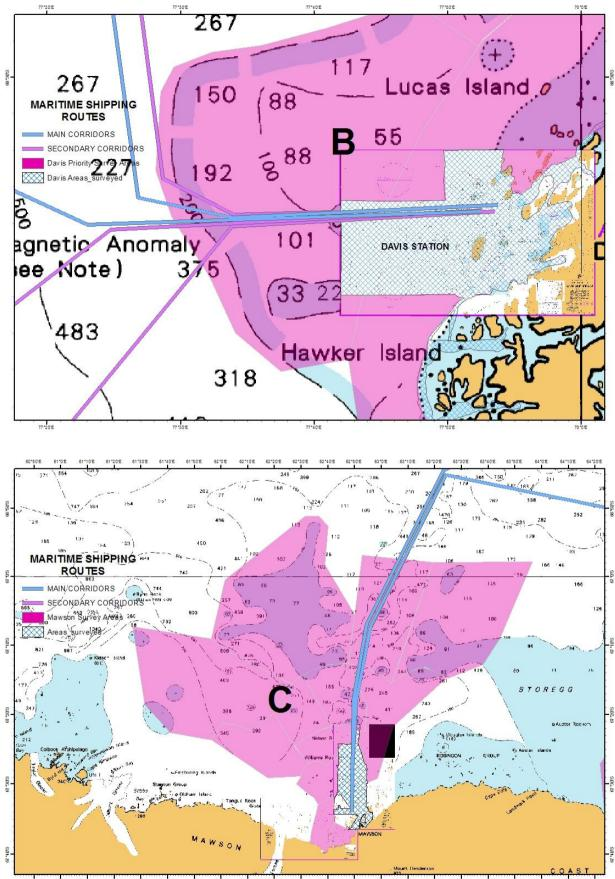
MSR	Name	Usage category	Survey category	Notes and INT chart coverage. Published and proposed
	Macquarie Island	С	A+C	AUS604
А	Casey	С	A+C	INT9021 (AUS601)
В	Davis	С	A+C	INT9032(AUS602)
C	Mawson	C	<mark>A+C</mark>	AUS600 – Proposed survey area Feb – Mar 2012.Four areas completed 2011/12 season
D	Commonwealth Bay	C	C	AUS603 - Proposed survey area Dec – Jan 2012
E	Cape Darnley	С	С	Potentially shallow unsurveyed area north of Cape Darnley restricts passage of vessels proceeding west from Prydz Bay. INT 9033 (AUS450)
F	Rouse Island	С	С	Infrequent visits. Potential anchorage / safe haven south of Davis Station for ships visiting Antarctic Stations in southern Prydz Bay.
8	Davis to Larsemann Hills	C	<mark>A +C</mark>	Occasional visits by Aurora Australis, Chinese re-supply vessel Xue Long and Russian re- supply vessels. No charts exist of the approaches to the Larsemann Hills
9	Davis to Sansom Island	С	С	No chart coverage except at small scale Sandjeford Bay to Cape Rundingen – AUS452 scale 1:500,000. No charts exist on the approaches to Sansom Island

10	Casey to Davis	C	С	Occasional use by Aurora Australis during re- supply voyages. Small scale Chart coverage only. Approaches to Casey - INT 9021 (AUS601), Mill Island to Cape Poinsett - INT 9020 (AUS454), Cape Darnley to Tasmania - INT 74 (AUS4074), Cape Rundingen to Cape Filchner - INT 9031 (AUS452) Sandefjord Bay to Cape Rundingen - INT 9030 (AUS451) Approaches to Davis Anchorage - INT 9032 (AUS602)
11	Davis to Mawson	С	С	Annual resupply voyages. Small scale chart coverage only. Approaches to Davis Anchorage - INT 9032 (AUS 602) Sandefjord Bay to Cape Rundingen - INT 9030 (AUS451) Cape Rouse to Sandefjord Bay – INT 9033 (AUS450) Magnet Bay to Cape Rouse – INT 9035 (AUS449) Approaches to Mawson – INT 9036 (AUS600)









80750E 6170E 6110E 6110E

