



INTERNATIONAL HYDROGRAPHIC ORGANIZATION HYDROGRAPHIC COMMITTEE ON ANTARCTICA – HCA 12th MEETING – MONTEVIDEO, URUGUAY OCTOBER 09 – 13, 2012

REPORT PREPARED BY THE HYDROGRAPHIC AND OCEANOGRAPHIC SERVICE OF THE CHILEAN NAVY (SHOA)

SERVICIO HIDROGRÁFICO Y OCEANOGRÁFICO DE LA ARMADA DE CHILE

- HYDROGRAPHIC ACTIVITIES
- CHARTS AND PUBLICATIONS
- MARITIME SAFETY INFORMATION
- OCEANOGRAPHIC ACTIVITIES
- OTHER ACTIVITIES





Hydrographic activities

- This year Antarctic hydrographic activities were developed by SHOA from February 11th to March 14nd, 2012, on board Auxiliary Tug Fleet ATF "Lautaro" (see picture) for surveying the area from Useful Islet to Wednesday Island, Gerlache Strait, surveying phase 3 of 4, affecting national charts 15350 (Int. 9104), 15351 and 15352 which surveying activities are depicted below.
- Additionally, maintaining tasks to sea level and environmental stations at "Prat" and "O'Higgins" bases were carried out, considering also measurements of geodetic vertexes, stereoscopic points for photogrammetric support and updates for the Antarctic Sailing Directions.

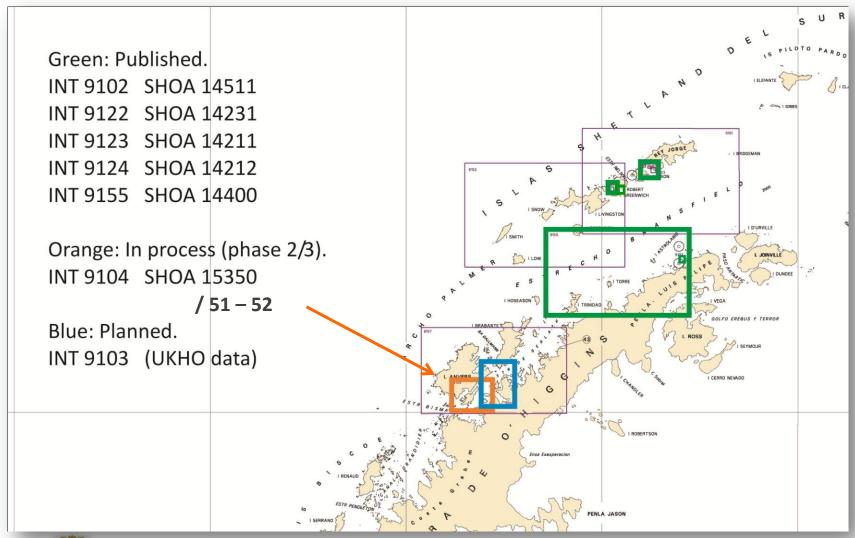


INT. N°	SCALE 1:	YEARS OF SURVEYS	
9104	50.000	2010 -2011 - 2012 - 2013	
9103 (UKHO data)	50.000	2014 - 2015	
9151	200.000	2016 - 2017	
9157	150.000	2018 - 2019 - 2020	





Cartographic scheme







- HYDROGRAPHIC ACTIVITIES

CHARTS AND PUBLICATIONS





INTERNATIONAL CHARTS

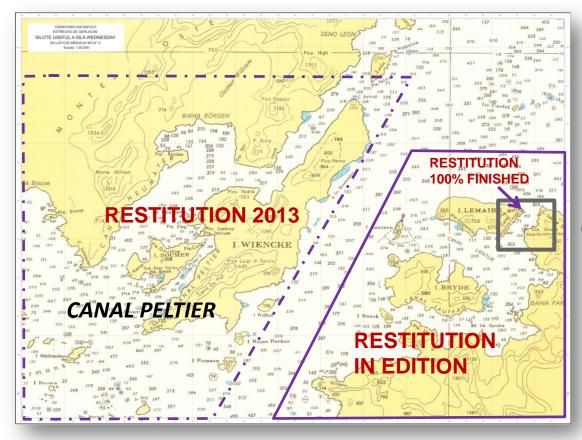


INT No. 9104





Status of photogrammetric data for National 15350 (INT No. 9104)



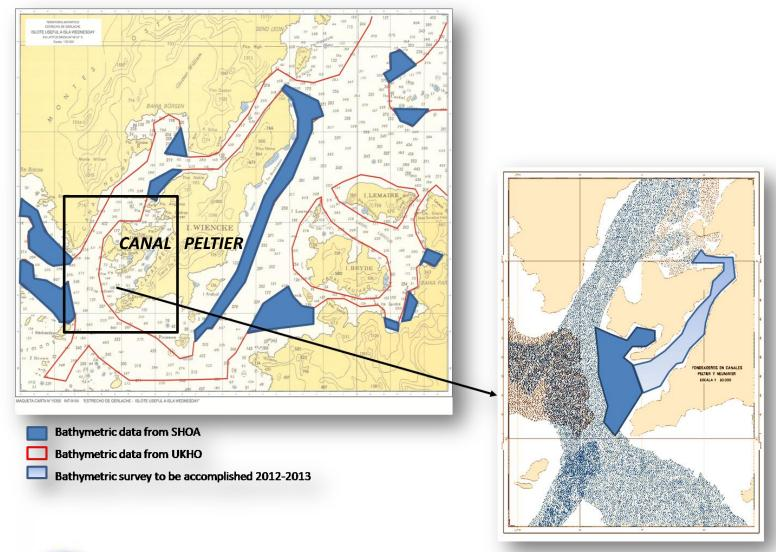
CALETA GLORIA

Photogrametric work accomplished 100%
Photogrametric work to be accomplished Dec. 2012 50%
Photogrametric work to be accomplished 2013





Areas of collected bathymetric data for National 15350 (INT No. 9104)







NATIONAL CHARTS



Estrecho Nelson & Caleta Gloria

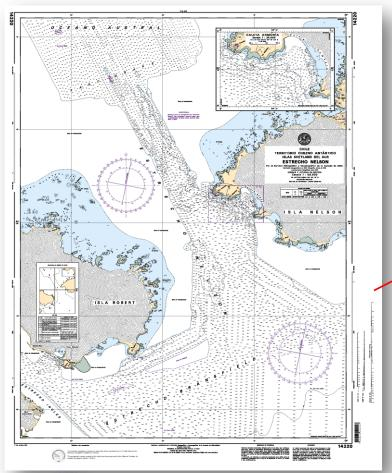


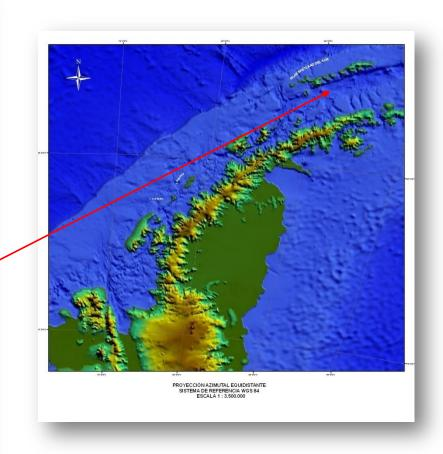


Cartographic Scheme / National Charts

New Charts:

NELSON STRAIT, 1:50.000 (14220) Projected Dec. 2012.





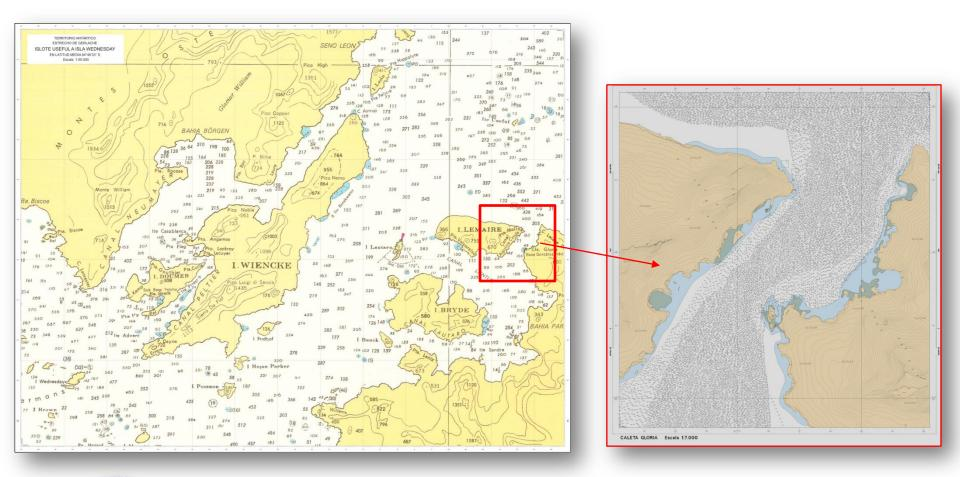




Cartographic Scheme / National Charts

New Charts:

GLORIA CREEK, 1:7.000 (National Chart) Projected Dec. 2012.







ELECTRONIC NAUTICAL CHARTS& PUBLICATIONS







Cartographic Scheme / ENC & Publications

Electronic Nautical Charts:

New ENC's, projected 2013

14211 INT9123	"CALETAS EN BAHÍA FILDES"	
	Caleta Potter	1:12.000
	Caleta Ardley	1: 12.000
	Caleta Marian	1: 12.000
14212 INT9124	"BAHÍA FILDES"	1: 22.000

Publications:

Updating of SHOA Pub. 3006, "Antarctic Sailing Directions".





- HYDROGRAPHIC ACTIVITIES
- CHARTS AND PUBLICATIONS
- MARITIME AND SAFETY INFORMATION





Maritime Safety Information

Chile operates an information infrastructure in accordance with the assigned area of responsibility IMO NAVAREA XV.

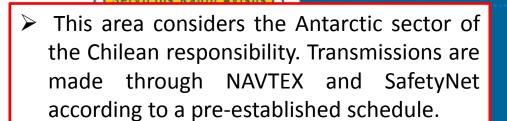






Maritime Safety Information

RadioAvisos - NAVAREA XV - Chile



Additionally, the Meteorological Service of the Navy broadcasts through NAVTEX and SafetyNet the navigational warnings about ice edges and plotting of drifting icebergs.







- HYDROGRAPHIC ACTIVITIES
- CHARTS AND PUBLICATIONS
- MARITIME SAFETY INFORMATION
- OCEANOGRAPHIC ACTIVITIES





Oceanographic activities

TIDE GAUGE MAINTENANCE.

"Base Prat".

"Base O'Higgins".

TIDE GAUGE INSTALLATION.

"Bahía Paraíso". "Bahía South".



BASE General O'higgins, Cabo Legoupil, Península Antártica



Base Gabriel González Videla, Bahía Paraíso, Península Antártica



- HYDROGRAPHIC ACTIVITIES
- CHARTS AND PUBLICATIONS
- MARITIME SAFETY INFORMATION
- OCEANOGRAPHIC ACTIVITIES
- OTHER ACTIVITIES





Other activities

ANTARCTIC GEOGRAPHIC NAMES

The National Committee of Antarctic Geographic Names continuous its work in the Geographic Names Dictionary by checking the charts of the area.











REPORT PREPARED BY THE HYDROGRAPHIC AND OCEANOGRAPHIC SERVICE OF THE CHILEAN NAVY (SHOA)

SERVICIO HIDROGRÁFICO Y OCEANOGRÁFICO DE LA ARMADA DE CHILE