
HYDROGRAPHIC COMMISSION ON ANTARCTICA



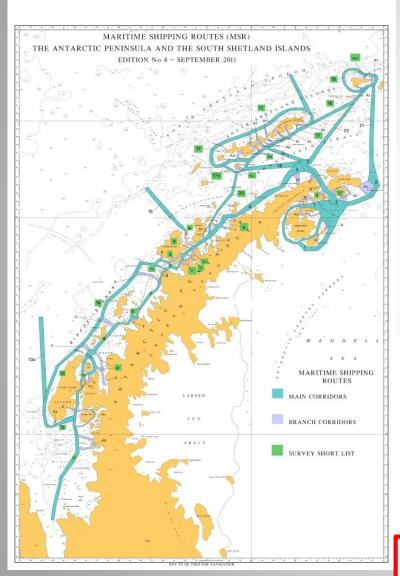
SURVEY PRIORITISATION WORKING GROUP HCA 12 MONTEVIDEO, URUGUAY

MEMBERS AND OBSERVERS OF THE HCA

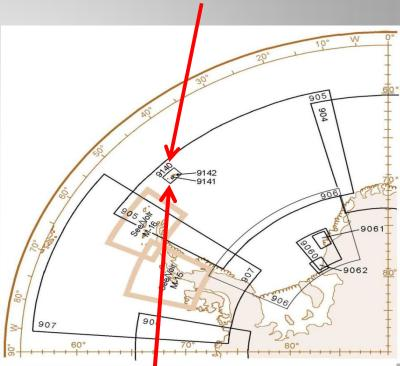
DO WE NEED TO AMEND THE MSR ROUTES AND SURVEY PRIORITIES TO INCLUDE THE SOUTH ORKNEY ISLANDS ??



EXISTING MSR ROUTES



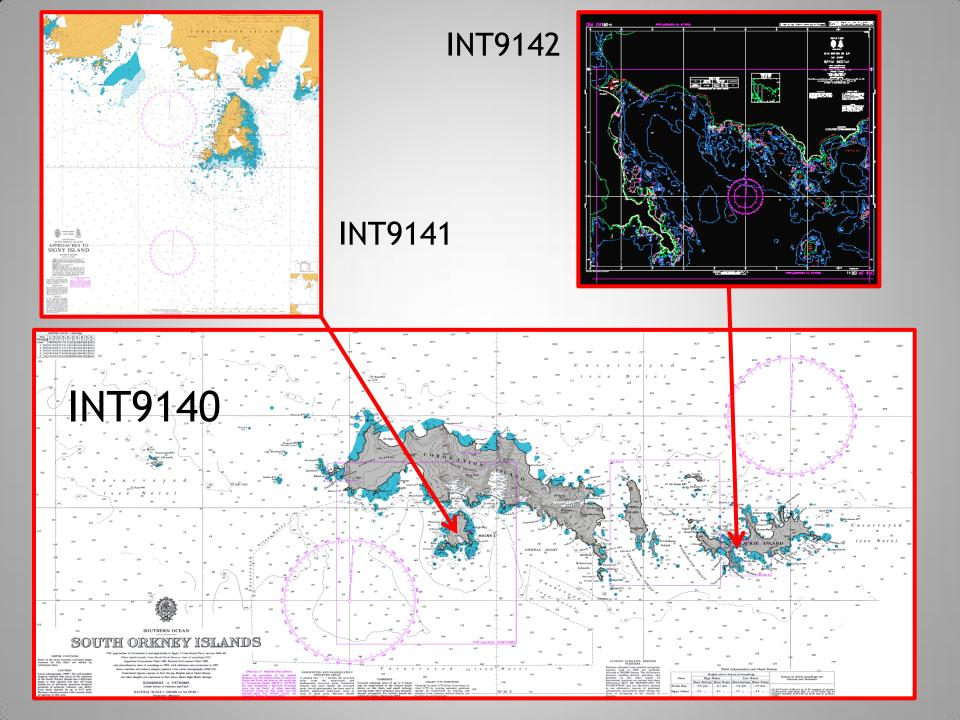
SOUTH ORKNEY ISLANDS



BELLINGSHAUSEN SEA TO WEDDELL SEA (90° - 0°W)

MER BELLINGSHAUSEN A MER DE WEDDELL (90° - 0°)

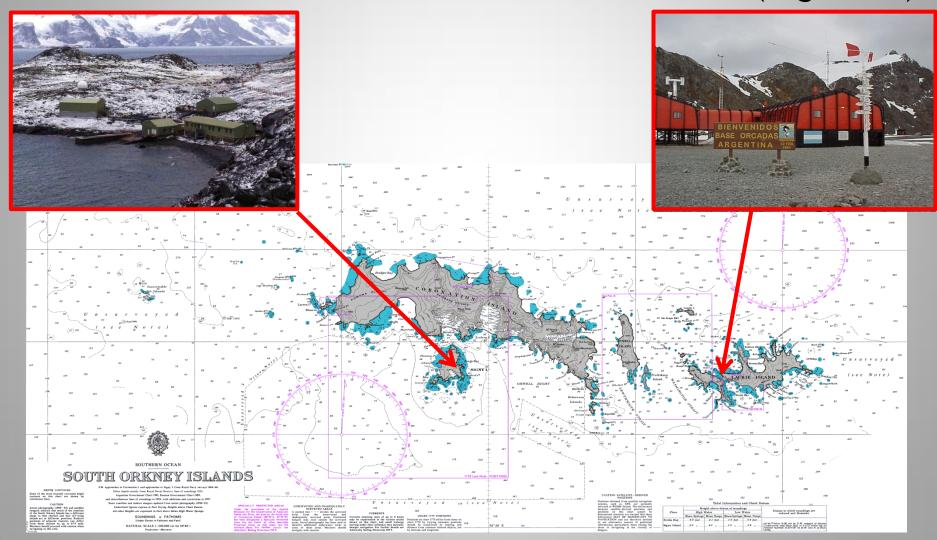
	INT No.	Prod.	National No.	TITLE / TITRE	CHART LIMITS / Li		ITES DE LA CARTE		Scale / Echelle		Date	Format	Printer (Nat. No. – Date NE)
					South/Sud	North/Nord	West/Onest	East/Est	1:	Lat	1st Ed/NE		
	904	See/Voir M	.5										
	905	DE		South Sandwich Islands	71°00.00'S	59°10.00'S	59°00.00′W	11°00.00′W	2 000 000	66°	Proj.13		
	906	GB	4906	Weddell Sea	78°41.30'S	70°00.00'S	63°00.00°W	14°32.80'W	2 000 000	66°	05/		
	907	GB	4907	Antarctic Peninsula	74°00.00°S	55°40.00'S	86°02.00°W	53°00.00°W	2 000 000	66°	00/		
	908	See/Voir M.10											
	9060	RU	31147	Cabo Rol to Vahsel Bay	77°58.00°S	74°05.00'S	35°50.00°W	23°50.00'W	500 000	75°	00/10		
	9061	GB	3629	Approaches to Halley Base	76°00.00'S	74°12.78'\$	29°00.00°W	24°20.30'W	200 000	75°05'	05/		
	9062	US	29742	Vashel Bay and Vicinity including Belgrano	78°20.00'S	76°50.00°	37°30.00°W	31°30.00°W	200 000	77°35'	12/		
				Station									
	9140	AR		Islas Orcadas del Sur	61°10.00'S	60°10.00'S	46°55.00°W	44°08.00°W	150 000	60°40'	Post 15		
Γ	9141	GB	1779	Approaches to Signy Island	60°54.60'S	60°35.00'S	46°02.67'W	45°26.00'W	50 000		06/		
				Plan A – Borge Bay and Approaches	60°42.90'S	60°41.50'S	45°38.00'W	45°30.64'W	10 000				
	9142	AR	H-651	Bahía Scotia	60°47.10°S	60°43.40'S	44°45.00'W	44°36.00'W	10 000		12/		



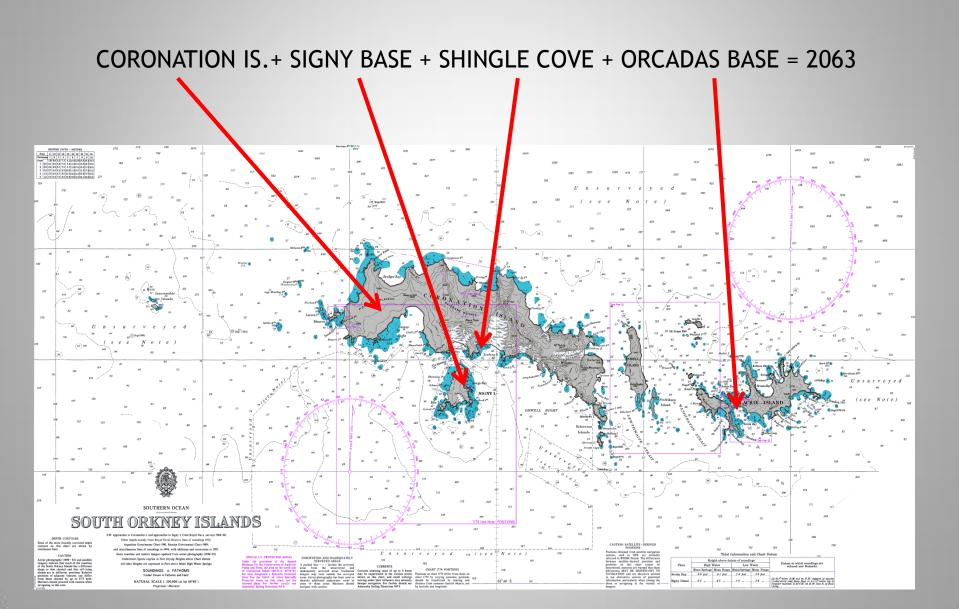
SCIENTIFIC BASES

SIGNY BASE (UK)


ORCADAS BASE (Argentina)



IAATO VISITOR STATISTICS 2011/12 SEASON



RECENT ARGENTINE SURVEYS



QUESTIONS??