

National Report by

United Kingdom of Great Britain and Northern Ireland



13th HCA, Cadiz, Spain

United Kingdom
Hydrographic Office

News

+ UK has purchased HMS Protector to reinforce our commitment to the Antarctic







Survey and charting progress in Antarctica since last meeting

 Three surveys have been carried out by HMS Protector in the 2012 – 2013 season.

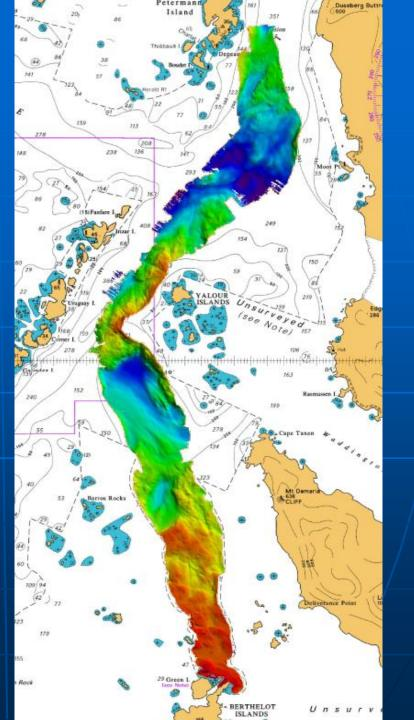
- Green Island
- Arthur Harbour
- Orne Harbour







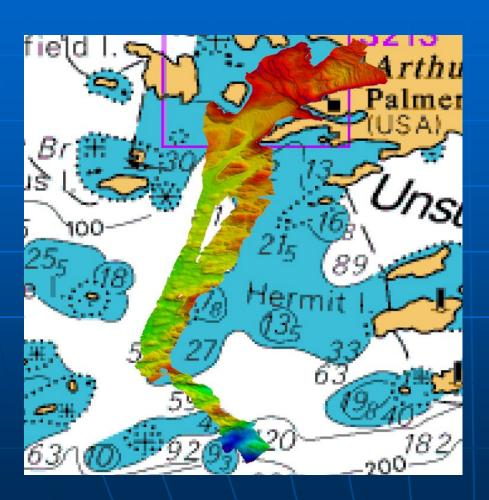
Green Island







Arthur Harbour and Orne Harbour



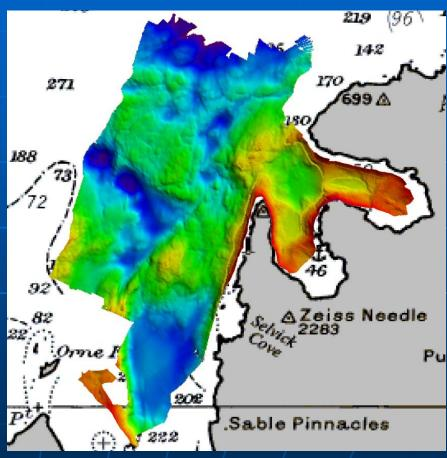






Chart and ENC Production

- + 2 new editions in progress
 - INT9132 Grandidier Channel
 - INT9107 Pendleton Strait
- + 18 GB cells currently available in HCA region, coverage currently comprises:
 - 2 Harbour
 - 2 Approach
 - 5 Coastal
 - 0 General

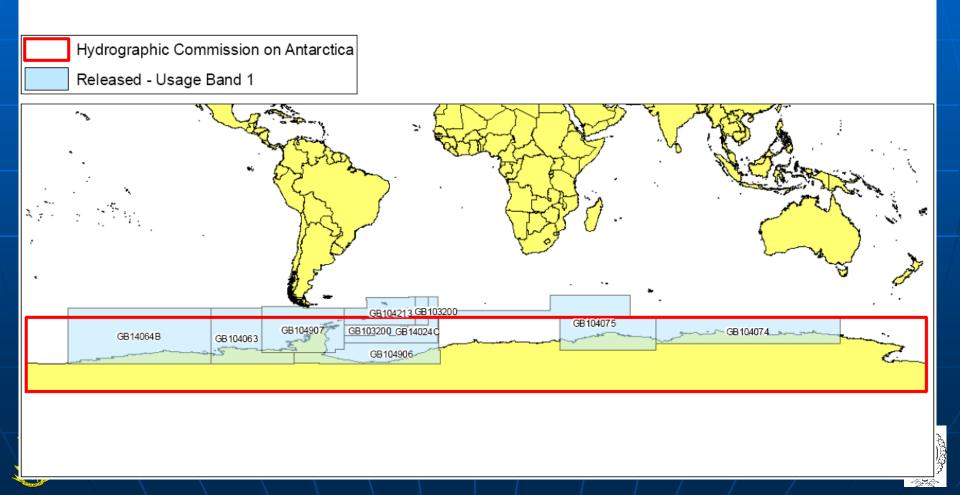






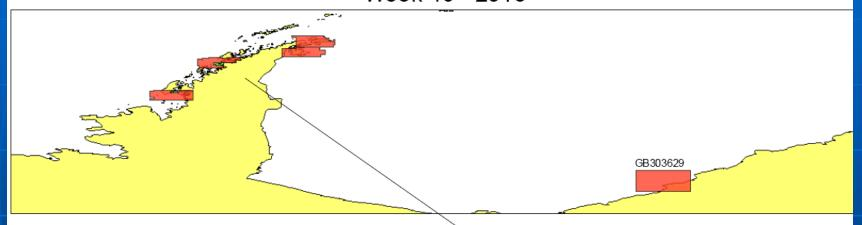
GB Band 1 ENC's

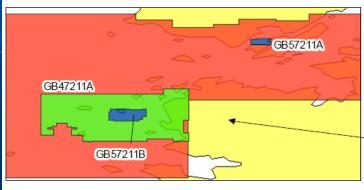
GB ENC cells within the Hydrographic Commission on Antarctica Week 46 - 2013

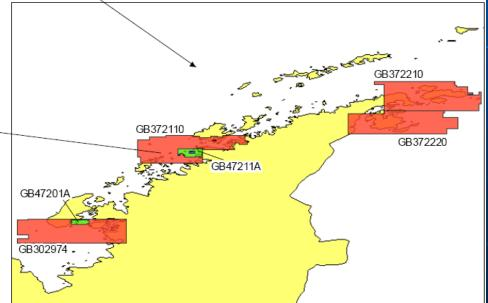


GB Bands 3, 4 and 5 ENC's

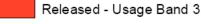
GB ENC cells within the Hydrographic Commission on Antarctica Week 46 - 2013











Released - Usage Band 4


Released - Usage Band 5



Publications

Sailing Directions

The present edition of NP 9, Antarctic Pilot, was published in 2009. The next New Edition of this publication is due to be released in September 2014







Planned activities for 2013/14

- + Chart Production INT 9107 and INT 9132
- + Publications

- 1 New Edition Sailing Direction in 2014
- + Continuing efforts to support local data gathering initiatives, and to link these into a broad programme of prioritised chart compilations and new editions.





Issues that may require HCA Consideration

- + Crowd Sourcing trials
 - Results
 - The way forward





Any other matters of relevance to HCA

Satellite Derived Bathymetry

- Trial being conducted against multibeam data collected at the same time as imagery
- Data currently being assessed by UKHO and compared and results expected mid January



