

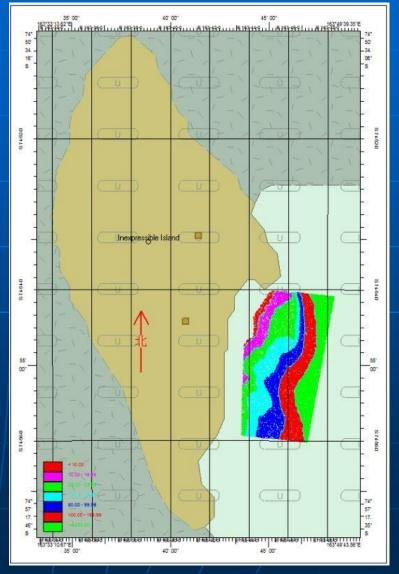
National Report by

CHINA

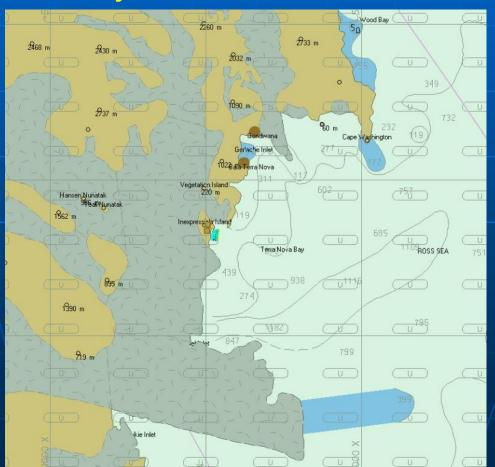
- new charts produced (INT, national, ENC)
 No new charts published.
- areas surveyed
 12Km².
- risk assessment studiesNo studies.
- impact of Polar Code on your activities
 No impact.




+ areas surveyed
 Totally 12^{km2}
 nearby waters Eastern of
 Inexpressible island and
 Victoria Land.

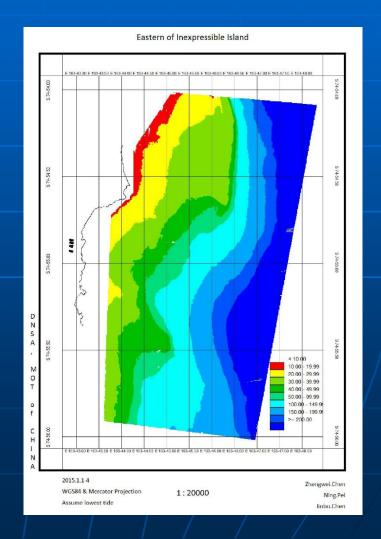














- + areas surveyed
- Find an anchorage for scientific research ship.
- ➤ About 1.19^{km2}.
- Coordinates of this area
 - A: 74° 54'45"S,163° 44'30"E
 - B: 74° 54'45"S,163° 46'00"E
 - C: 74° 55'40"S,163° 46'00"E
 - D: 74° 55'40"S,163° 44'30"E



+ areas surveyed

The depth are 30 to 50 meters there

The underwater terrain is relatively flat.

Temporarily named "Zhenghe".















Status of Relations with Other Organizations

- + scientific and polar institutes
- Navigation Guarantee Center of East China Sea (NGCE) of China Maritime Safety
 Administration
- Polar Research Institute of China







Status of Relations with Other Organizations

cruise vessels
 Chinese ice-breaker, "XueLong" Ship.
 Small dingey, "HaiXun 166-01"





Planned Activities for 2016-17

+new surveys

According to the arrangement of the State Oceanic Administration, We plan to survey Adjacent sea area of ZHONGSHAN and GREAT WALL

Station.





Particular Issues that may require HCA Consideration:

- + Take note of this report.
- China is intend to provide hydrographic information to INT chart and ENC.

