#### IHO Hydrographic Commission on Antarctica (HCA)

National Report by

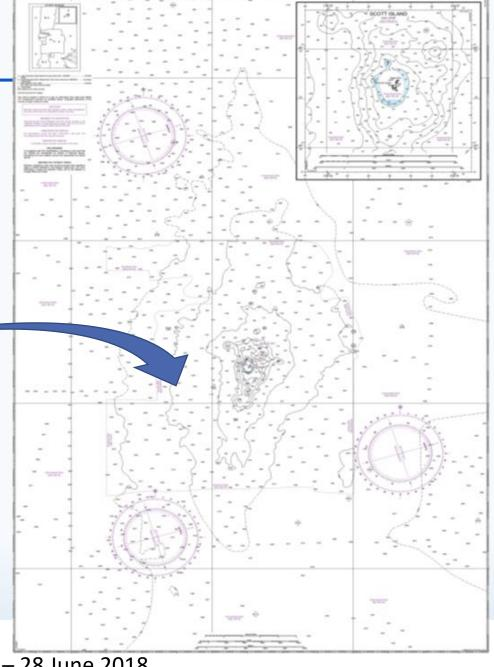
**United States** 

# Survey and charting progress in Antarctica since HCA-14 (June 2016)

new charts produced (INT, national, ENC)

NGA chart 29282 Scott Island and Vicinity, 2017 edition 1:25,000, 1:75,000







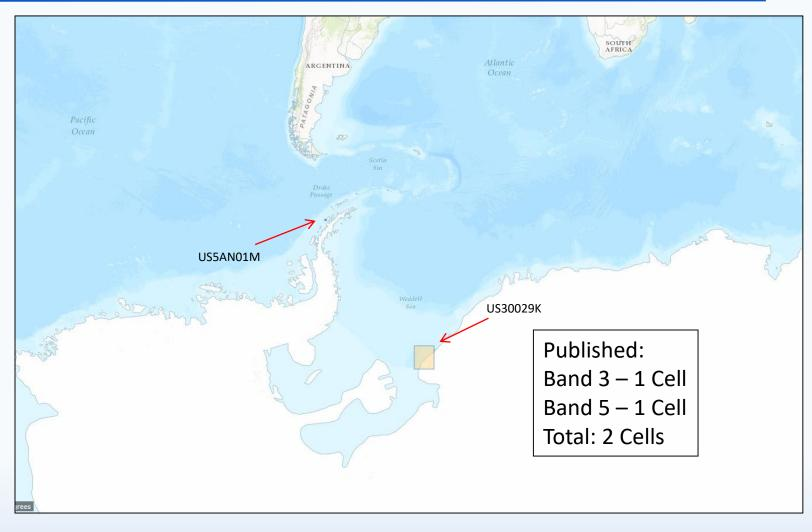
NGA chart 29322 Cape Royds to Hut Point, 2017 edition 1:50,000 Southern Ocean South Orkney Islands Queen Maud Land Weddell Sea Ronne Graham ice Land Amery shelf ice shell South x Pole Marie Byrd Land **\mundsen** Sea Ice shelf Victoria Ross Southern Land Sea Ocean Scott . \* Balleny Island Islands Image Credit - https://maps.ngdc.noaa.gov/viewers/bathymetry/



# Survey and charting progress in Antarctica since HCA-14 (June 2016)

- ENC US30029K
  Vahsel Bay and Vicinity
- ENC US5AN01M Approaches to Arthur Harbor and Arthur Harbor

- NGA Partnering with NOAA
- Sources: DNC® libraries & others



## Survey and charting progress in Antarctica since HCA-14 (June 2016)

- areas surveyed
  - NGA Dynamic World Coastline project
    - 1:50,000 map scale accuracy
    - Coastline collected and validated against high resolution commercial satellite imagery
    - Antarctica scheduled for 2019
    - Maintenance and hosting: TBD
- risk assessment studies none
- impact of Polar Code on your activities none

## Status of Relations with Other Organizations

scientific and polar institutes

National Science Foundation

trackline data

The IHO Data Centre for Digital Bathymetry (DCDB) is hosted by the U.S. National Oceanographic and Atmospheric Administration (NOAA) on behalf of the IHO Member States.

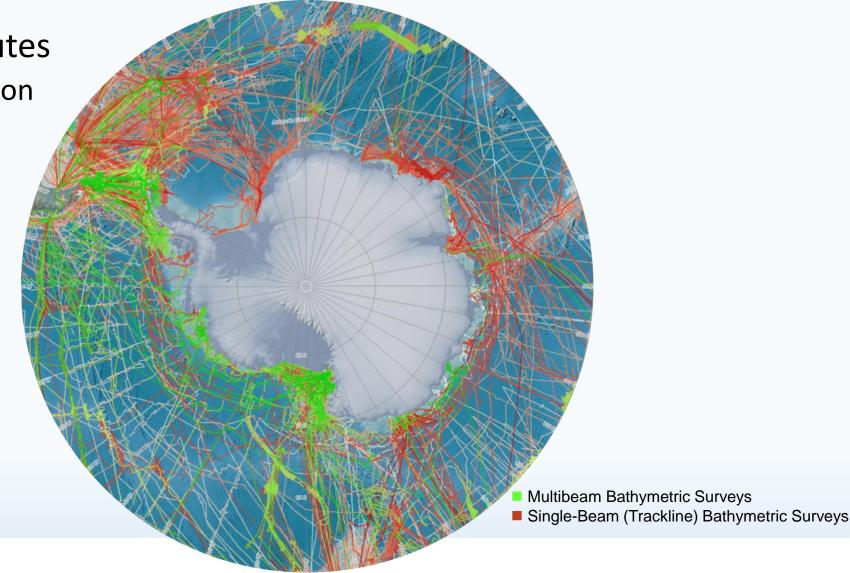
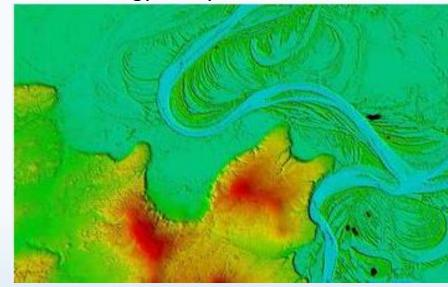


Image Credit - https://maps.ngdc.noaa.gov/viewers/bathymetry/



## Status of Relations with Other Organizations

- scientific and polar institutes
  - NGA, National Science Foundation
  - 3-D Digital Elevation Models of Alaska Under ArcticDEM Project
- White House Office of Science and Technology Policy
- National Science Foundation
- University of Minnesota
- University of Illinois
- Ohio State University
- Cornell University






Image Credit - https://nsf.gov



## Status of Relations with Other Organizations

 cruise vessels – Carnival Cruise Line has agreed to release information to Data Centre for Digital Bathymetry (DCDB)

 hydrographic data <u>received</u> from other organizations – UK, SP, AUS, JA

 hydrographic data <u>provided</u> to other primary charting authorities and/or GEBCO - NTR

### Planned Activities for 2018-19

- new charts
  - Non currently planned, reviewing current scheme to determine future needs
- new surveys
  - USN to provide data NTR

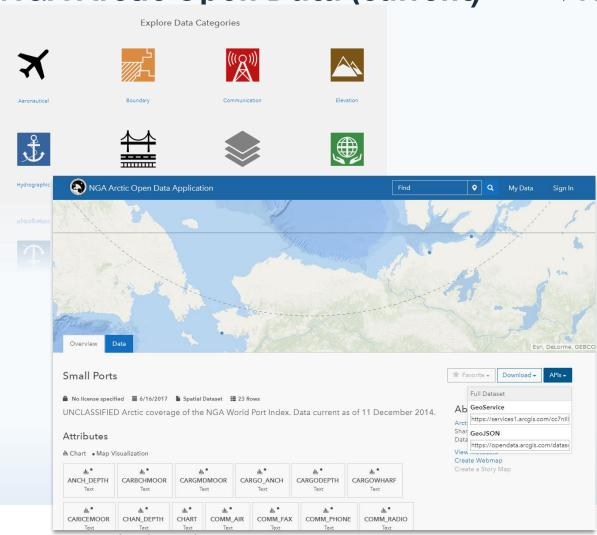
## Any other matters of relevance to HCA





## Any other matters of relevance to HCA

#### NGA Arctic Open Data (current) ——NGA Polar Open Data (future)



Downloadable and Service-Enabled

- Airfields
- Maritime Boundaries and Submissions
- Sea Ice Extents
- Search and Rescue Zones
- Energy Resource Potential from USGS
- Natural Earth Features
- Natural Resource Potential
- NAVTEX Sites
- Shipping and Hydrography
- World Port Index

Interoperable service endpoints support a Spatial Data Infrastructure.



## Any other matters of relevance to HCA

US Board of Geographic Names (BGN)

 New US Representative (Trent Palmer-NGA), Executive Secretary for Foreign Names Committee (FNC)

GEOnet Names Server (GNS). Access through the BGN's website: http://geonames.usgs.gov/foreign

## Thank You