

Report on the

INT Chart and ENC Scheming and Production Status for Region M

(HPWG Chair)

HCA15 Niteroi, Brazil 2018

INT chart and ENC progress since HCA14)

- → Current number of charts in INT Region M is 117
- + 90 charts published up to June 2018
- New INT charts published since HCA14 is 12, 9128(ES), 9104 & 9103(CL), 9125(BR & PE), 9000(IT), 905(DE), 9111(AR) & 9117, 9165, 9131, 9159 & 9160(UK)
- New ENCs published since HCA14 is 29, Argentina x2, Chile x2, Brazil/Peru x2, France x4, Italy x1, Germany x1, Spain x1, USx2, Japan x7 & UK x7.



 New INT charts and ENCs planned for 2018/19 is 5: 9166, 9114* & 9113* (UK), 9140 & 9101 (Arg)

(* Amendment to INT scheme, to be discussed)

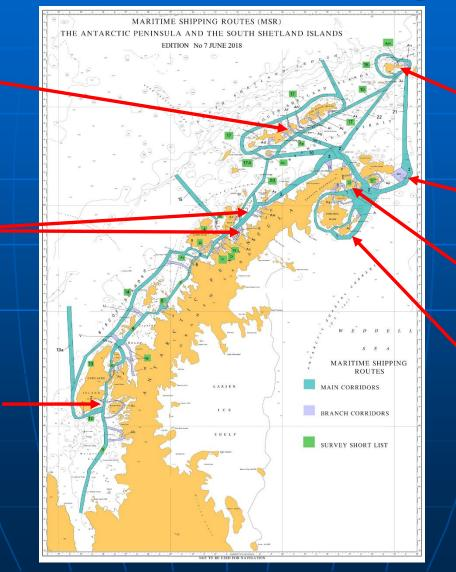


New INT chart proposals from UK and amendments to scheme from INT Coordinator - Region M

Robert Point

INT9112

Biscoe Wharf and Horseshoe Island



INT9113

INT9116

INT9130

INT9133

Current vessel movements.

No vessel visits, propose remove





Current vessel movements.

No vessel visits, propose remove



Vessel transits retain



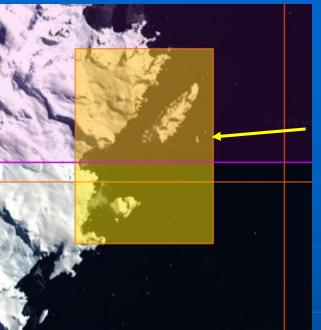
Current vessel movements.

Cape Valentine
Very few vessel visits (174pax),
propose remove



Vessel visits retain






Freud Passage. No vessel traffic, propose remove

Hydrurga Rocks.
Already charted on INT 9165, propose remove

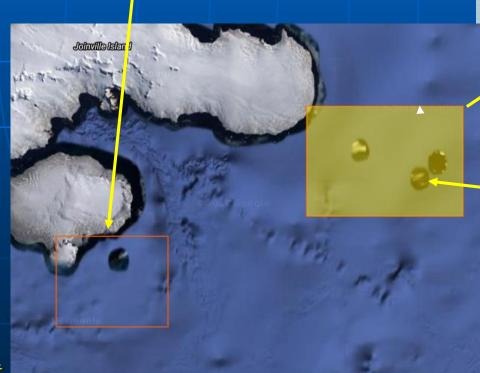




Portal Point. To be charted on INT9166, propose remove.

Current vessel movements.

Vessel visits, retain.

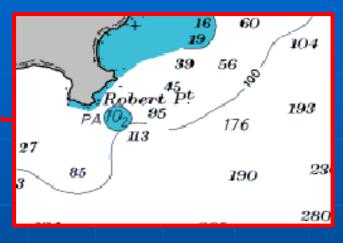


Limited vessel visits, propose remove



Proposed new INT chart for Robert Point, Robert Island, South Shetland Islands.





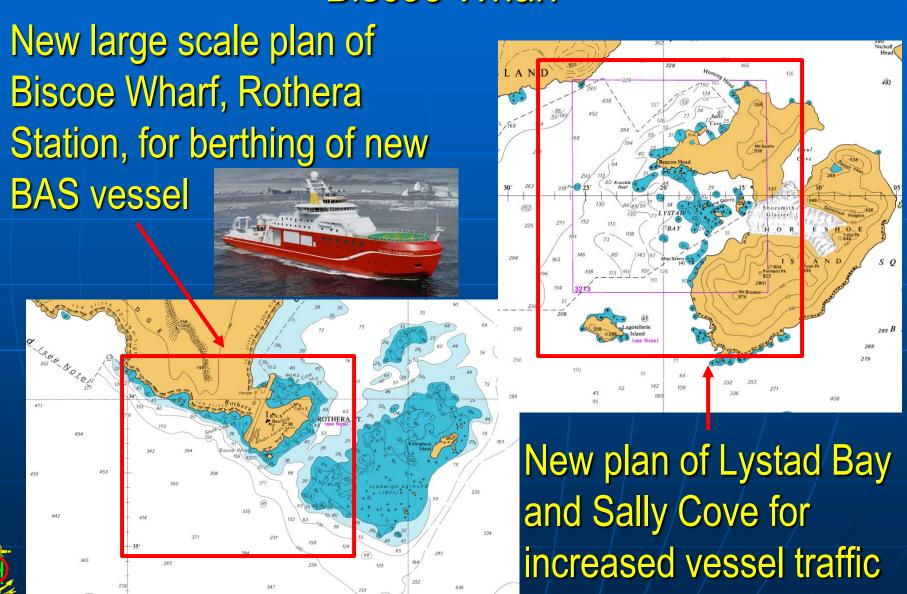
Current vessel movements



Existing MSR corridor "Ag" 2045 pax "2018/19



Proposed New INT chart of Horseshoe Island and Biscoe Wharf



Proposed additions, amendments and deletions to Region M INT scheme

- INT9112 Yankee Harbour, Penguin Island, Robert Point, Point Wild and Cape Lookout
- INT9113 Biscoe Wharf & Horseshoe Island (New)
- + INT9114 Fridtjof Sound, Brown Bluff & Paulet Island
- + INT9130 Crystal Hill to Devil Island, Devil Island, Gourdin Island and Approaches to Snow Hill Island
- Scheme is now more geographically logical and has freed up INT9116 & INT9133 for future use

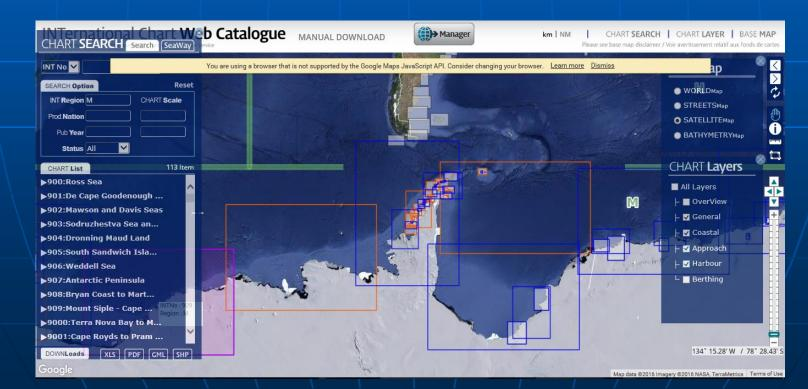
Plans deleted from INT scheme:

- Freud Passage, Portal Point & Hydrurga Rocks (INT9112)
- Cape Valentine (INT9113)
- Danger Islands (INT9116)
- Bald head, View Point, Matts Head, Crystal Hill & Camp Point (INT9130)



INTernational Chart Web Catalogue

- + Region M continually updated as charts are published.
- All HCA15 amendments to be inserted into database.





IHO HCA collaboration with IAATO

- Since HCA13 the Region M Coordinator has been given access to the IAATO AIS vessel tracker
- Great insight into ships movements and highlighting areas where INT chart/ENC coverage is lacking and requires larger scale charting
- MS are encouraged to investigate whether Government/Scientific vessel AIS data can be supplied to INT Coordinator





