#### IHO Hydrographic Commission on Antarctica (HCA)

# National Report

Colombia

National Hydrographic Service, General Maritime Directorate (DIMAR)

#### Survey and charting progress in Antarctica

New data coverage

Areas Surveyed

Data Provision





### Update for INT paper charts

✓ January 2019

INT9157 (not published yet)

Title WILLHELMINA BAY

Area: 64-42S, 62-04W, 64-24W and 61-48W

Depths: 20m to 600m

Technology: Single beam and Multibeam

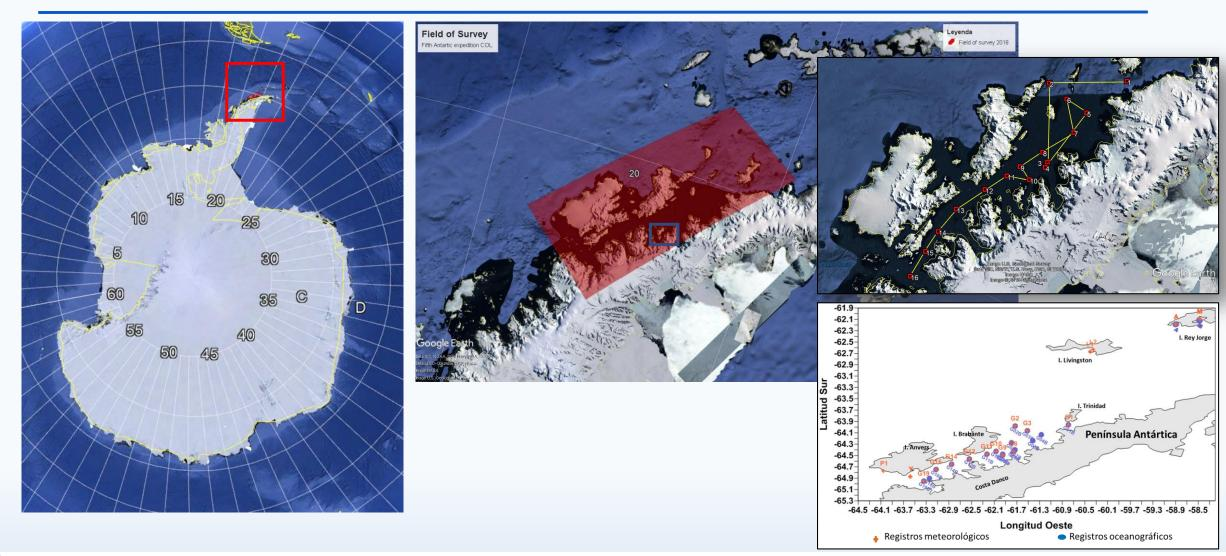
Coverage: 170km2


Units usage: Ocean Plattform

Small boat first survey response

Aerial Support (Helicopter)

### Areas Surveyed - Research Support





#### Extending possibilities for Scientific Research in unsurveyed areas









































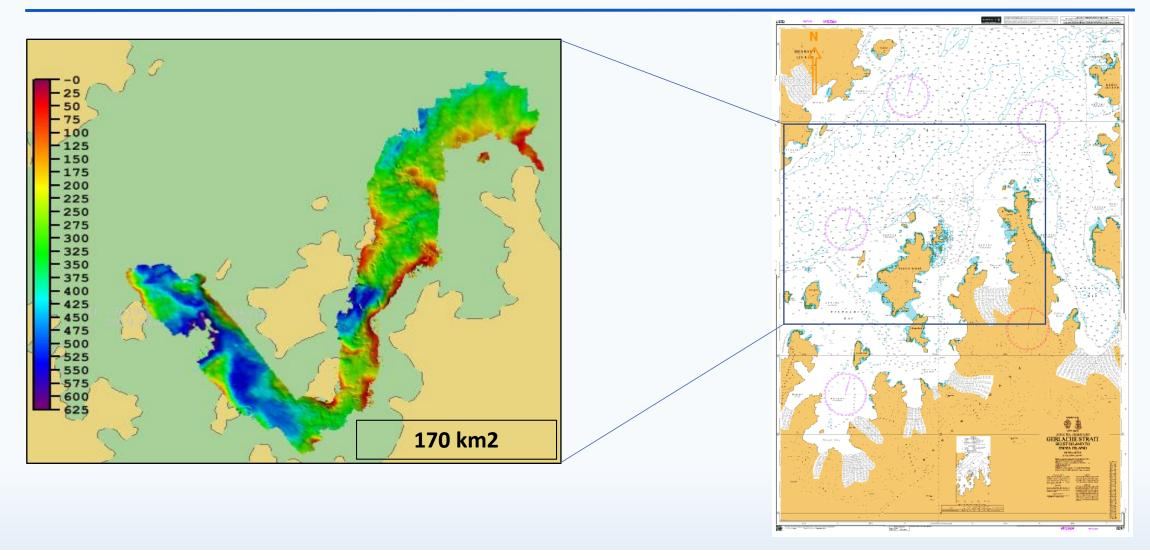








#### Results



## Full Mission Simulator – Training Program



More tan **2.000 cadets and 1.000 crew members** from diverse floating units have received the training program.









http://www.escuelanaval.edu.co/es/navegar-en-la-antartidaes-posible-desde-la-escuela-naval-de-cadetes-almirante-padilla