

South African National Antarctic Programme

SANNAP AP















SANAP DEAT DST LOGISTICS / **SCIENCE INTERNATIONAL ADMINISTRATION LIAISON SERVICE RESEARCH PROVIDERS INSTITUTES** antarctica 1959-2009



SANAP



NDPW



PEIMC

\$MIT AMANDLA DEAT
ANTARCTICA
&
ISLANDS

SANDF

TITAN

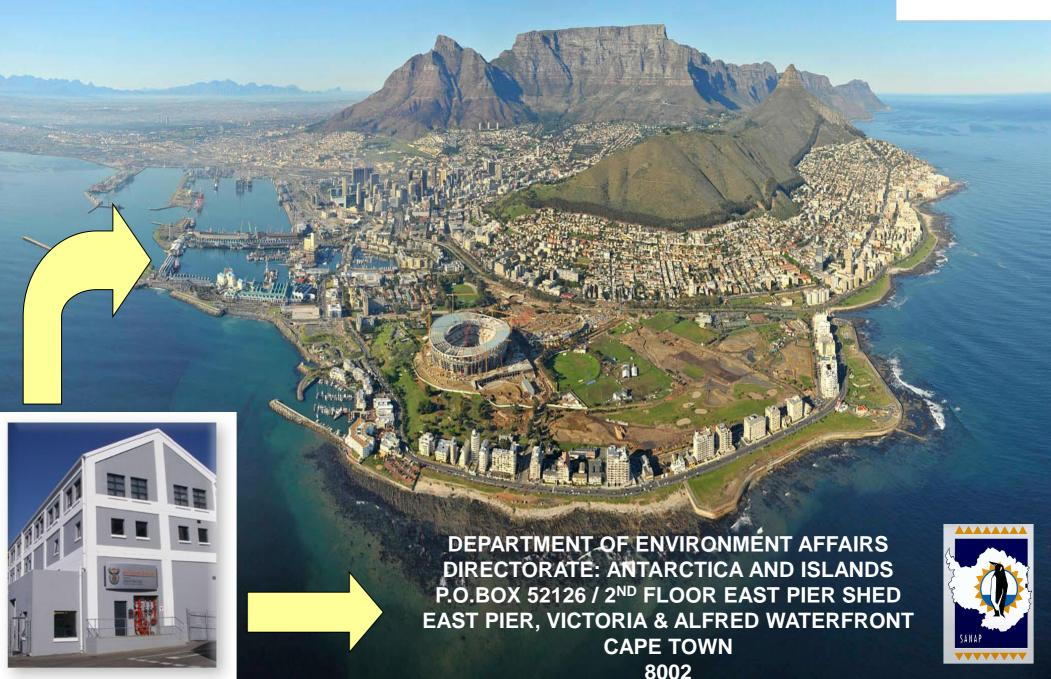
DFA

SAWS




SANAP Head Office



















Gough Island



- Remote
- Wet



- Windy
- British







SANAE IV Base - Antarctica



SANAE IV base

- Since 1997
- 3 prior bases
- Above ground



- 300km/h winds







Communication Systems

New Satellite System
Telephone System
Data

Radios

GPS's









Science



Physical sciences

- SHARE HF Radar
- Aurora
- Cosmic Rays
- Ozone measurements
- Meteorological observations



- Seismograph

- CTBTO









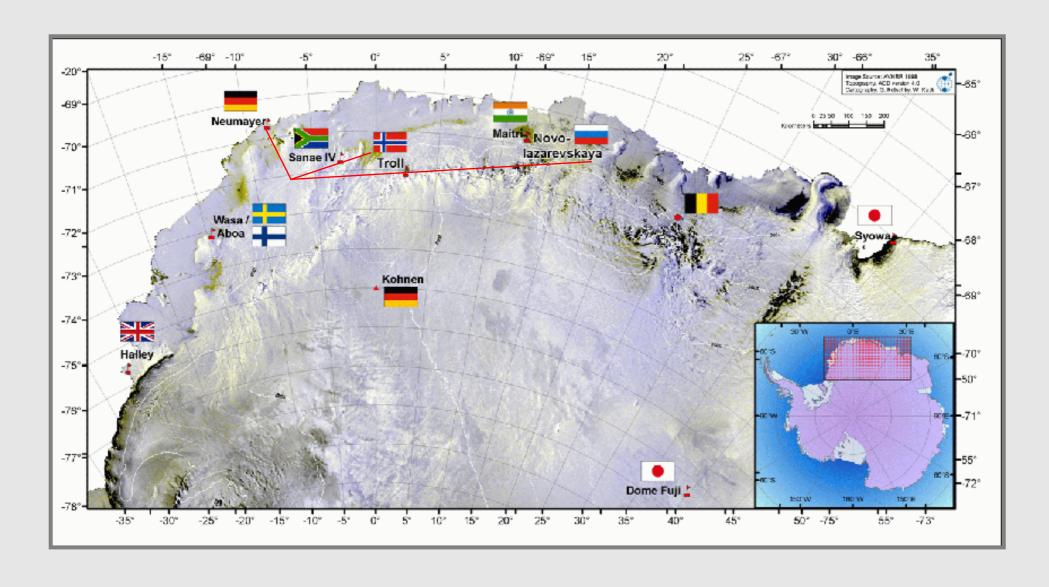
Aurorae





DRONNING MAUD LAND AIR NETWORK











S.A. Agulhas



Research and Supply vessel

Oceanography

Weather

Biology

Physics





SA AGULHAS

- -Range 15 000 nautical miles (± 90 days)
- -Max speed 14 knots
- -Cruising speed 12.5 knots
- -Ice strengthened (Class CI)
- -2 Fast Rescue Boats (semi-rigged
- SOPEP Deoms
 - dispersant
 - pumps
- Fire fighting water/foam
- Passengers 98 (beds)



S.A. AGULHAS









Large Specialised Vehicle Fleet













Bulk fuel storage facility





















