INTERNATIONAL HYDROGRAPHIC ORGANIZATION HYDROGRAPHIC COMMISSION ON ANTARCTICA 9TH MEETING – SIMON'S TOWN, CAPE TOWN, SOUTH AFRICA OCTOBER 12 - 14, 2009.



NATIONAL REPORT PREPARED BY THE CHILEAN NAVY HYDROGRAPHIC AND OCEANOGRAPHIC SERVICE (SHOA)



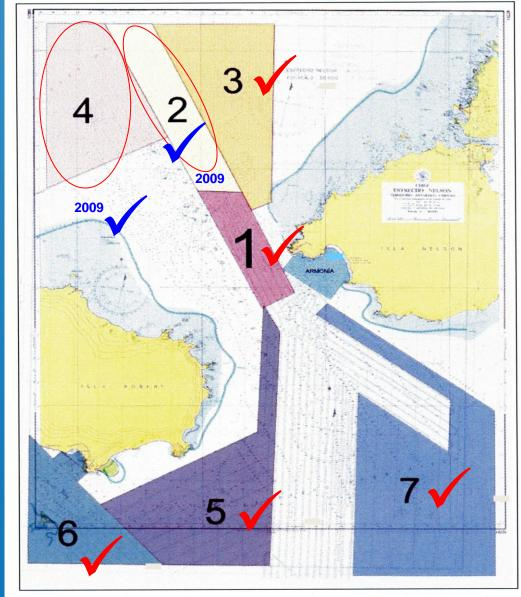




Hydrographic Activities Summer 2009

1. During the summer 2009 SHOA accomplished a hydrographic survey on Nelson Straight area. This activity was the last campaing of four stages planned to complete the data acquisition for publishing SHOA Chart No. 14220 "Estrecho Nelson".

ESTRECHO NELSON CHILEAN CHART 14220










Hydrographic Activities Summer 2009 Field Sheet of SHOA Chart No. 14220 "Estrecho Nelson





CHILEAN NAVY ICE BREAKER "OSCAR VIEL"

<u>Chilean Hydrographic Surveys Vessels</u> <u>used to obtain bathymetry for</u> <u>producing SHOA Chart No. 14220</u> <u>"Estrecho Nelson"</u>

- Ice Breaker "Oscar Viel".
- Auxiliary Fleet Tug "Lautaro".
- All of the surveys were carried out using single beam technology (Knudsen 320 MP and Elac 4300 echo sounder).









CHILEAN NAVY AFT "LAUTARO"



The Chilean Hydro-Cartographic Activity Program for Antarctica for 2010 - 2019.

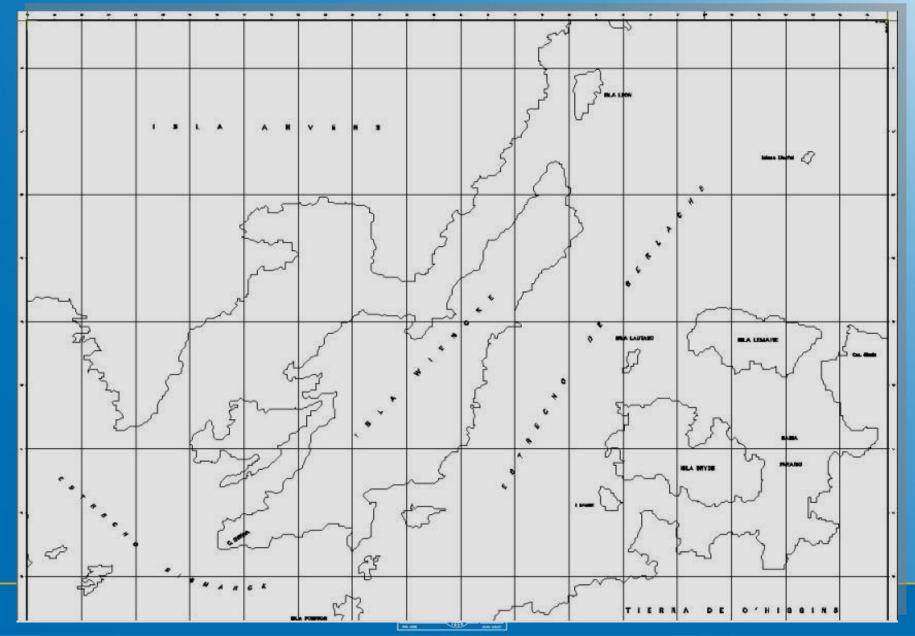
INT Chart No.	Scale	Years of the Suveys
9104	1:50.000	2010 -2011 - 2012
9103	1:50.000	2013 - 2014
9151	1:200.000	2015 - 2016
9157	1:150.000	2017 - 2018 - 2019







During the summer 2010, the first stage of the hydrographic survey areas of the "Gerlache Straight" will be accomplished to obtain the bathymetric data to produce the INT Chart No. 9104 "Gerlache Straight. Usefull to Wednesday".



Nautical Charts and Publications Updates

New Charts & updates

In December 2009 SHOA will release the National Nautical Chart No.14220 "Estrecho Nelson".

During 2009 the following ENC Antarctic INT Charts were updated:

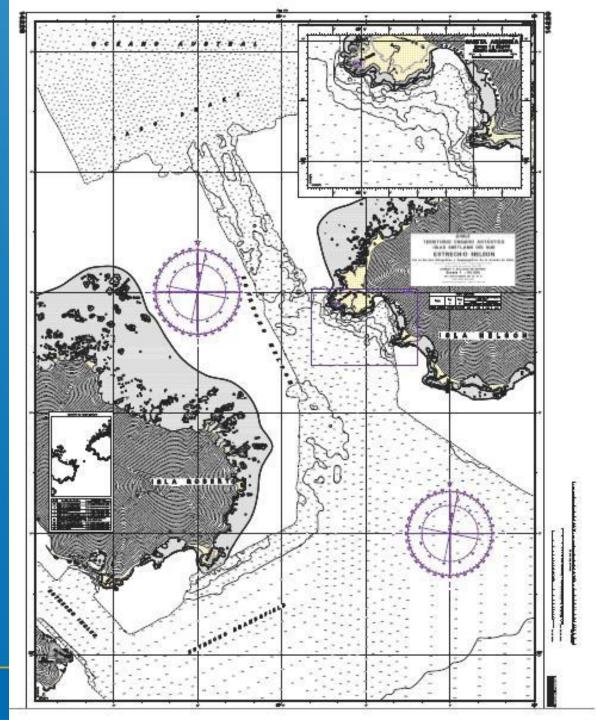
- CL3MA 800 "Rada Covadonga a Isla Trinidad". Second Edition.
- CL5MA 890 "Rada Covadonga y Accesos". Second Edition.







National Nautical Chart No.14220 "Estrecho Nelson".





Nautical Charts and Publications Updates

New Charts & updates

In December 2009 SHOA will release the National Nautical Chart No.14220 "Estrecho Nelson".

During 2009 the following ENC Antarctic INT Charts were updated:

- CL3MA 800 "Rada Covadonga a Isla Trinidad". Second Edition.
- CL5MA 890 "Rada Covadonga y Accesos". Second Edition.

New Publications & updates

SHOA currently is updating Sailing Directions for the Antarctic Territory. "Derrotero Antártico", Vol. VI.

SHOA sent to the BHI the Publication No. 3035 "General Instructions for Pilotage in the Water Ways of the Chilean Antarctic Territory". This publication can be read in both languages (English and Spanish).







S.H.O.A. Pub. 3035

INSTRUCCIONES GENERALES DE PILOTAJE EN LAS AGUAS DEL TERRITORIO CHILENO ANTARTICO

GENERAL INSTRUCTIONS FOR PILOTAGE IN THE WATERWAYS OF THE CHILEAN ANTARCTIC TERRITORY



SERVICIO HIDROGRAFICO Y OCEANOGRAFICO DE LA ARMADA DE CHILE







Capacity Building

Antarctic Training for Graduated Students of the Hydrographic Course Cat. "A".



Graduate Students form the International Hydrography Course Cat "A": Lt Bencomo (Venezuela); Lt Sheets (USA) and Lt Rojas (Guatemala)







Capacity Building

Course for Antartic Waters Operation (AWO)

- Deck Officers performing their duties on board of vessels under Chilean Flag operating in the Antarctic.
- Topics covered: Navigation in ice covered waters, safe operation of vessels, antarctic climate, international legislation and prevention of the environment pollution.
- This course is free (except fligth tickets and accomodations) and it is limited for 21 students.
- 2008 two participants from South Africa attended to the course. Captain Dave Hall and Officer Shelton Samuels, both from the "Agulhas".



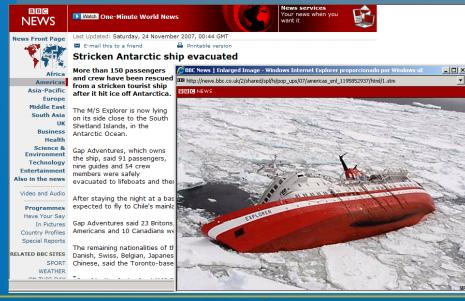




• Chile has an infrastructure in accordance with the assigned area of responsibility IMO NAVAREA XV.

• This area considers the Antarctic sector of the Chilean responsibility. Transmissions are made through Safety NET INMARSAT – "C", according a pre-established schedule.

• Additionally, the "Servicio Meteorológico de la Armada" (Meteorological Service of the navy) broadcasts through Safety Net INMARSAT the navigational warnings about ice edges and plotting of drifting icebergs.









Oceanographic activities

Activities in 2009

- Tide gauge maintenance in the Chilean Antarctic Base "O'Higgins".
- Tide gauge installation in the Chilean Antarctic Base "Prat".
- Tide measurement in "Caleta Armonía", Nelson Straight.

Activities in 2010

- Tide gauge maintenance in the Chilean Antarctic Base "O'Higgins".
- Tide gauge installation in the Chilean Antarctic Base "Prat".
- Tide measurement in Gerlache Straight area for INT Chart No.9104.







The National Committee of the Antarctic Names

- 1. This organization is responsible for the study and collection of the historical background of any geographic name graphically represented in the Chilean Antarctic Cartography.
- 2. 2009 the Committee has been focused on the analysis of the historical information required to assign names for five Chilean land maps that will be published by IGM that cover areas of Bayers Peninsula and Rugged Island.



THE NATIONAL COMMITTEE OF THE ANTARCTIC NAMES







New Multibeam Antarctic Echosounder



CHILEAN NAVY ICE BREAKER "OSCAR VIEL"







New Multibeam Antarctic Echosounder

- In August 2009 the Chilean Navy finished the installation of a new Antarctic Multibeam depth water echo sounder system onboard of the Ice breaker "Oscar Viel".
- The ice breaker "Viel" will begin the Antarctic operations in October 2009.





CHILEAN NAVY ICE BREAKER "OSCAR VIEL"







<u>COMNAP XXI. Annual General Meeting.</u> <u>Punta Arenas, August 03/09.</u>

- Regarding the task defined in the action list No. 8/17, during the last HCA meeting, IHB, UKHO and SHOA participated in the last COMNAP Annual General Meeting carried out in Punta Arenas City, during August 03 - 07.
- In this opportunity the representative of SHOA presented the topic "Practical Initiatives to Improve Hydrographyc and Nautical Cartography in Antarctica".









NATIONAL REPORT PREPARED BY THE CHILEAN NAVY HYDROGRAPHIC AND OCEANOGRAPHIC SERVICE (SHOA)

00,00



8 3 0

THANK YOU / MUCHAS GRACIAS!



