



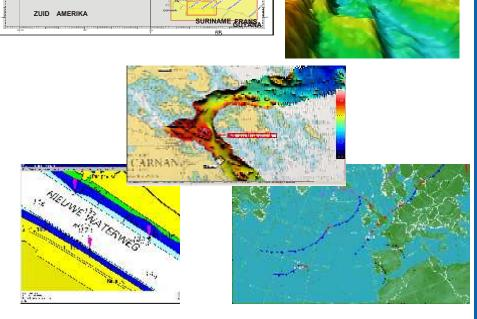


Royal Netherlands Navy





# National report MACHC 12

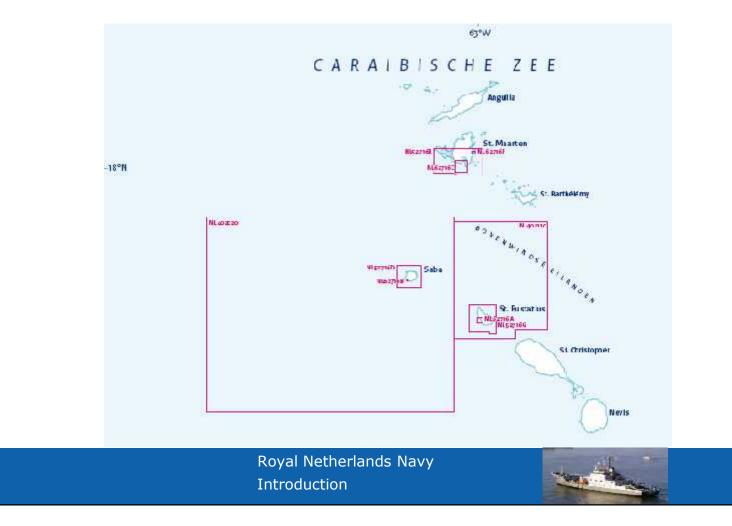




# Highlights: coverage (1)

#### **ENC coverage**

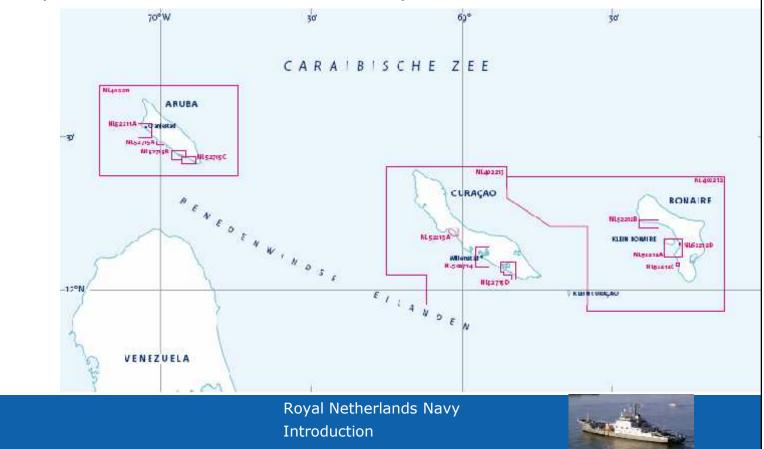
- Windward Islands complete coverage all usage bands

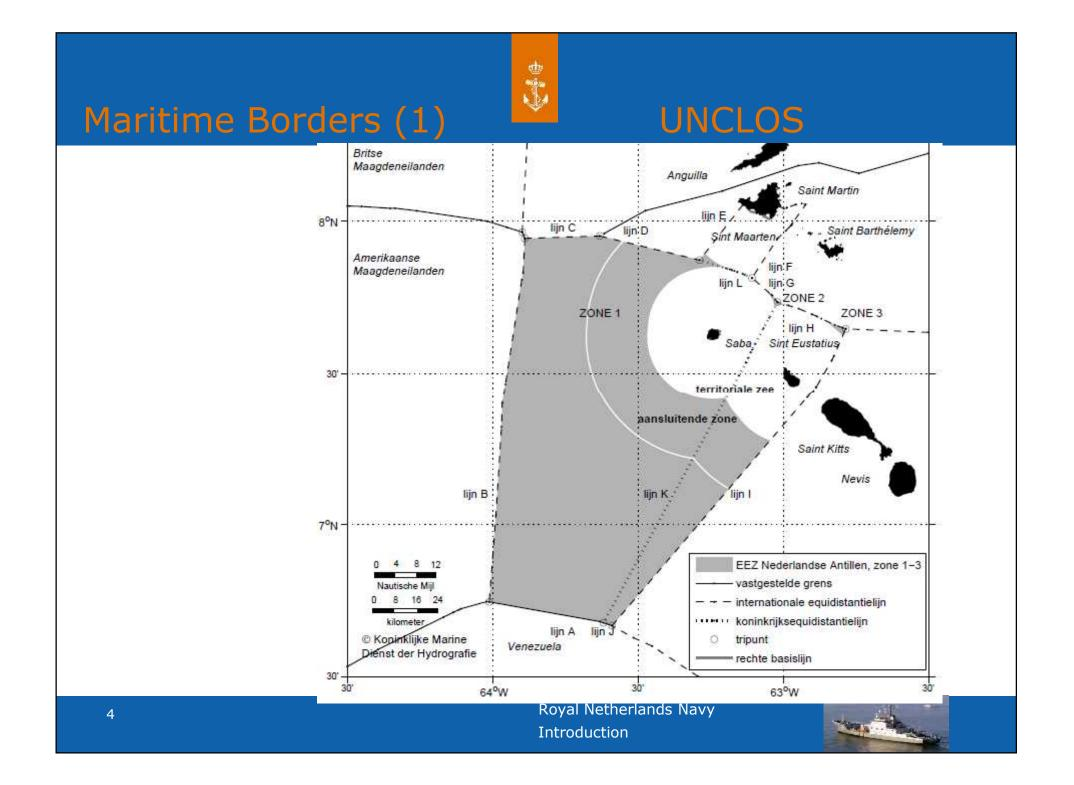


# Highlights: coverage (2)

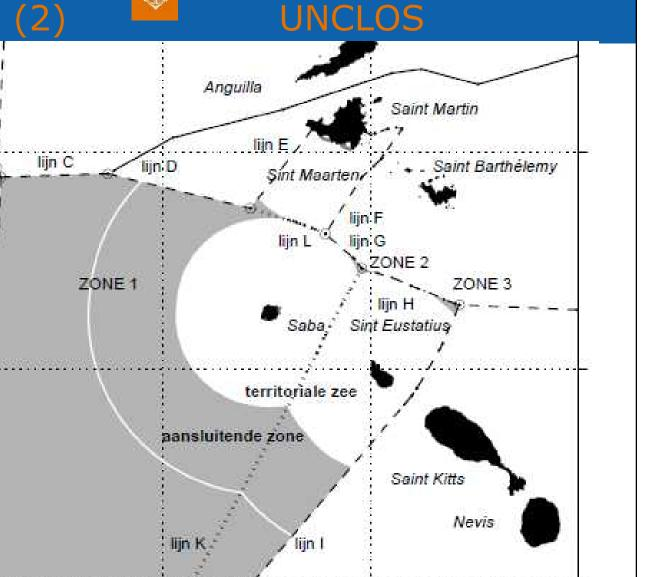
#### **ENC coverage**

- Leeward Islands: coastal and general usage in progress
  - > Cooperation with Venezuela, completion March 2012





#### Maritime Borders (2)




Royal Netherlands Navy Introduction



#### Maritime Borders (3)

#### UNCLOS



## Capacity building (1)

### Offering

- Practical traineeship on board
- Practical support with deployable teams:
  - knowledge
  - equipment MBES, postprocessing
  - Iocal tug boats as platform
- Practical traineeship at the office
- Coproduction program Suriname in nautical charting and hydrography







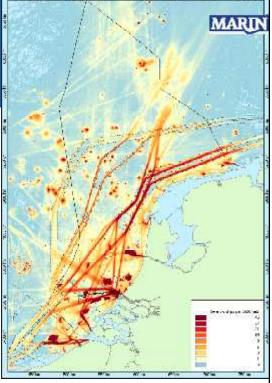


Royal Netherlands Navy Introduction



### Room for improvement

- Risk based resurvey strategy similar to EU North Sea
- Shipping analyses based on AIS monitoring
- Changed constitution of the 6 Islands:
  - From unwritten law to Act on Hydrography
  - closer look at additional needs and developments
  - ➤ need for Netherlands Caribbean geo portal







#### Pressing issues

- Emphasis on formalised technical cooperation (bilaterals):
  - > next steps in close cooperation with Venezuela early 2012
  - > especially exchange of validated source data i.s.o. products
- Lack of 'level playing field' w.r.t. availability of ENCs:
  - competition between End User Service Providers on quantitave ENC availability i.s.o. value added services
- Substantial budget cuts Navy and need for additional financing by the maritime community and stakeholders (15 – 30 %)

Royal Netherlands Navy Introduction



