

KONGSBERG MARITIME

12th MACHC Meeting
5th to 9th December 2011
Basseterre, St. Kitts
By Jan Haug Kristensen
Regional Manager Americas, KM Subsea Sales & Marketing



WORLD CLASS - through people, technology and dedication



Capacity Building in the MACHC Region

- General overview of Kongsberg Maritime AS
- 10th MACHC Meeting in Bridgetown, Barbados (2009)
- 2011 Hydrographic Techinical Seminar in Havana, Cuba (KM & Caris)
- 2011 MACHC Hydrographic Training, Antigua
- 2011 IHO Workshop in Haiti
- Summary and Conclusions


Capacity Building, Technical Cooperation Robert and Survey Demonstration Workshop

at the 10th Meso American Caribbean Hydrographic Commission Meeting









CAPT Bill Fergusson Port of Bridgetown Barbados



E FULL PICTURE

Good Idea Taking advantage of an opportunity...



- Attendance by 25 Regional States and International Organizations
- Substantial commitment of resources by participants



Resource Support



- Kongsberg Equipment and Personnel
 - Kongsberg EM3002 and full installation kit
 - Equipment shipped from Norway to Barbados and return
 - Engineer for installation supervision and lead on survey operations
- CARIS Data Processing and Personnel
 - CARIS HIPS/SIPS and BASE Editor processing software
 - Hydrographer for survey planning and data processing
- Port of Bridgetown Survey Platform
 - Port of Bridgetown provided the Pilot Vessel,
 Carlisle Bay, crew, and fuel for survey operations
 - Survey requirements
- UKHO Background Data
 - Provided latest Raster Navigational Charts of Barbados coastal waters



Substantive Content Kongsberg – Equipment and Survey



- Full installation and integration of EM3002 Multibeam Echosounder (MBES)
- Integration of all equipment used for positioning of bathymetry data
- Calibration of all equipment
- Consideration of environmental constraints
- At Sea Demonstrations
- Survey operations





Substantive Content CARIS – Data processing



 Multibeam bathymetry survey line planning

 High volume data processing using CARIS HIPS/SIPS and

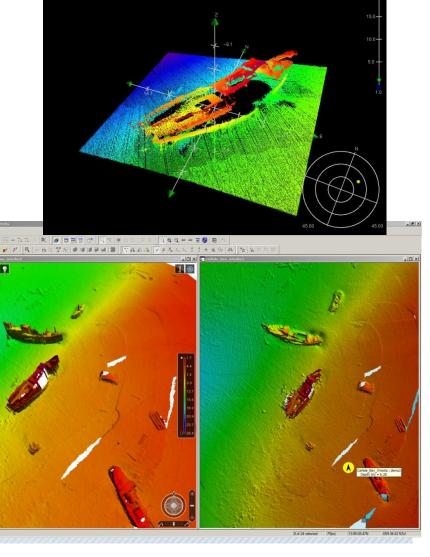
BASE Editor software

Motion Corrections

Water Level Correction

Survey operations

 Provided fully processed data to Port of Bridgetown



The Workshop



- Survey area and lines planned in conjunction with Port of Bridgetown to meet immediate survey requirement
- Prior to the meeting: 1 week of system setup and acceptance testing onboard Pilot vessel
- During the week groups of 2 or 3 attended on board
- Data processing during week, completed and reviewed by last day of meeting → Industry Day
- Bathymetry dataset delivered to port of Bridgetown

Survey Areas along the Barbados

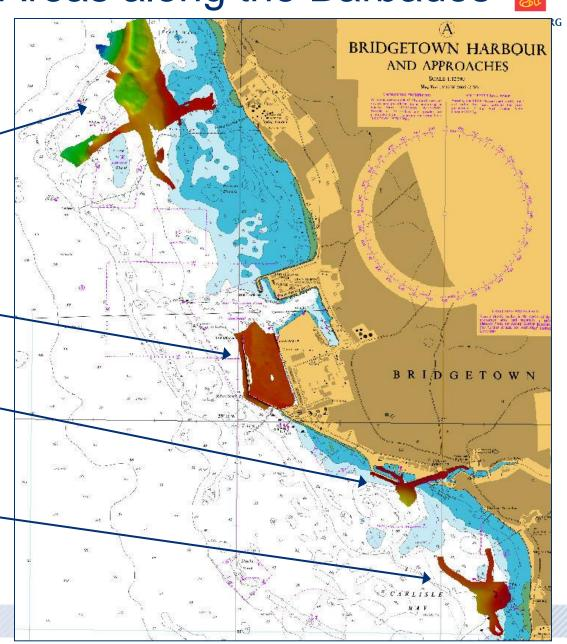
Spring Garden

Coast

Harbour -

Careenage

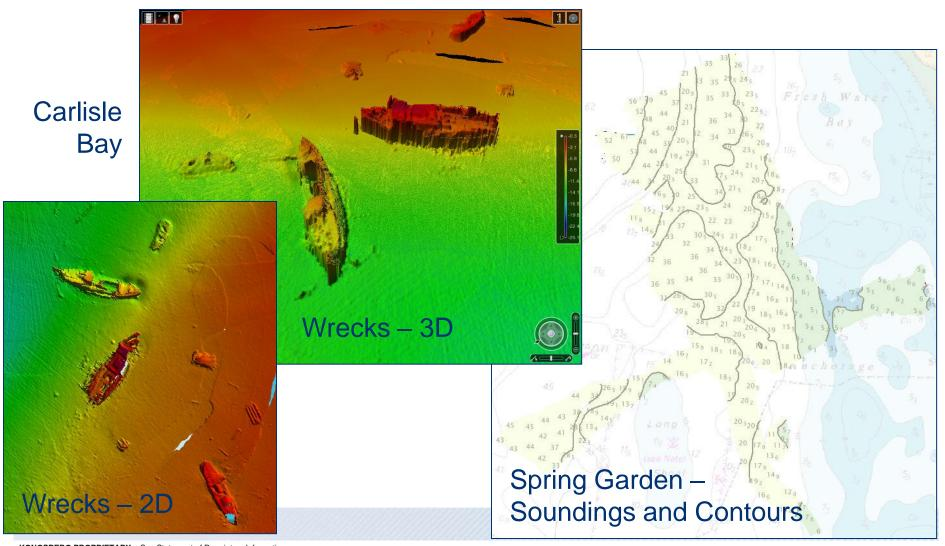
Carlisle Bay



Survey Results - Examples



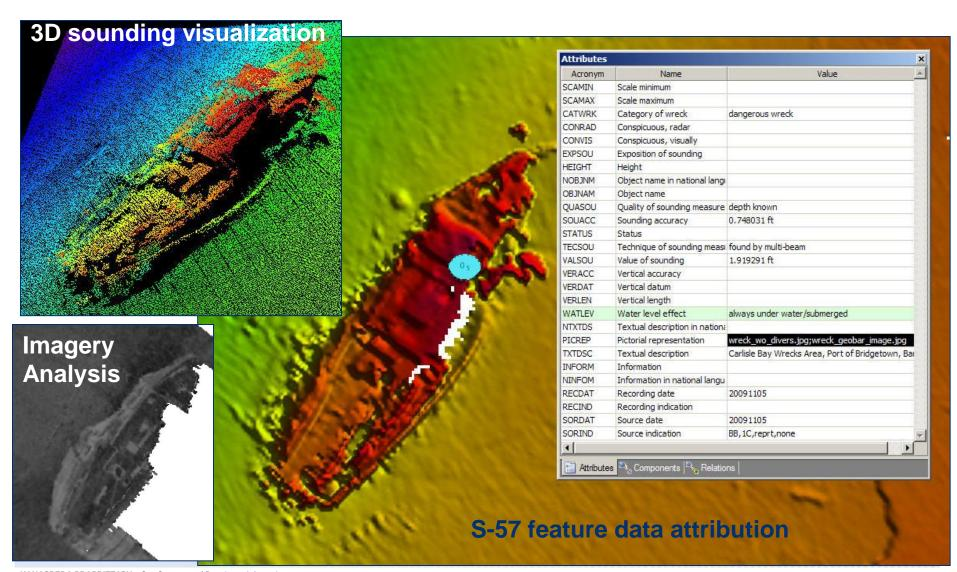
Creation of raster and vector products as deliverables to the Port



Survey Results - Examples



Data analysis



Survey Results - Examples

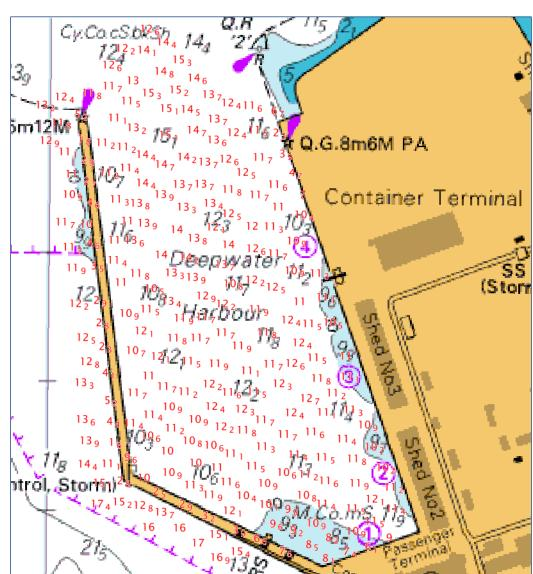


Identification of Bathymetry differences from chart in Spring Garden area Shoal

Recipe for Success



- Good Idea
- Financial and Resource Support
- Substantive Content
- Attendance Support
- Organizational Support
- Industry Support
- Host Commitment

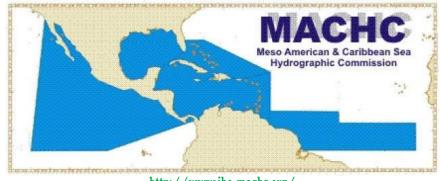


Sponsoring and Supporting Organizations










http://www.iho-machc.org/











Hydrography Type I Project training class in St. John's, Antigua and Barbuda 30 May through 10 June 2011








The IHO Capacity Building Sub Committee (CBSC) and Meso American Caribbean Sea Hydrographic Commission (MACHC) executed a planned Hydrography Type I Project training class in St. John's, Antigua and Barbuda 30 May through 10 June 2011.

The purpose of the Project was to establish hydrographic capacity in the region so that maritime authorities can begin providing necessary products and services to comply with basic requirements for safety of navigation in the area. Attendees to the training class included Barbados, British Virgin Islands, Dominica, El Salvador, Grenada, St Kitts and Nevis, St Lucia, St Vincent and Grenadines, and the host nation Antigua and Barbuda.

The basic course curriculum was developed by the UKHO. Industry participants CARIS, Kongsberg Maritime and Fugro contributed to the successful conduct of the training.

/ 24 / 8-Dec-11 THE FULL PICTURE






Portable, fully integrated EM 3002 MBES survey, system for shallow waters (300 kHz).

Consisting of

- MBES (EM 3002 S)
- Interated dGPS, heading and motion sensor (Seapath 200) (RTK GPS with reference station onshore)
- SVP sensors (AML)
- Mounting arrangement (from KM).

Installation and STW 2 to 3 days.

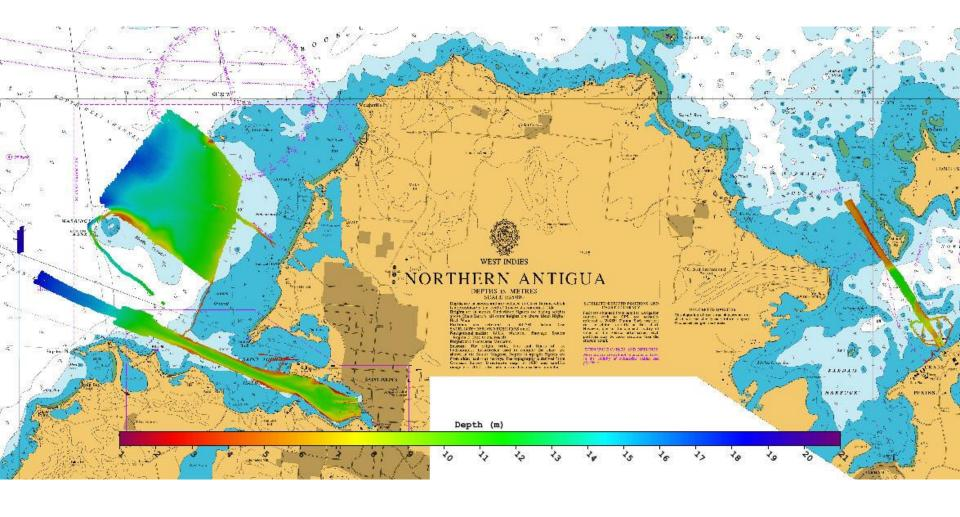
Demob 1 day.

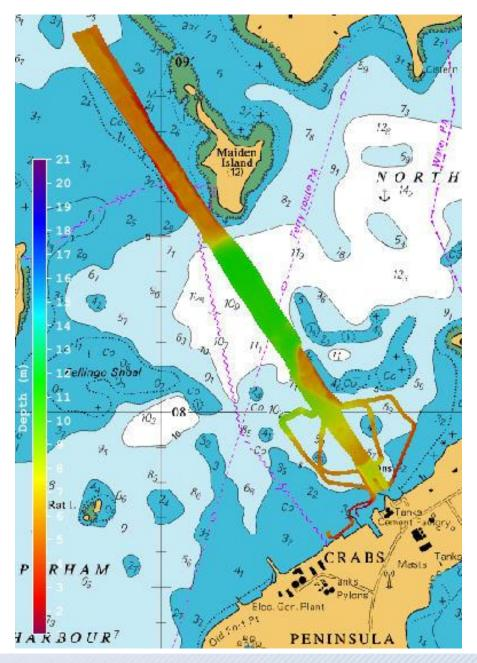




/ 26 / 8-Dec-11 THE FULL PICTURE



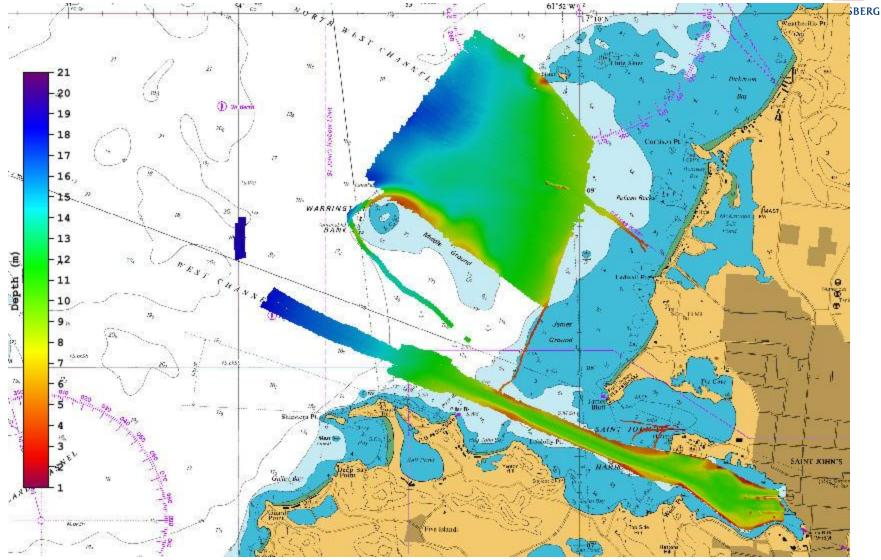






/ 28 / 8-Dec-11 THE FULL PICTURE





IHO Workshop in HAITI September 4th to September 10th 2011









L' ORGANISATION HYDROGRAPHIQUE INTERNATIONALE (OHI) et

L'INSTITUT PAN AMÉRICAIN DE GEOGRAPHIE ET D'HISTOIRE

nent que : Jean-Louis Silencieux

De Service Maritime et de Navigation d'Haiti

a suivi avec succès le stage de formation de Catégorie C OHI intitulé "LEVE HYDROGRAPHIQUE ET INTRODUCTION A LA PRODUCTION DE CARTES MARINES", organisé conjointement par le Bureau Hydrographique International (BHI) et l'Institut Pan Américain de Géographie et d'Histoire (PAIGH), à Port au Prince, Haïti, du 05 au 16 septembre 2011.

Date:

Paul COOPER PAIGH Hydrographic Coordinator Captain Hugo GORZIGLIA IHB Director

Questions?









Thank You for Your Attention!

Kongsberg Maritime

