

INTERNATIONAL HYDROGRAPHIC ORGANIZATION

UNITED STATES OF AMERICA

National Report

20th Meso-American and Caribbean Sea Hydrographic Commission (MACHC) Santo Domingo, Dominican Republic 02 - 06 December 2019



Office of Coast Survey National Oceanographic & Atmospheric Administration http://www.nauticalcharts.noaa.gov



Maritime Safety Office National Geospatial-Intelligence Agency http://msi.nga.mil/NGAPortal/MSI.portal https://www.nga.mil/Pages/Default.aspx



Naval Meteorology and Oceanography Command United States Navy http://www.navmetoccom.navy.mil

https://www.facebook.com/NavalOceanography/

Contents¹

INTERNATIONAL HYDROGRAPHIC ORGANIZATION	1
1. HYDROGRAPHIC OFFICE/SERVICE	3
2. SURVEYS	4
3 NEW CHARTS AND UPDATESFor requests regarding DNC data, please contact: maritime.international@nga.mil	
4 NEW PUBLICATIONS AND UPDATES	13
4.1 New Publications	13
4.2 Updated Publications	13
5 MARITIME SAFETY INFORMATION (MSI)	14
6. C-55	17
7. CAPACITY BUILDING	18
7.1 Offer of and/or Demand for Capacity Building	18
8. OCEANOGRAPHIC ACTIVITIES	21
8.1 General Bathymetric Chart of the Oceans and Seabed 2030	21
9. SPATIAL DATA INFRASTRUCTURE	22
10. INNOVATION	24
11. OTHER ACTIVITIES	25
11.1 MACHC Disaster Response Website Error! Bookmark not defined.	
11.2 NGA Hurricane Dorian Disaster Support	25
11.3 EarthDEM	26
12. CONCLUSION	26
ANNEX A	28
ANNEX B	37

 $^{^{\}rm 1}$ Based on "Structure for National Reports to Regional Hydrographic Commissions." See http://iho.int/mtg_docs/rhc/templates/Struct_NationalReports_Eng.pdf 2

1. HYDROGRAPHIC OFFICE/SERVICE

This National Report provides specific information pertaining to individual products and services of primary interest to the Meso American – Caribbean Sea Hydrographic Commission (MACHC) Region. Five government agencies are responsible for the management of U.S. domestic and international hydrographic products, services, and maintenance.

1.1 Government Agencies with hydrographic responsibilities in the MACHC Region

- 1.1.1 National Oceanic and Atmospheric Administration's (NOAA)² conducts hydrographic surveys and produces nautical charts and related hydrographic information within the nation's Economic Exclusion Zone (EEZ).
- 1.1.2 National Geospatial-Intelligence Agency (NGA)³ provides nautical charts and related hydrographic information and is the mapping and charting authority for the U.S. Department of Defense (DOD) and commercial mariners in areas outside the U.S. where the U.S. is the designated charting authority.
- 1.1.3 The U.S. Navy⁴ conducts oceanographic, bathymetric, and hydrographic surveys worldwide to satisfy DOD and national security requirements.
- 1.1.4 The United States Coast Guard (USCG) provides multifaceted SOLAS support with the responsibility of care and maintenance of maritime aids to navigation used for nautical charting, publishing Local Notice to Marines for hazard avoidance, search and rescue, and security in the MACHC Region. Coast Guard Districts 7 and 8 serve the US portion within the MACHC⁵
- 1.1.5 The U.S. Army Corps of Engineers, is responsible for hydrographic surveys in designated federal waterways and inland rivers, and produces U.S. inland ENCs (IENCs).

For more information on NOAA, NGA, and NAVY hydrographic activities, see IHO Publication 5.

- a) Description: [General description, including updates for the IHO Yearbook e.g. reorganization]
- b) Submitted by: NOAA <u>Jonathan.Justi@noaa.gov</u>; NAVY matthew.borbash@navy.mill; and NGA <u>James.E.Rogers@nga.mil</u>.

-

² Primarily the Office of Coast Survey

³ Primarily Source Operations and Management Directorate, Foundation Group, Maritime Safety Office (MSO).

⁴ Primarily, Commander, Naval Meteorology and Oceanography Command (COMNAVMETOCCOM) and the Hydrographer of the Navy

⁵ www.atlanticarea.uscg.mil/Our-Organization/District-7/ and https://www.atlanticarea.uscg.mil/Our-Organization/District-8/

1.2 United States Strategies for the MACHC Region

The U.S. envisions a stable Meso American – Caribbean Sea area free of conflict, where nations act responsibly in a spirit of trust and cooperation. We have implemented a strategic approach in this region, outlined by a national strategy that focuses on three lines of effort: advance U.S. security interest, pursue responsible regional stewardship, and strengthen international cooperation.

1.3 United States Open Data Policy – Managing Information as an Asset

Access to data and services, usable to the public, can help fuel entrepreneurship, innovation, and scientific discovery – all of which improve lives and contribute significantly to job creation⁶ - is the foundation of the <u>U.S. Open data policy</u>. With the exception of some data collected and/or obtained by the U.S. Navy through bilateral agreements, the open data policy has led to the public availability of most hydrographic data, products, and services produced by U.S. Hydrographic Offices (HO's) for data downloads at no cost. Further information on U.S. Navy collected data is provided in Section 2.2, below.

Much of this open data information is available on the NOAA and NGA websites.⁷ Additionally, NOAA makes ENC data available for use in GIS applications via their ENC direct to GIS website.⁸ NGA also makes data available to support crisis events and various initiatives.⁹

2. SURVEYS

2.1 Surveys in U.S. Waters

NOAA provides nautical charts and related hydrographic information for the safe and efficient navigation of maritime commerce as well as providing basic data for engineering, scientific, and other commercial and industrial activities within the nation's 3.4 million square nautical mile EEZ (<u>US EEZ</u>) and along its 95,000 miles of shoreline.

NOAA is in the process of re-defining how hydrographic survey plans are generated and how survey priorities are identified in federal waters. NOAA hydrographic in-house field units or external contractors then conduct surveys to meet these priorities. Data acquired from these surveys must meet the NOS Hydrographic Surveys Specifications and Deliverables¹⁰, in compliance with the NOS data specification guide which is updated annually.

The main component of the new hydrographic survey priorities method is the hydrographic health model. The hydrographic health model is based on the idea of navigational risk. Navigational risk is the product of the likelihood of

⁶ Open Data Policy-Managing Information as an Asset. (2013). Retrieved from https://www.whitehouse.gov/sites/whitehouse.gov/files/omb/memoranda/2013/m-13-13.pdf

⁷ NOAA & NGA websites: https://nauticalcharts.noaa.gov/index.html & https://msi.nga.mil/NGAPortal/MSI.portal?_nfpb=true&_st=&_pageLabel=msi_faq_page

⁸ NOAA ENC direct to GIS: https://nauticalcharts.noaa.gov/data/gis-data-and-services.html#enc-direct-to-gis

⁹ NGA Crisis Support website: https://nga.maps.arcgis.com/home/index.html

¹⁰ Current version is 2019, https://nauticalcharts.noaa.gov/publications/docs/standards-and-requirements/specs/hssd-2019.pdf

an adverse event and the consequence of that event occurring. The model incorporates likelihood parameters such as traffic density, known hazards to navigation, and reported ship groundings to estimate the likelihood of an adverse event. To estimate the consequence of an adverse event, the model incorporates parameters such as proximity to search and rescue stations, proximity to reefs or marine sanctuaries. The model also considers the necessary quality of data to support modern traffic relative to what is currently available, explicitly recognizing that the seafloor changes over time. Seafloor changeability takes into account the frequency of storms, current speed, and accumulation of marine debris, where the quality of data in highly changeable areas decreases faster than the quality of data in less changeable areas. Using historic knowledge of seafloor changeability, the model can also approximate the future quality of survey data and assess how often an area needs resurveying.

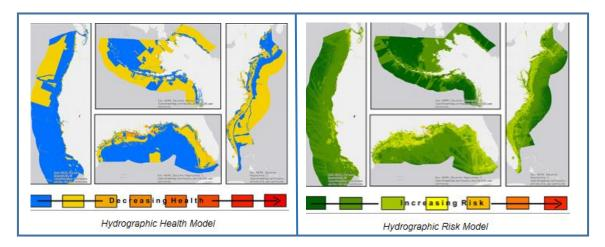


Figure 2.1: Hydrographic Health and Risk Conceptualization

The results of this model are available online in a geographic information system (GIS) interface and summarized in an annual report made available on the internet in FY20. Current information about the model and survey prioritization can be found at: https://nauticalcharts.noaa.gov/publications/national-hydrographic-survey-priorities.html.

A statutory mandate authorizes NOAA to provide nautical charts and related hydrographic information for the safe and efficient navigation of maritime commerce as well as providing basic data for engineering, scientific, and other commercial and industrial activities within the nation's 3.4 million square nautical mile EEZ.

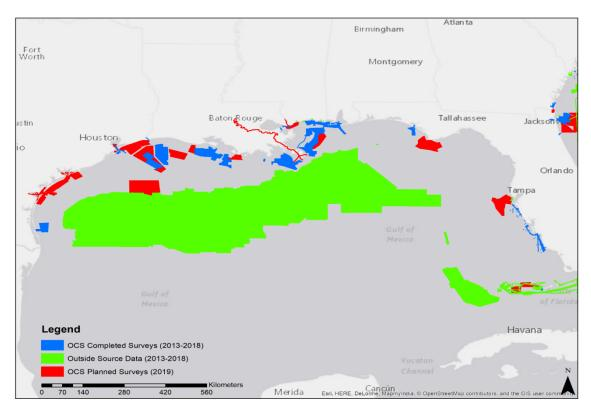


Fig 2.2: Hydrographic surveys conducted by NOAA's Office of Coast Survey between 2013-2019, planned for 2020 and external source data that was evaluated and applied to the charts in the Gulf of Mexico.

Planned surveys will be a combination of either 200% side scan sonar/object detection multibeam coverage in regions of critical under keel clearance, or 100% side scan sonar / complete coverage multibeam surveys where there is a relaxed requirement for feature detection. These plans do not reflect emerging storm response work.

2.2 Surveys outside U.S. Waters

The U.S. Navy conducts hydrographic surveys outside the United States in international waters and in territorial waters of partner nations, through diplomatic channels and international agreements. These survey operations enhance maritime commerce and security and support relationship and capacity building initiatives. In 2019, combined hydrographic surveys were conducted in Colombia, Belize, and Brazil to improve safety of navigation information. Current proposed or planned hydrographic surveys for 2020 are in Colombia, Ecuador, and Honduras.

By U.S. Navy, Commander, Naval Meteorology and Oceanography Command (COMNAVMETOCCOM) Instruction 5510.1, "Disclosure of Information to Foreign Governments and International Organizations", it is policy to treat all data collected through bi-lateral agreements as restricted from public release. Accordingly, the Hydrographic Service or Port Authority of the respective country is the appropriate point of contact for inquiries or requests for data regarding any of these surveys.

2.3 U.S Hydrographic Survey Platforms

National Oceanic and Atmospheric Administration (NOAA)

NOAA survey platforms include six 28-foot survey boats, a research vessel, a LIDAR-capable aircraft, and private contractors and the following ships: NOAA Ship Fairweather, NOAA Ship Rainier, NOAA Ship Thomas Jefferson, and NOAA Ship Ferdinand R. Hassler.

Additional information on NOAA's hydrographic vessels can be found online at: https://nauticalcharts.noaa.gov/about/survey-vessels.html

U.S. Navy

The Naval Oceanographic Office (NAVOCEANO), a subordinate command of COMNAVMETOCCOM, currently employs six Pathfinder Class 100-meter multi-purpose survey ships to conduct oceanographic, bathymetric, and hydrographic surveys in deep-ocean and coastal waters. Each ship carries two 10-meter hydrographic survey launches (HSLs).

NAVOCEANO also maintains the Airborne Coastal Survey (ACS) capability with the Optech, Inc., "Coastal Zone Mapping and Imaging" LIDAR (CZMIL) system. A Basler BT-67, a refurbished DC-3, serves as the airborne system that carries the CZMIL system. NAVOCEANO's subordinate command, Fleet Survey Team (FST), employs various survey vehicles for survey including two 9 meter Workskiff with amidships transducer moon pools; four Teledyne Z-Boat 1800 Unmanned Surface Vessels (USV) equipped with multi-beam; two Iver3 580 Unmanned Underwater Vehicles fixed with Bathymetric Interferometric Side Scan Sonar; and rapid littoral survey vehicles (RLSVs) (personal water craft fitted with a single beam echo sounder and side scan sonar). C-130 aircraft provide rapid deployment transportation capability for all FST craft. FST also maintains a year-round stand by "Fly-Away Team" consisting of four personnel and survey gear to outfit boats of opportunity. This capability enhances standard Navy survey requirements and provides capacity to maintain navigable approach corridors in support of humanitarian aid and disaster relief.

3 NEW CHARTS AND UPDATES

3.1 National Charting Plan (NCP)

On November 1, 2017, NOAA released the National Charting Plan, a strategy to improve NOAA nautical chart coverage, products, and distribution. It describes the evolving state of marine navigation and nautical chart production, and outlines actions that will provide the customer with a suite of products that are more useful, up-to-date, and safer for navigation. It is not a plan for the maintenance of individual charts, but a strategy to improve all charts.

NOAA has started to rescheme its suite of 1266 ENCs into a regular gridded set of rectangular cells. The current ENC scheme is based on the extents of the paper nautical charts from which ENCs were originally digitized. Rescheming will replace this puzzle-piece layout with a rectangular grid of ENCs, often providing larger scale, more detailed

coverage than the existing paper charts. The final product suite is expected to exceed 9,000 ENCs. The current status of the creation of the new gridded ENC product layout is available online at:

 $\frac{https://noaa.maps.arcgis.com/apps/webappviewer/index.html?id=ab6ad790}{ac3f411f8ef96cb26d0c4868}$

In early 2019, NOAA produced 13 new ENCs based on the gridded chart scheme described within the National Charting Plan.



Fig 3.1: Re-scheme ENC coverage, 13 new cells of Etolin Strait

NOAA is currently re-scheming portions of New York Harbor. The rescheme effort aims to standardize cell size and scales using a gridded framework.

3.2 Electronic Navigational Chart (ENC)

The NOAA currently maintains 1,245 ENCs in U.S. domestic waters and 209 (figure 3.2) in waters within the MACHC region.



Figure 3.2: Existing 209 ENC's (U.S. MACHC 2019)

NGA produces ENCs in areas where the U.S. functions as the Prime Charting Authority (PCA) outside U.S. domestic waters. These ENCs are maintained by NGA with new source information from the U.S., and our foreign partners as it becomes available. NGA is working to expand its ENC Portfolio within the MACHC Region in areas where the U.S. acts as the PCA.

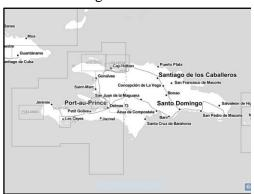




Figure 3.3: NGA ENCs (U.S. MACHC 2019)

The table below shows the listing of NGA cells available in the MACHC Region.

NGA Cells				
Cell Name	Title	Posted		
US409860	Approach to Panama Canal – North, Panama	12/20/2018		
US409890	Punta Rincon to Isla Tupile, Panama	02/15/2018		
US410840	Approaches to Les Cayes and Aquin, Haiti	03/04/2015		
US410865	Navassa Island (US) to Cap Tiburon, Haiti	04/04/2019		
US410880	Approach to Port-Au-Prince, Haiti	08/14/2018		
US410915	Canal De La Tortue, Haiti	08/30/2018		
US410930	Approaches to Cap-Haitien and Bahia de Monte Cristi, Haiti	11/21/2018		
US509860	Panama Canal Northern End, Panama	Cancelled		
US509890	Golfo De San Blas, Panama	07/22/2015		
US510820	Jacmel, Haiti	09/12/2014		
US510830	Aquin, Haiti	03/04/2015		
US510840	Les Cayes, Haiti	03/19/2019		
US510860	Miragoane, Haiti	08/30/2018		
US510870	Petit Goave, Haiti	08/30/2018		
US510880	Port-Au-Prince, Haiti	08/14/2018		
US510885	Baie de Saint-Marc, Haiti	09/12/2014		
US510890	LaFiteau, Haiti	08/30/2018		
US510910	Gonaives, Haiti	09/12/2014		
US510918	Mole Saint Nicolas, Haiti	08/30/2018		
US510920	Port de Paix, Haiti	08/30/2018		
US510922	Rada De La Basse Terre, Haiti	08/30/2018		
US510925	Baie de L'Acul, Haiti	08/30/2018		
US510930	Cap-Haitien, Haiti	11/28/2015		
US515390	Panama Canal, Panama	Cancelled		
US515410	Panama Canal Southern End, Panama	02/06/2019		
US3HTI01	Haiti Coast	06/20/2019		
US511050	Las Calderas, Dominican Republic	Completed		

US510970	Monte Cristi, Dominican Republic	Completed
US510960	Pepillo Salcedo, Dominican Republic	08/30/2018
US510121	Cay Sal, Bahamas	05/31/2018

U.S. ENCs are available as free downloads from the internet. Mariners who wish to download NOAA ENCs directly and use the data to fuel ECDIS or ECS may do so. The ENCs, including newly created NGA ENCs, are distributed directly from the following:

- i. NOAA website at: https://nauticalcharts.noaa.gov/charts/noaa-enc.html.
- ii. International Center for ENC's Distributors at: http://www.ic-enc.org/Distribution.html.
- iii. PRIMAR Distributors at: https://www.primar.org/home

ENC Band	1	2	3	4	5	6
Number of U.S. ENCs existing in MACHC Region (NOAA)	3	5	14	62	119	5
Number of U.S. ENCs existing in MACHC Region (NGA)	0	0	1	7	22	0

3.4 Raster Navigational Charts (RNC) & Electronic Navigational Charts (ENC) Distribution

NOAA provides nautical products, services, and web deliveries of digital versions of most data, which are available free to the public.

For access to survey data:

https://nauticalcharts.noaa.gov/data/hydrographic-survey-data.html

For access to RNC Charts:

https://nauticalcharts.noaa.gov/charts/noaa-raster-charts.html

For access to ENC Charts:

https://nauticalcharts.noaa.gov/charts/noaa-enc.html

For access to the Coast Pilot:

https://nauticalcharts.noaa.gov/publications/coast-pilot/index.html

NOAA produces 184 RNC charts and 209 ENC charts in the domestic waters within the MACHC region. As of April 2014, NOAA no longer produces lithographic paper charts with traditional print cycles for new editions. All paper charts are updated weekly and available for download as Print-on-Demand (POD) products, or in paper form from one of 17 NOAA-certified chart-printing agents. (See Annex A for NOAA certified chart printing agents).U.S. ENCs are available as free downloads from the internet. Mariners wishing to download NOAA ENCs directly and use the data to fuel ECDIS or ECS may do so. ENCs, including newly created NGA ENCs, are distributed directly from NOAA at www.nauticalcharts.noaa.gov., as well as through the International Center for ENC's Distributors, http://www.ic-enc.org/Distribution.html.

DNC is maintained with new source information from the U.S. and foreign primary charting authorities. The DNC product is Limited Distribution and are not available for public sale or download except for those that are within U.S. territorial waters or in areas where source data restrictions allow them to be

released. However, DNC data can be shared with host nations for coverage in their territorial waters through formal bilateral exchange agreements. For requests regarding DNC data, please contact: maritime.international@nga.mil

3.5 Raster Navigational Charts (RNC) and Paper Charts

The NOAA RNC® are geo-referenced, digital images of NOAA navigational charts. Because the images are geo-referenced, the end user can display a vessel's position on the chart image if a computer-based navigation system is connected to a global positioning system (GPS). RNCs, developed under the IHO S-61 product specification, are unique to NOAA. NGA does not produce RNCs.

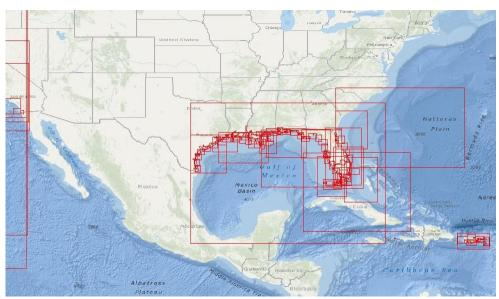


Figure 3.4: NOAA MACHC RNC

Shown above is a graphic of the MACHC region RNC coverage. A detailed catalog can be downloaded at:

 $\underline{http://charts.noaa.gov/ChartCatalog/webimages/pdf/GulfCoastCatalog.pdf}$

U.S. RNCs are downloadable from a list at

http://www.charts.noaa.gov/RNCs/RNCs.shtml or through the Coast Survey's Nautical Products Catalog at:

http://www.charts.noaa.gov/InteractiveCatalog/nrnc.shtml

3.6 International (INT) Charts

NOAA and NGA share INT chart responsibility within the MACHC region. The U.S. is responsible for 12 international series charts in the MACHC, ranging in scales between 1:300,000 to 1:2,750,000.

INT No.	Nat No.	Producing Agency	Title	Edition Date
401	401	NGA	Gulf of Mexico	1991
811	503	NGA	Mexico to Ecuador	1996
4015	11004	NOAA	Mississippi River to Rio Grande	2014
4016	11006	NOAA	Gulf Coast - Key West to Mississippi River	2013

4017	11013	NOAA	Straits of Florida	2012
4021	26025	NGA	Eastern Cuba to Puerto Rico	FY2020
4145	11300	NOAA	Galveston to Rio Grande	2018
4146	11340	NOAA	Mississippi River to Galveston	2017
4147	11360	NOAA	Cape St. George to Mississippi Passes	2010
4148	11420	NOAA	Havana to Tampa Bay	2018
4149	11549	NOAA	Straits of Florida Eastern Part	2017
4178	25640	NOAA	Puerto Rico and Virgin Islands	2013

NGA produces 566 paper charts for the MACHC region in their Region 1 & Region 2 portfolios. Most of these charts are not available via public sale but can be requested by bilateral partners via bilateral agreements. The only charts that NGA distributes to the public are those where NGA serves as the primary charting authority. These charts are in areas where the U.S. conducts the surveys, compiles and issues charts, and there is no fully functioning national authority or NGA has specific authority (e.g. Trust Territory of the Pacific).

Chart	Chart Title	Edition Date	Distributio n
26128	Kingston Harbor, Jamaica	July 2018	LIM DIS
24375	Approaches to Suriname River, Suriname	August 2018	LIM DIS
24376	Paramaribo, Suriname	August 2018	LIM DIS
27105	Bahia de Cabanas, Cuba	August 2018	LIM DIS
24400	East Coast of Trinidad Including Tobago, Trinidad and Tobago	October 2018	LIM DIS
27090	Bahia de Matanzas, Cuba	October 2018	LIM DIS
27005	Key West to San Juan	February 2019	
27083	Bahia del Mariel, Cuba	February 2019	LIM DIS
21602	Panama Canal – Gaillard Cut, Panama	October 2019	LIM DIS
21604	Panama Canal – South Gatun Lake, Panama	October 2019	LIM DIS
21606	Panama Canal – North Gatun Lake, Panama	October 2019	LIM DIS
22575	Northern Antigua, Antigua and Barbuda	August 2019	LIM DIS
26224	Bahia de Santiago de Cuba, Cuba	In Work	LIM DIS

3.7 Other Charts

Digital Nautical Chart (DNC)

The U.S. produces many DNCs in MACHC waters. The DNC, produced by the National Geospatial-Intelligence Agency (NGA), is an unclassified, vector-based, digital database containing maritime significant features essential for safe marine navigation. The DNC uses the Vector Product Format, which is a NATO standard for digital military map and chart data.

Additional details can be located at http://msi.nga.mil/NGAPortal/DNC.portal.

DNC consists of libraries in a variety of scales for complete worldwide coverage. MACHC data is included in DNC regions 13, 14, 15, and 16. See coverage below.

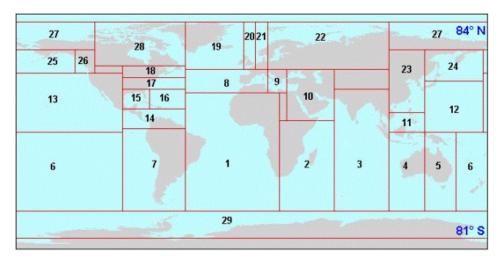


Figure 3.5: DNC Worldwide Coverage

4 NEW PUBLICATIONS AND UPDATES

4.1 New Publications

None for comment.

4.2 Updated Publications

The American Practical Navigator, first published in 1802 describes in detail the principles and factors of navigation, including piloting, electronic navigation, celestial navigation, mathematics, safety, oceanography and meteorology. It also contains various tables used in typical navigational calculations and solutions, including the formulas used to derive the tabular data. The 2019 edition of the American Practical Navigator consists of a two-volume format, which can be downloaded as complete PDF documents from the following website: https://msi.nga.mil/Publications/APN

- The **United States Coast Pilot** consists of a series of nine regionally-focused nautical books that cover a variety of useful information important to navigators for coastal and intra-coastal waters and the U.S. Great Lakes. *Coast Pilots 4, 5,* and 7 provide information for the MACHC region. U.S. Coast Pilots, updated on a weekly basis, can be downloaded at: https://nauticalcharts.noaa.gov/publications/coast-pilot/index.html
- NGA Sailing Directions consist of useful information important to navigators of coastal waters. Information for the MACHC region is contained in following Publications:

Publication	Edition Date
Sailing Directions 120 – Pacific Ocean and Southeast Asia (Planning)	2018 Edition
Sailing Directions 140 – North Atlantic Ocean and Adjacent Seas (Planning)	2019 Edition
Sailing Directions 124 – East Coast of South America (Enroute)	2017 Edition

Sailing Directions 147 – Caribbean Vol. 1 (Enroute)	2018 Edition
Sailing Directions 148 – Caribbean Vol. 2 (Enroute)	2017 Edition
Sailing Directions 153 – West Coast of Mexico and South America (Enroute)	2017 Edition

Digital updates can be downloaded from NGA at: http://msi.nga.mil/.

- World Port Index (Pub150) is a publication maintained by NGA. It contains the location and physical characteristics as well as the facilities and services offered by major ports and terminals worldwide. Digital updates are available to the public and posted at the NGA Maritime Safety website, at: https://msi.nga.mil/Publications/WPI.
- The NGA List of Lights and their digital updates are available to the public and posted at the NGA Maritime Safety website, at: https://msi.nga.mil/Publications/NGALOL.

Two (2) volumes of List of Lights cover the MACHC region:

Publication	Edition Date
List of Lights Pub. 110 (Greenland, E. Coast N & S America and W. Indies, excluding USA)	2019 Edition
List of Lights Pub. 111 (W. Coast N & S America (excluding USA), Australia, Tasmania, NZ, and Islands in the N/S Pacific Ocean	2019 Edition

• The NGA **Radio Aids and Fog Signals (Pub 117)** and their digital updates are available to the public and posted on the NGA Maritime Safety website at: https://msi.nga.mil/Publications/RNA.

4.3 Means of Delivery

- All the publications are available digitally in PDF format from the NGA website at: https://msi.nga.mil/Publications.
- Users can enroll in a Publication Updates Subscription Service to receive email notifications of nautical publication updates and new editions.
- Additionally, NGA publications can be ordered from commercial vendors found on the NGA website at: https://msi.nga.mil/Products.

5 MARITIME SAFETY INFORMATION (MSI)

5.1 Existing infrastructure for transmission

Maritime Safety Information (MSI) is navigational and meteorological warnings, meteorological forecasts and other urgent safety-related messages

broadcast to ships in accordance with the International Convention for the Safety of Life at Sea, 1974, as amended. NGA monitors NAVAREA IV and XII Warnings via Inmarsat antennas located in Springfield, Virginia (primary) and St. Louis, Missouri (back up). NGA promulgates warnings via Inmarsat's SafetyNET II service. USCG promulgates coastal warnings for the United States via NAVTEX. There are 11 NAVTEX stations, five on the West Coast and six on the East Coast. All NAVTEX stations except Puerto Rico are remotely controlled via USCG Communications Command in Norfolk, Virginia

Another component of MSI is the U.S. Notice to Mariners, which provides timely information for the correction of all U.S. Government navigation charts and publications from a wide variety of sources, both foreign and domestic. Information published in Notice to Mariners provides for the correction of unclassified nautical charts, the unclassified NGA/DLA Catalog of Hydrographic Products, United States Coast Pilots, NGA List of Lights, U.S. Coast Guard (USCG) Light Lists, and other related nautical publications produced by NGA, NOAA, and the USCG.

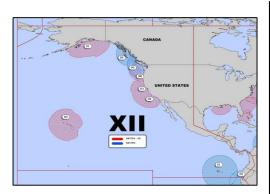
5.2 Notice to Mariners

The U.S. Coast Guard issues Local Notices to Mariners for NOAA charts, while NGA issues Notices to Mariners for NGA charts in the MACHC region.

Local Notice to Mariners are updated weekly and available for download in several formats. U.S. Coast Guard Districts 7 and 8 are responsible for publishing Notice to Mariners in the MACHC Region, which are available at www.atlanticarea.uscg.mil/Our-Organization/District-7/ and https://www.atlanticarea.uscg.mil/Our-Organization/District-8/, respectively.

The U.S. Notice to Mariners are posted at the NGA Maritime Safety website at https://msi.nga.mil/NTM.

5.3 Navigation Warnings



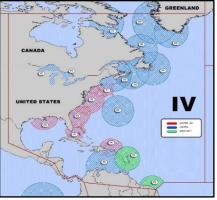


Figure 5.1 NAVAREA IV and XII. U.S. NAVTEX Stations in red, non-U.S. in blue, SafetyNET Coastal warnings in green.

As the NAVAREA IV and XII Coordinator, NGA issues the navigational warnings for these areas and uploads to https://msi.nga.mil/ daily. NGA requests the assistance of all member states within these two NAVAREA regions to relay pertinent maritime safety information for promulgation to <a href="mayer-navage-nava

The NAVAREA coordinator is the authority charged with coordinating, collating and issuing navigational warnings for a designated NAVAREA within the IMO/IHO World-Wide Navigational Warning Service (WWNWS) (see figure below).

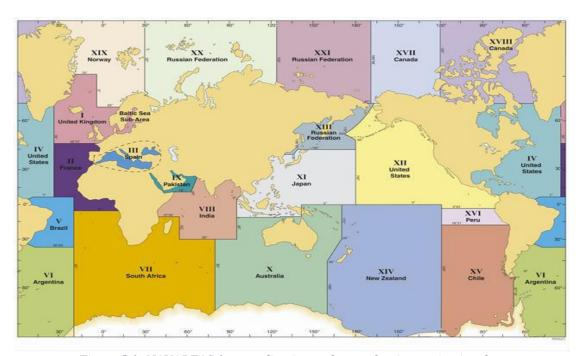


Figure 5.1: NAVAREAS for coordinating and promulgating navigational warnings under the World-Wide Navigational Warning Service

Statistics on work of the National Coordinator: In 2019, to date, NAVAREA IV promulgated 1,010 navigational warnings and NAVAREA XII promulgated 586 navigational warnings. USCG promulgated approximately 4,480 NAVTEX warnings.

New infrastructure in accordance with GMDSS Master Plan: NGA plans to install begin testing Iridium equipment in 2020.

Achievements: NAVAREA XII – Coordinated with the The Ocean Cleanup to issue daily warnings November 1, 2018 through November 1, 2019 for its 600m drifting barrier that collected floating debris. NAVAREA XII – Coordinated with Panama to warn mariners of the negative impact to humpback whale migration and breeding due to excessive speed in vicinity of its traffic separation scheme

5.4 New NGA MSI Website Interface:

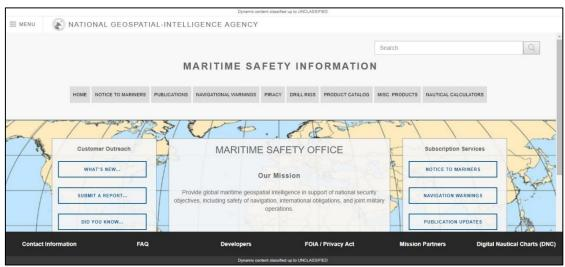


Figure 5.3: New NGA MSI website interface

NGA has just updated the MSI interface to reorganize the information and improve the efficiency of the user. The information found on the MSI website includes Notice to Mariners, Publications, Navigational Warnings, Piracy, Drill Rigs, the Product Catalog, and several miscellaneous products and calculators. Users can also submit questions or subscribe to update services for some of following products as well.

6. C-55¹¹

The aim of IHO Publication C-55 is to present a clear picture of the worldwide coverage of surveys and nautical charts and of the extent of effective organizations for the timely promulgation of navigational safety information. The following tables outline the survey and nautical chart coverage in the U.S.

6.1 Hydrographic Coverage Available:

The status of hydrographic surveys of navigable waters in the U.S. portion of the MACHC Region (Gulf of Mexico and Puerto Rico) out to the limits of the EEZ is as follows:

A = percentage which is adequately surveyed

B = percentage which requires re-survey at larger scale or to modern standards

C = percentage which has never been systematically surveyed

	Α	В	С
Depths < 200m	15%	49%	36%
Depths > 200m	48%	52%	0%

6.2 Nautical Chart Coverage Available:

¹¹ Source: March 2018 IHO U.S. C-55. https://www.iho.int/iho-pubs/CB/C-55/c55.pdf

Coverage of charts published by the U.S. in the MACHC region (Gulf of Mexico Coast of the Continental U.S.), where:

A = percentage covered by INT series, or a paper chart series meeting the standards in M-4

B = percentage covered by Raster Navigational Charts (RNCs) meeting the standards in S-61

C = percentage covered by ENCs meeting the standards in S-57

Purpose/Scale	Α	В	С
Offshore passage/Small	100%	100%	100%
Landfall and Coastal passage/Medium	100%	100%	100%
Approaches and Ports/Large	100%	100%	100%
Percentage of Group A showing depths in metres	<1.0%		
Percentage of Group A referenced to a satellite datum	100%		

Coverage of charts published by the U.S. in the MACHC region (Puerto Rico and U.S. Virgin Islands and Navassa Island), are:

Purpose/Scale	Α	В	С
Offshore passage/Small	100%	100%	100%
Landfall and Coastal passage/Medium	100%	100%	100%
Approaches and Ports/Large	100%	100%	100%
Percentage of Group A showing depths in metres			
Percentage of Group A referenced to a satellite datum	100%		

7. CAPACITY BUILDING

7.1 Offer of and/or Demand for Capacity Building

The United States is an active participant in the IHO Capacity Building Sub-Committee (CBSC). The US (NGA) directly supports the IHO Maritime Safety Information (MSI) training course as well as provides support to nations through on site and remote guidance and advice as they grow their hydrographic capacity.

7.2 Training offered

Category-A Competence Training for Hydrography - Training opportunities are available at various institutions in the United States. Two Category A certified hydrographic programs are available through:

- The University of Southern Mississippi (USM) in partnership with U.S. Navy¹²
- The University of New Hampshire (UNH)¹³

-

¹² https://www.usm.edu/marine/hydrographic-science

¹³ https://marine.unh.edu/program/center-coastal-and-ocean-mappingjoint-hydrographic-center

Category-B Competence Training for Nautical Cartography - The National Geospatial-Intelligence Agency (NGA) commenced training with an IHO/ICA/FIG IBSC approved portable S-8 Category B Nautical Cartography class in 2017. NGA teamed up with IIC Technologies to provide training to analysts with a comprehensive 20-week instructor led course and a six-week final project. Each session will run for one to three weeks at a time over the course of two years. The pilot session started in June 2017 in Springfield, VA and consisted of 10 students. The second session started in St. Louis, MO in January 2018, also with 10 students. A combination of lectures, hands-on compilation techniques, and homework assignments will prepare the students for the final project, the creation of a finished ENC product for NGA users. NGA plans on adding several additional sessions of the training.

In March, 2017 the IBSC approved the NOAA program for Category B in Cartography. Eleven students graduated from the first class (August 2017 till August 2018). The second class began in August 2018 with 12 students, including a foreign national student from the Nigerian Navy. For more information, please contact Dr. Shachak Pe'eri. (shachak.peeri@noaa.gov).

Capt. Andrew Armstrong, NOAA (ret.), NOAA co-director of the Joint Hydrographic Center at UNH, is a member of the FIG/IHO/ICA International Board on Standards of Competence for Hydrographic Surveyors and Nautical Cartographers. As a member of the board, Capt. Armstrong is available to advise institutions on establishing hydrographic training curricula and preparing submissions to the International Board for Category A or Category B recognition. (andy.armstrong@noaa.gov).

Chart Adequacy Workshop

NOAA's Office of Coast Survey hosts an annual three-day long workshop on nautical chart adequacy assessment for approximately a dozen students from around the world. The participants receive training in techniques to evaluate the suitability of nautical chart products using chart quality assessment techniques with publicly available information. The fifth annual workshop is scheduled to take place sometime in July-August 2019 in Silver Spring, MD. For more information, please contact Dr. Shachak Pe'eri. (shachak.peeri@noaa.gov).

Category-B Competence Training for Hydrography

U.S. Navy offers a six-month, IBSC approved Category B International Hydrographic Management and Engineering Program (IHMEP), commencing annually in February, via COMNAVMETOCCOM and the Information Warfare Training Group in Gulfport, Mississippi. COMNAVMETOCCOM also offers mobile hydrographic training via NAVOCEANO. U.S. Navy's Category A and B programs and mobile training all qualify for Security Cooperation assistance.

7.3 Status of National, Bilateral, Multilateral or Regional Development Projects with a Hydrographic Component.

participated in a Technical Visit - NGA Analysts representing the IHO participated in a Technical Visit to Guatemala during the week of 11-15 MAR 2019 to assess the Maritime situation in reference to the IHO Capacity Building process. The itinerary for the visit was arranged by the Direccion General de Asutos Maritimos (DIGEMAR) organization within the Guatemalan Navy. The itinerary included visits with DIGEMAR, the Comisión Interinstitucional de Investigación Hidro-Oceanográfica (CIIHO), and Empresa Portuaria Quetzel (Port Authority) during the Technical Visit. It was clear during the Technical Visit that Guatemala has made some advances in hydrographic capability during the last few years. This will help move them further in the direction of one day building a fully functional Hydrographic Office doing everything from MSI, to hydrographic surveys, to producing nautical charts.



Figure 7.1: Guatemala Technical Visit Photo

• Maritime Safety Information (MSI) Training – NGA provided instructors during the MSI Training in Niteroi, Brazil during the week of 16-18 OCT 2018. The MSI course is important first step for building that phase 1 Capacity Building capability within a country. The MSI training course consisted of students from throughout the SWAtHC, MACHC, and SEPHC regions. These MSI training courses are coordinated between the CBSC and the Regional Hydrographic Commission (RHC). There is a vetting and enrollment process that takes place for this course between the CBSC and RHC.



Figure 7.2: Niteroi MSI Training Photo

• Maritime Safety Information (MSI) Training – NGA will provide instructors for the upcoming MSI Training to be held in Santo Domingo, Dominican Republic after this year's MACHC Meeting. The MSI training course includes students from throughout the MACHC region.

8. OCEANOGRAPHIC ACTIVITIES

8.1 General

i. Crowdsourced Bathymetry – Crowdsourced bathymetric data can be used to identify areas where nautical charts are inadequate and proper hydrographic surveys are needed or can be applied to nautical charts when the source and uncertainties of the data are well understood. The key to successful CSB efforts are volunteer observers who operate vessels-of-opportunity in places where charts are poor or where the seafloor is changeable and hydrographic assets are not easily available.

NOAA provides financial support for the IHO-initiated project to develop a global database for crowdsourced bathymetry hosted by the IHO Data Centre for Digital Bathymetry (IHO DCDB). The IHO DCDB, co-located with NOAA's National Centers for Environmental Information (NCEI), is building the infrastructure necessary to provide archiving, discovery, display and retrieval of global crowdsourced bathymetry data from mariners around the world. The online database can be found at https://maps.ngdc.noaa.gov/viewers/iho_dcdb/.

The vision is to tap into the enthusiasm for mapping the ocean floor by enabling trusted mariners to easily contribute data to fill the gaps in our current bathymetric coverage. NOAA and NGA are active participants in the IHO Crowd-Sourced Bathymetry Working Group (CSBWG), and together, with other CSBWG members, they have written a CSB Guidance Document for layman mariners who wish to collect and contribute CSB data to the IHO DCDB. This document will provide volunteer collectors with information

about CSB, the installation and use of CSB data loggers, data quality issues, and instructions for submitting the data to the IHO data repository.

8.2 GEBCO/IBC's activities, GEBCO Seabed 2030 activities

i. The United States participates on the IOC-IHO Guiding Committee for GEBCO, and hosts the IHO Data Centre for Digital Bathymetry at NOAA's National Centers for Environmental Information (NCEI) (formerly the National Geophysical Data Center, NGDC).

Seabed 2030 was officially launched at the United Nations Ocean Conference in 2017. Seabed 2030 (https://seabed2030.gebco.net/) aims to bring together all available bathymetric data to produce the definitive map of the world ocean floor, at the best possible resolution within practical limits, by 2030 and make it available to all. It builds on more than 100 years of GEBCO's history in global seafloor mapping. The project seeks to encourage both data collectors and data managers of governmental, academic and private interests to work together to improve the quality of publicly available data and grids of the ocean floor.

The Seabed 2030 project has great potential to create partnerships and cooperation between interested parties, significantly improving our understanding of the sea floor and empower sustainable ocean management in the coming century.

9. SPATIAL DATA INFRASTRUCTURE

9.1 Status of MSDI

i. The United States actively supports MSDI within the country as well as regionally, and internationally. The MSDI capability is important for supporting those non-traditional users of Maritime Safety data to allow them to complete their environmental research, port development, or disaster support projects. The US MSDI efforts help build a larger community of users for this marine data than the traditionally intended hydrographers and cartographers making Safety of Navigation products and data.

9.2 Involvement in Regional or Global MSDI efforts

i. IHO - The International Hydrographic Organization Data Centre for Digital Bathymetry (IHO DCDB) was established in 1988 to steward worldwide bathymetric data on behalf of the IHO Member States. The Centre provides long term archive of and access to single and multibeam deep and shallow water ocean depths contributed by a range of mariners. The IHO DCDB welcomes bathymetric data and metadata, accepts descriptions and spatial footprints of data that is already online and of data that are not publicly available to provide easy search and discovery. Information can be obtained at https://www.ngdc.noaa.gov/iho/.

The U.S. holds active roles in supporting the work of several international MSDI-focused working groups:

- IHO MSDIWG
- UN-GGIM Marine Geospatial Information Working Group (MGIWG)Open Geospatial Consortium Marine Domain Working Group (Marine DWG)

ii. MMSDIWG



Figure 9.1: MMSDIWG Website

The United States supports MSDI development within the MACHC Region by supporting and maintaining the MACHC Initiatives website. Additionally, both NGA and NOAA contribute technical and personnel resources to the MMSDIWG and its activities. The MMSDIWG is currently chaired by the United States and the US also contributes several members to the Working Group. During the last year there have been major new developments within the MMSDIWG in the areas of a new Workplan, the new MMSDIWG website, and regular quarterly meetings.

iii. Marine Spatial Data Infrastructures – Concept Development Study (MSDI-CDS) - NGA is supporting and organizing a project along with the Open Geospatial Consortium (OGC) on behalf of the IHO and international marine communities. The aim of this project is to assess the current state of data/product management and exchange technologies used in the marine domain. The knowledge gained from the CDS is now captured in a technical report that will provide the foundation for development of a potential future pilot that will in turn advance the state of Spatial Data Infrastructures (SDIs) that support marine data across the globe. Over the last year there have been several workshops, meetings, and a survey completed to support this effort. The survey responses will provide identification of gaps, and definition of core components of an SDI to be referenced by IHO MSDIWG and used to define reference use-cases and scenarios for use in future pilot activities.

The final engineering report can be found on OGC's website here:

https://www.opengeospatial.org/docs/er

Direct link to download PDF here:

https://portal.opengeospatial.org/files/?artifact_id=88037

9.3 MSDI National Portal

i. National Marine Spatial Data Infrastructures (NMSDI) - The Federal Geospatial Data Committee (FGDC) is an organized structure of federal geospatial professionals that provide executive, managerial, and advisory direction and oversight for geospatial decisions and initiatives across the United States federal government. FGDC works collaboratively with federal, state, and local governments, non-Federal collaborates, communities, constituents, and professional bodies providing the enabling foundation of standards, data catalogs, partnerships, and tools that make up the National SDI (NSDI). For more information visit: https://www.fgdc.gov/.

Related to MSDI is the U.S., "MarineCadastre.gov." This is an integrated marine information system that provides data, tools, and technical support for ocean planning. The team for MarineCadastre.gov continually works "to increase access to data through data and map services. The services are designed to deliver data without replication and directly from the 21 sources." MarineCadastre.gov supports complementary efforts: Digital Coast, Data.gov, and Geoplatform.gov (a FGDC initiative). For more information see: https://marinecadastre.gov/.

10. INNOVATION

10.1 Use of New Technologies

- i. **NGA Data Centric Production Transition** NGA is in the process of moving to a data centric production environment from the traditional product centric production environment. This development will create some efficiencies in the production process by removing some of the duplication found in the product centric model.
- ii. **NGA DNC to ENC Production Transition** In the next few years NGA will transition from producing the DNC product as the primary digital navigation product to ENC. This will bring NGA into line with the international community and allow for easier sharing of digital data with other hydrographic offices and provide a common operating picture when working together with other foreign partners.

11. OTHER ACTIVITIES

11.1 Preparation for Responses to Disasters

i. New MACHC Disaster Response Website



Figure 11.1: MACHC Disaster Response Website

The MACHC Region has created a new Disaster Response section on the MACHC Website to help in the response to disasters within the region. The website includes the MACHC Disaster Response Plan, Points of Contact, Response Capabilities, and Information Templates. This website also contains links to other resources like the NGA Hurricane Dorian Disaster Response website.

NGA - Bahamas Hurricane Dorian 2019 Support

Hurricane Dorian

Damage Assessments

MGCP Foundation Vector Data

Product Gallery

External Sites

Single patricular Control of Co

ii. NGA Hurricane Dorian Disaster Support -



Figure 11.2: Hurricane Dorian Support Website

In response to the Hurricane Dorian Disaster in late August and early September NGA stood up a Humanitarian Assistance Disaster Response (HADR) website to support the first responders and relief efforts. This site included everything from damage assessments, to data, to products that could support operations in the region in the aftermath of the Hurricane Dorian.

11.2 Others

i. EarthDEM

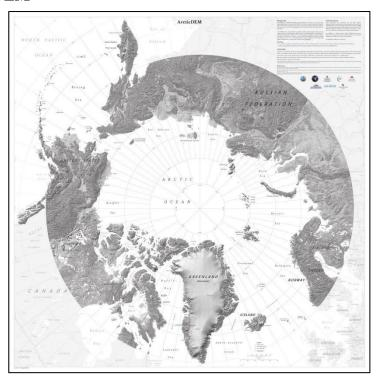


Figure 11.3: ArcticDEM Example

NGA is teaming up with the University of Illinois, the University of Minnesota, and The Ohio State University to produce digital elevation models of the world via a project called EarthDEM being worked through the National Science Foundation (NSF). The project will be accomplished by feeding images from different angles into the Blue Waters supercomputer for processing and creation of a 3-D Model of the Earth's surface. This supercomputer is capable of performing more than 13 quadrillion calculations per second. This project comes after recent successes with creating DEMs over the large Arctic and Antarctic regions in the last few years. This EarthDEM data is important for allowing more accurate geospatial modelling around the world.

12. CONCLUSIONS

The multiple agencies, responsible for the management of U.S. domestic and international hydrographic products, services, and maintenance must continue to strive to work with one another to achieve proper balance of management of U.S. domestic and international hydrographic products, services, and maintenance. With the ever-increasing maritime commerce, this is especially important in the MACHC Region.

United States of America / États-Unis d'Amérique

Country information / Informations sur le pays/ Información sobre el país			
-Declared National Tonnage	25526217 tons (CCL7/2016)		
-Tonnage national déclaré			
-Tonelaje Nacional			
Declarado			
-National day	4 July		
-Fête nationale			
-Fiesta nacional			
-Date first joined IHO	20/06/1922		
-Date d'adhésion à l'OHI			
-Fecha de adhesión a la OHI			
-Date ratification	10/06/1968-		
Convention	11/08/2016 (new protocol entry into force date)		
-Date de ratification de la			
Convention			
-Fecha de ratificación de la			
Convención			
-Remarks on membership			
-Remarques sur l'adhésion			
-Comentarios sobre la			
adhesión			

Input to the IHO Publication P-5 (Yearbook)

Country: <u>UNITED STATES OF AMERICA</u> Organization: <u>NOAA OFFICE OF COAST SURVEY / NATIONAL OCEAN SERVICE</u> (OCS/NOS)

(Please provide the information in English)

Contact informa	Contact information/ Informations de contact / Información de contacto				
-National Hydrographer	Post: Director of NOAA's Office of Coast Survey				
or equivalent	Name: RDML Shepard SMITH				
-Directeur du service					
hydrographique ou	Postal address: 1315 East-West Highway SSMC-3 N/CS x 7,				
équivalent	SILVER SPRING, Maryland, 20910-3282, United States of				
-Director del Servicio	America				
Hidrográfico o	G. CCD : CC M. I I HIGTER				
equivalente	Staff Point of Contact, Mr. Jonathan JUSTI				
	Tel: +1 (303) 713-2770				
	Fax: +1 (303) 713-4019				
-Web site	E-mail: OCS.International@noaa.gov				
-web site -site web	http://www.nauticalcharts.noaa.gov				
-sitio web					
-Date of establishment	1807				
and Relevant National					
Legislation	The Organic Act of 10 February 1807, (2 Stat.4134) authorized				
-Date de mise en place	the President of the United States "to cause a survey to be taken of				
et législation nationale	the coasts of the United States"				
pertinente					
-Fecha de constitución y					
legislación nacional pertinente					
-Remarks on					
membership					
-Remarques sur					
l'adhésion					
-Comentarios sobre la					
adhesión					
Agency information	n/ Information sur l'agence/ Información sobre la agencia				
-Top level parent	National Oceanic and Atmospheric Administration (NOAA)				
organisation	U.S. Department of Commerce.				
-Organisme mère					
-Organización asocieda					
de nivel superior					
-Principal functions of	Hydrographic surveys, Nautical charts, Geodetic surveys,				
the organisation or the	Tides/Currents, Engineering and Systems Development.				
department	Specialized library: marine and earth sciences (NOAA library				
-Attribution principales	facility related to NOS activities).				
de l'organisme ou du					

département				
-Principales funciones				
de la Organización o				
departamento				
-Number of INT charts	15(does not includ	le NGA maintained	INT Charts)	
published	13 (does not merce	ie 11071 mamamed	nvi Charts)	
-Nombres de cartes INT				
publiées				
-Número de cartas INT				
publicadas				
-	1032			
-Total number of paper	1032			
charts published-				
Nombre total de cartes				
papier publiées-Número				
total de cartas de papel				
publicadas				
-Number of ENC cells	_	thly, please refer to	the website fo	r recent
published	postings.)			
-Nombres de cellules	http://nauticalchart	s.noaa.gov/charts/no	oaa-enc.html	
ENC publiées				
-Número de células				
ENC publicadas				
-Type of publications	Sailing Directions.			
produced		ot. For details, consu		_
-Type d'ouvrages	http://nauticalchart	s.noaa.gov/publicati	ions/coast-pilo	ot/index.html
produits				
-Tipo de publicaciones				
producidas				
-Detail of surveying	-Name	-Displacement	-Date	-Number of
vessels/ aircraft	-Nom	-Déplacement	Launched	crew
-Détail des bâtiments	-Nombre	-Desplazamiento	-Date de	-Nombre de
hydrographiques /			mise en	l'équipage
aéronefs			service	-Tripulación
-Detalle de los buques			-Fecha de	1
hidrográficos /			botado	
aeronaves				
	RAINIER	1800	1967	62 (10*)
	FAIRWEATHER	1800	1967	45 (7*)
	TITLE OF THE			
	THOMAS	2054	2003**	31 (8*)
	JEFFERSON	200 .	2000	
	FERDINAND R	738	2012	14 (4*)
	HASSLER	/38	2012	14 (4**)
	DAM III/DDO II	4.5	2000	2 (14)
	BAY HYDRO II	45	2009	3 (1*)
	6 Navigation			
	Response Teams	27 ft laund	ches, 3 person c	rews
	(Hydrographic	27 11 144110	nos, o person e	10 110.
	Field Parties)			

	2 Mobile integrated survey teams (MIST)	Portable hydrographic survey equipment able to be installed on vessels of opportunity during emergencies (SSS, VBES, and SSS equipped AUV) * = number of officers included in figure ** = Thomas Jefferson was in US Navy vessel launched in 1992, and acquired and recommissioned by NOAA in 2003
-Other information of		
interest		
-Autres informations		
utiles		
-Otra información de		
interés		

Input to the IHO Publication P-5 (*Yearbook*)

Country: UNITED STATES OF AMERICA Organization: NGA MARITIME SAFETY OFFICE (MSO)

(Please provide the information in English)

Contact information/ Informations de contact / Información de contacto				
-National Hydrographer or equivalent -Directeur du service hydrographique ou équivalent -Director del Servicio Hidrográfico o equivalente	Post: Dept of Defense Hydrographer Name: Capt (Ret) John LOWELL, Jr Postal address: 7500 Geoint Drive, Springfield, VA, 22150 - 7500, United States of America Tel: + 1 571 558 3558 Fax: + 1 571 558 3261 Email: John.E.Lowell@nga.mil			
-Head of the Hydrographic Office (if different from the person indicated above) -Directeur du Service Hydrographique (si différent de la personne indiquée ci- dessus) -Director del Servicio Hidrográfico (si diferente de la persona indicada anteriormente)	Post: Director, Maritime Safety Office Name: Capt Richard A. KENNEDY Postal address: Tel: + 1 571 557 3558 Fax: + 1 571 558 3261 Email: Richard.A.Kennedy@nga.mil			
-Other point(s) of contact -Autre(s) point(s) de contact -Otros punto(s) de contacto	WWNWS NAVAREA IV & XII Coordinator Tel: 800-362-6289 Email: navsafety@nga.mil			
-Web site -site web -sitio web	https://www.nga.mil/Pages/Default.aspx (NGA Main) https://msi.nga.mil/ (NGA MSI) https://dnc.nga.mil/ (NGA DNC)			
-Date of establishment and Relevant National Legislation -Date de mise en place et législation nationale pertinente -Fecha de constitución y legislación nacional pertinente -Remarks on membership -Remarques sur l'adhésion -Comentarios sobre la	6 December 1830			

adhesión					
Agency information/ Information sur l'agence/ Información sobre la agencia					
-Top level parent organisation -Organisme mère -Organización asocieda de nivel superior	Department of Defense.				
-Principal functions of the organisation or the department -Attribution principales de l'organisme ou du département -Principales funciones de la Organización o departamento	NGA provides: Nautical charts, Aeronautical charts, Topographic maps, Sailing Directions, List of Lights, Notices to Mariners, navigational and geodetic data, and related products and services to the Armed Forces of the United States, other Department of Defense and federal agencies and to the Merchant marine and Mariners in general.				
-Number of INT charts published -Nombres de cartes INT publiées -Número de cartas INT publicadas	11 INT charts				
-Total number of paper charts published-Nombre total de cartes papier publiées-Número total de cartas de papel publicadas	Approximately 5,000 chart				
-Number of ENC cells published -Nombres de cellules ENC publiées -Número de células ENC publicadas	43 ENC cells				
-Number of Other charts -Nombre d'Autres cartes -Número de Otras cartas	3,400 Digital Nautical Chart (DNC) libraries				
-Type of publications produced -Type d'ouvrages produits -Tipo de publicaciones producidas	Paper charts (worldwide folio of approx. 4000). Digital charts (worldwide folio of 5000 Digital Nautical Charts in Vector Product Format). Notices to Mariners. Sailing Directions.				
	For details consult the WEB site: https://www.nga.mil/Pages/Default.aspx Marine Safety Information: https://msi.nga.mil/ Digital Nautical Chart:				

	https://dnc.nga.mil/			
-Detail of surveying vessels/	-Name	-Displacement	-Date	-Number of
aircraft	-Nom	-Déplacement	Launched	crew
-Détail des bâtiments	-Nombre	-Desplazamiento	-Date de	-Nombre de
hydrographiques / aéronefs			mise en	l'équipage
-Detalle de los buques			service	-Tripulación
hidrográficos / aeronaves			-Fecha de	
			botado	
	Ships of the Na	aval Oceanographic	Office suppor	t NGA
	Nautical Chart Production.			
-Other information of	Ships of the Na	aval Oceanographic	Office suppor	t NGA
interest	Nautical Chart	Production.		
-Autres informations utiles				
-Otra información de interés				

Input to the IHO Publication P-5 (Yearbook)

<i>Country:</i>	UNITED STATES OF AMERICA
Organization:	US NAVY CNMOC

(Please provide the information in English)

Contact information	Contact information/ Informations de contact / Información de contacto				
-National Hydrographer or	Post: Commander, Naval Meteorology and Oceanography				
equivalent	Command; Hydrographer of the US Navy				
-Directeur du service	Name: RAdm John OKON				
hydrographique ou	Postal address: Attention: Hydrographer of the Navy 1100				
équivalent	Balch Blvd., STENNIS SPACE CENTER, MISSISSIPPI,				
-Director del Servicio	39522-5001, United States of America				
Hidrográfico o equivalente	Tel: +1 228 688 4189				
	Fax: +1228 688 5037				
	Email: John.Okon@navy.mil				
-Other point(s) of contact	Post: Deputy Hydrographer of the Navy				
-Autre(s) point(s) de	Name: Mr. Matthew BORBASH				
contact	Tel:				
-Otros punto(s) de	Fax:				
contacto	Email: matthew.borbash@navy.mil				
	Post: Naval Oceanographic Office, Commanding Officer				
	Name: Capt Ron PIRET				
	Tel:				
	Fax:				
	Email: Ronald.piret@navy.mil				
	Post: Scientific and Technical Director				
	Name: Mr. Wade LADNER				
	Tel: +1 228 689 8003				
	Fax:				
	Email: rodney.ladner@navy.mil				
	Eman. Todney.fadner@navy.fim				
	Post: Fleet Survey Team, Commanding Officer				
	Name: Cdr Jonathan SAVAGE				
	Tel: +1 228 688 5325				
	Fax:				
	Email: jonathan.a.savage@navy.mil				

-Web site	http://www.navy	v.mil/local/cnmoc		
-site web	*			
-sitio web				
-Date of establishment and Relevant National Legislation -Date de mise en place et législation nationale pertinente -Fecha de constitución y legislación nacional pertinente -Remarks on membership	6 December 183	30		
-Remarques sur l'adhésion				
-Comentarios sobre la				
adhesión				
Agency information/	Information sur	l'agence/ Informa	ción sobre la a	agencia
-Top level parent				
organisation				
-Organisme mère				
-Organización asocieda de				
nivel superior				
-Principal functions of the organisation or the department -Attribution principales de l'organisme ou du département -Principales funciones de la Organización o departamento	Collection, analysis and display of oceanographic (to include oceanographic, meteorological, hydrographic and geophysical) data to support Navy operations. Improvement of oceanographic prediction, data collection, and data analysis methods. Assistance to other countries in meeting their oceanographic and hydrographic requirements.			
-Detail of surveying	-Name	-Displacement	-Date	-Number of
vessels/ aircraft	-Nom	-Déplacement	Launched	crew
-Détail des bâtiments	-Nombre	-Desplazamiento	-Date de	-Nombre de
hydrographiques /			mise en	l'équipage
aéronefs			service	-Tripulación
-Detalle de los buques			-Fecha de botado	
hidrográficos / aeronaves	U.S.N.S.		botado	
	PATHFINDER (T-AGS-60)	5,000	1993	55
	U.S.N.S. BOWDITCH (T-AGS-62)	5,000	1996	55
	U.S.N.S. HENSON (T- AGS-63)	5,000	1998	55
	U.S.N.S. BRUCE	5,000	2000	55

	HEEZEN (TAGS- 64)			
	U.S.N.S. MARY SEARS (T- AGS-65)	5,000	2003	55
	USNS MAURY (T- AGS-66)	5,000	2016	55
-Other information of interest -Autres informations utiles -Otra información de interés				

Input to the IHO Publication C-55 (Status of Hydrographic Surveying and Charting Worldwide)—in progress

(
Country:	
(Please provide the information in English)	

	C-55 Summa	ry for:		Comments on Charts:
Country:				
Country Iso				
Code:				
Country				
SubCode:				
INT Region:				
Country/Depend:				
Last updated:				
Provided by:				
	T	T	<u> </u>	
	Passage	Coastal		
Chart coverage	(%)	(%)	Port (%)	
INT				Comments on Surveys:
RNC				
RNC	Charts			
RNC ENC		ers (%)		
RNC ENC Status of Paper C	depths in mete			
RNC ENC Status of Paper C Paper charts with c Paper charts refere (%)	depths in mete enced to a sate	llite datum		
RNC ENC Status of Paper C Paper charts with of Paper charts refered	depths in meter enced to a sate	llite datum Resurvey	No survey	
RNC ENC Status of Paper C Paper charts with a Paper charts refere (%) Status of surveys	depths in mete enced to a sate	llite datum	No survey	
RNC ENC Status of Paper C Paper charts with of Paper charts refere (%) Status of	depths in meter enced to a sate	llite datum Resurvey		
RNC ENC Status of Paper C Paper charts with a Paper charts refere (%) Status of surveys	depths in meter enced to a sate	llite datum Resurvey		

MSI	Y/N	Comments on MSI:
Local warning		
Coastal warning		
Nav warning		
Port warning		
GMDSS	Y/N	Comments on GMDSS:
Master Plan		
Area A1		
Area A2		
Area A3		
NAVTEX		
SafetyNet		

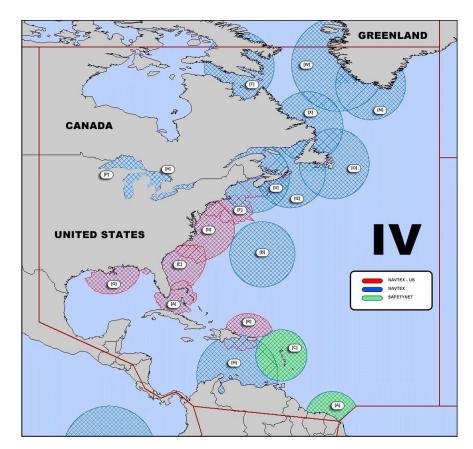
National MSI Self-Assessment (well established in the US)

(Please provide the information in English)

1. Maritime area

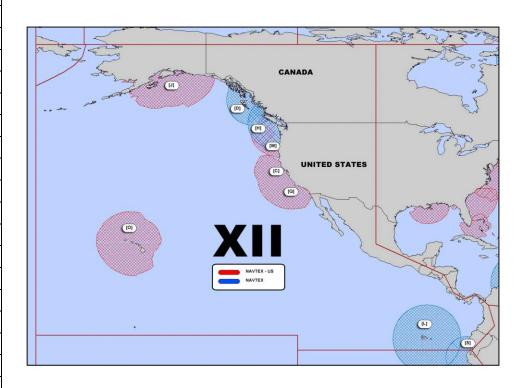
Limits of NAVAREA IV: From the east coast boundary of French Guiana to 07-00N out to 035-00W, from there to 067-00N and the coastline of Greenland, following 067-00N to the coastline of Canada (Baffin Islands area).

67-00-00N	102-00-00W
66-59-49N	034-59-49W
06-59-45N	035-00-17W
06-59-49N	048-59-57W
04-30-00N	051-46-13W
06-59-59N	076-14-17W
09-08-41N	078-44-03W
09-22-43N	079-19-09W
08-21-53N	081-39-33W
09-56-49N	084-18-08W
13-54-39N	086-17-03W
21-02-23N	102-00-00W
67-00-00N	102-02-00W



Limits of NAVAREA XII: from the coast line at 03-24S to 120-00W, then to 00-00, then to 180-00, then to 50-00N, and then following the International Date Line to 67-00N.

57-30-00N	180-00-00W
59-06-04N	176-39-54W
60-38-31N	173-41-49W
62-10-55N	171-18-57W
64-09-14N	169-24-14W
67-00-00N	168-36-25W
67-00-00N	102-00-00W
21-02-24N	102-00-00W
13-54-39N	086-17-02W
09-56-49N	084-18-07W
08-21-54N	081-39-32W
09-22-51N	079-18-50W
09-08-56N	078-44-02W
07-00-00N	076-14-16W
02-13-15N	074-45-28W
03-24-07S	079-59-49W
03-24-07S	119-59-45W
00-00-00N	120-00-00W
00-00-00N	180-00-00W
50-00-00N	180-00-00E
53-00-00N	172-00-00E
57-30-00N	180-00-00E



2. Operational Points of Contact for the National Coordinator

INSTITUTION	TELEPHONE	FACSIMILE	EMAIL
NGA	571-557-5455		navsafety@nga.mil

3. GMDSS Master Plan

Master plan is up to date. Last update August 2019.

Equipment Type for Ports and Local Area	Software Version	Date of Up-date
TT-3027M (Virginia, AOR-E)	2.02 Build 006	22 OCT 18
TT-3027M (Virginia, AOR-W)	2.02 Build 006	22 OCT 18
TT-3027M (Missouri, AOR-E)	2.02 Build 006	08 JUN 17
TT-3027M (Missouri, AOR-W)	2.02 Build 006	08 JUN 17
TT-3027M (Hawaii, POR)	2.02 Build 006	08 JUN 17
TT-3026S (Stuttgart, IOR)	1.15 Build 27 FW 2.25	06 FEB 09

[Detail the number of warnings identified as immediate priority (requiring transmission within 30 minutes) and the average elapsed time for passing to NAVAREA coordinator, as reported to the last RHC meeting]:

	2016		201		2018	
	Total	Average elapsed time	Total	Average elapsed time	Total	Average elapsed time
IV	146	22.8 Mins	152	9.6 Mins	327	15.3 Mins
XII	52	29.1 Mins	54	9.0 Mins	148	15.1 Mins

4. NAVTEX Coverage:

- a. NAVTEX Coverage:
 - a. NAVAREA IV
 - i. NAVTEX Coverage:
 - 1. United States (USCG COMCOMM, Derrick Croinex, 202-475-3551).
 - a. Boston, Massachusetts [F] Remote controlled from Portsmouth
 - b. Chesapeake (Portsmouth), Virginia [N]
 - c. Charleston, South Carolina [E] Remote controlled from Portsmouth
 - d. Miami, Florida [A] Remote controlled from Portsmouth
 - e. New Orleans, Louisiana [G] Remote controlled from Portsmouth
 - f. San Juan, Puerto Rico [R] Remote controlled from Portsmouth

2. Canada

- a. Iqaluit [T] (Telephone: 867-979-0310)
 - i. Controlled by Iqaluit MCTS
- b. Cartwright [X] (Telephone: 709-896-2252)
 - i. Controlled by Labrador MCTS
- c. Robin Hood Bay [O] (Telephone: 709-772-2182)
 - i. Controlled by Placentia MCTS
- d. Moisie [C] (Telephone: 418-269-5686)
 - i. Controlled by Les Escoumins MCTS
- e. Port Caledonia [Q] (Telephone: 902-564-7751)
 - i. Controlled by Sydney MCTS
- f. Chebogue [U] (Telephone: 902-426-9750)
 - i. Controlled by Halifax MCTS)
- 3. Greenland (Denmark)
 - a. Kook Island (Nuuk) [W] (Telephone: 299-691-911)
 - b. Simiutaq [M] (Remote controlled by JRCC Greenland, +299 36 40 10)
- 4. Great Lakes Region
 - a. Ferndale [H] Remote controlled from Prescot
 - a. Pass Lake [P] (Telephone: 807-345-5190) (Out of service)

b.

- 5. Bermuda (United Kingdom, Telephone: 441 297 1010)
 - a. Bermuda [B]
- 6. Colombia (Juan David Ortiz Buitrago, (5) 6694465 Ext. 5142-5121)
 - a. Santa Marta [C]
- 7. Curação (Netherlands) (Telephone: 599 9 463 7733)
 - a. Curação [H]
- ii. SafetyNet
 - 1. French West Indies [C] (Telephone: 596 (0)5 96 39 50 59)
 - 2. French Guiana [A] (Telephone: 594 (0)5 94 39 56 69)

b. NAVAREA XII

- i. NAVTEX Coverage
 - 2. United States (USCG COMCOMM, Derrick Croinex, 202-475-3551)
 - a. Kodiak, Alaska [J]
 - b. Astoria, Washington [W] Remote controlled from Point Reyes
 - c. Point Reyes, California [C] Remote controlled from Point Reyes
 - d. Cambria, California [Q] Remote controlled from Point Reyes
 - e. Honolulu, Hawaii [O] Remote controlled from Point Reves
 - f. Guam [V] Out of service
 - 3. Canada (Controlled by Prince Rupert MCTS, Telephone 250-627-3074)
 - a. Digby Island [D] (Telephone: 250-627-3074)
 - b. Amphitrite [H] (Telephone: 250-627-3074)
 - 4. Colombia (Juan David Ortiz Buitrago, (5) 6694465 Ext. 5142-5121)
 - a. Buenaventura [O]
 - 5. Ecuador
 - a. Ayora [L] (Out of service)
 - 6. Peru
 - a. Paita [S] (51-1-7321-1670)

5. Operational Issues:

Iqaluit NAVTEX station was off air for a total of 674 hours between 15 May and 29 November 2018. NAVAREA XVIII coordinated with NAVAREA IV to ensure it issued navigational warnings to denote the outages. The Iqaluit issue was complex. It included various equipment issues, which included a damaged line feed between transmitter and the tower—a difficult repair.

In June 2019, the Chair of the IMO NAVTEX Coordinating Panel advised he received a complaint that Robin Hood Bay NAVTEX was transmitting outside of its allocated broadcast schedule and causing interference with Jeloya, Norway. An investigation revealed that the system was transmitting the 0220 broadcast 20 minutes early. The technicians resolved the problem and the transmitter is again compliant with its assigned broadcast schedule.

In 2018, the Dominican Republic began sending MSI for the first time. Last year they sent a total of nine MSI reports. This year they have sent five. Cuba continues to regularly provide MSI: five reports in 2018 and four in 2019. Cuba and the Dominican Republic both completed the MSI course in 2017 and 2016, respectively. NAVAREA IV greatly appreciates the Dominican Republic's and Cuba's contributions and their support to ensure safe navigation.

In 2018, NAVAREA IV/XII received MSI from 27 (54%) of 50 national coordinators, an increase from 40% in 2017. Thirty-two of 50 (64%) national coordinators have completed the IHO MSI capacity building course.

6. Contingency Planning

NAVAREA IV and XII have fully redundant along with site separated NAVAREA operational systems to include: satellite transceivers, telecommunications, internet and desktop PC's. Operations are tested on a daily basis at both locations to ensure full continuity of NAVAREA operations.

7. Capacity Building

None required.

8. Other Activities

IHO MSI Training Course, Brazil – Oct 2018

MACHC Meeting, Colombia – Dec 2018

IMO NCSR6 Meeting, IHO Rep, London - Feb 2019

IHO WWNWS Guidance Document Review Meeting, London - Feb 2019

IHO IRCC, Italy - June 2019

WWNWS11, Halifax - Aug 2019

IHO MSI Training Course, Indonesia – Sep 2019

9. National Maritime Website

http://msi.nga.mil/NGAPortal/MSI.portal

How often is the information on your web site updated? Daily, Monday through Friday. Do you display the date and time of the last update on your web site? Yes.

10. Recommendations

None

11. Summary

The United States via NGA serves as the NAVAREA IV and XII Coordinator. NGA works with USCG to fulfill national coordinator roles and responsibilities. The USA does not require any MSI capacity building training and is ready to provide assistance to national coordinators within NAVAREA IV and XII to train, develop, and improve their MSI capacity.