**Nordic Hydrographic Commission** 

### Status of Nautical Publications/Finland NHC59

13-15 April 2015 Reykjavik, Island



Jarmo Mäkinen



Finnish Transport Agency

## Notices to Mariners


- published three times a month
- from 1.1. 2015 only in webservice (pdf format), free of charge
- during 2015 development project, where setting up a web-service with additional features for filtering, searching and viewing Notices.
- http://portal.liikennevirasto.fi/sivu/www/e/transport\_network/nautical\_charts/chart\_updating





# Finnish List of lights

- the current printed List of Lights dated 2010
- will be replaced with a downloadable online version and a web-service during 2016..




### List of lights of Finland's lakes

- The current printed List of Lights is from 2012
- will be replaced with a downloadable online version and a web-service during 2016.



Sisävesien loistot Kymijoen ja Kokemäenjoen vesistöt sekä Culujärvi

#### List of lights of Finland's lakes Kymi and Kokemäki waterways and lake Qulu






2012

### List of lights of Finland's lakes


- The current printed List of Lights from 2006
- will be replaced with a downloadable online version
- and a web-service during 2016.






## Chart 1/ Kartta 1/ Kort 1 INT 1

- Finland changed to international charting symbology 2003
- FI still have some national supplementary symbols in charts.
- All national supplementary symbols will be studied and reconsidered during the updating project of Chart 1
- New edition of Chart 1 will be published ?



### Finnish Nautical Chart Catalogue 2015

- <u>http://portal.liikennevirasto.fi/sivu/www/e/transport\_network/nautical\_charts</u>





www.fta.fi Finnis

Finnish Transport Agency