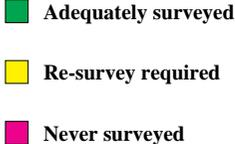
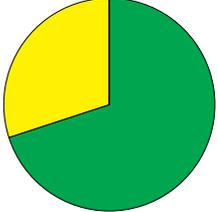
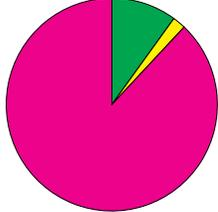
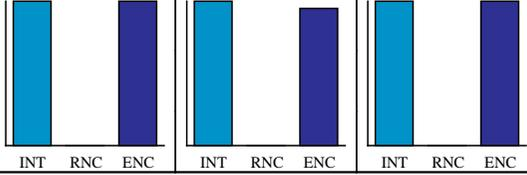


Hydrographic surveying

Survey coverage	Depth < 200m	Depth > 200m
Percentage which is adequately surveyed	70	10
Percentage which requires re-survey	30	2
Percentage which has never been systematically surveyed	0	88
<b>Pie charts</b> 		
Notes		

Nautical charting within the limits of the EEZ

Coverage of charts published	Offshore passage	Landfall and Coastal passage	Approches and Ports
Percentage covered by INT charts meeting in M-4	100	100	100
Percentage covered by RNCs meeting S-61	0	0	0
Percentage covered by ENC's meeting S-57	100	95	100
<b>Bar charts</b> 			
Percentage of INT charts showing depth in meters	100		
Percentage of INT charts referenced to a satellite datum	88		
Data source			
Notes	All Approches and Ports large-scale charts are published on the WGS 84 Spheroid except 3 charts of low priority. The WGS 84 shift has no significance on the remainder of the offshore passage and small-scale charts published on the Clarke 1880 Spheroid.		

Maritime Safety Information

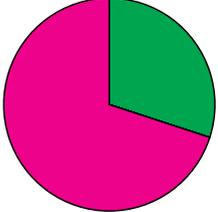
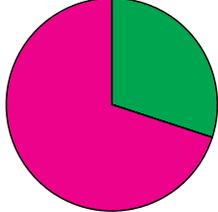
Navigational information	Status	Notes
Local warnings	YES	
Coastal warnings	YES	
NAVAREA warnings	YES	
Information on ports and harbours	YES	

GMDSS implementation	Status	Notes
Master plan	YES	
A1 area		
A2 area		
A3 area	YES	
NAVTEX	YES	
Safety NET	YES	

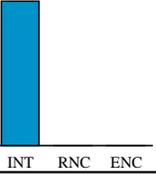
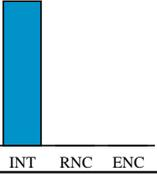
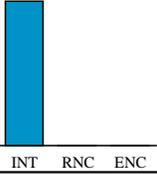
# South Africa - Prince Edward Islands (H)

Last update: 20/05/2011

## Hydrographic surveying

Survey coverage	Depth < 200m	Depth > 200m
Percentage which is adequately surveyed	30	30
Percentage which requires re-survey	0	0
Percentage which has never been systematically surveyed	70	70
<b>Pie charts</b>  <div style="display: flex; justify-content: space-between;"> <div style="width: 20%;"> <div style="display: flex; align-items: center; margin-bottom: 5px;"> <span style="width: 15px; height: 15px; background-color: green; margin-right: 5px;"></span> Adequately surveyed                 </div> <div style="display: flex; align-items: center; margin-bottom: 5px;"> <span style="width: 15px; height: 15px; background-color: yellow; margin-right: 5px;"></span> Re-survey required                 </div> <div style="display: flex; align-items: center;"> <span style="width: 15px; height: 15px; background-color: magenta; margin-right: 5px;"></span> Never surveyed                 </div> </div> </div>		
Notes		

## Nautical charting within the limits of the EEZ

Coverage of charts published	Offshore passage	Landfall and Coastal passage	Approaches and Ports
Percentage covered by INT charts meeting in M-4	100	100	100
Percentage covered by RNCs meeting S-61	0	0	0
Percentage covered by ENC's meeting S-57	0	0	0
Bar charts			
Percentage of INT charts showing depth in meters			
Percentage of INT charts referenced to a satellite datum			
Data source			
Notes			

## Maritime Safety Information

Navigational information	Status	Notes
Local warnings		
Coastal warnings		
NAVAREA warnings	YES	NAVAREA VII.
Information on ports and harbours		

GMDSS implementation	Status	Notes
Master plan	NO	
A1 area	NO	
A2 area	NO	
A3 area	YES	
NAVTEX	NO	
Safety NET	NO	