

30 November – 02 December Noumea, New Caledonia



## **REPUBLIC OF FIJI ISLANDS**

National Report 2015 - 2016



# CONTENTS

- Vision, Mission
- Manning
- Legislative developments
- Surveys
- Charts in progress
- **Other Developments**
- Future developments
- The way forward





# VISION:

To be the national authority on oceanographic and hydrographic information and services.





# MISSION:

To provide navigational, oceanographic and hydrographic information efficiently in order to meet the national, defense and civil requirements

To satisfy national and international obligations for safe navigation and the preservation of the marine environment







# Manning

- 17 Members
  - 3 IHO Cat A
  - 4 IHO Cat B



- 2 IHO Cat B Cartographer
- 2 cartography Trainees
- 6 Hydrographic Survey Recorders







# Legislative Developments

- Cabinet decision 358 of 1990
  - National Hydrographic Plan
  - National Hydrographic Committee
  - Oceanographic data

## Act 14 of 2014 (116A 1(d))

 "maintain and disseminate nautical charts, including authorising charts for use in Fiji waters".







# Surveys (220 days)

Nadi Bay Survey (139 days)

Post dredge and Pre dredge surveys for Ministry of Transport (10 days)

Rotuma Island Survey (with AHO) - (15 days)

Nadi International Airport Runway extension survey for Airports Fiji Limited (13 days)

HDAR (3 months)

Fiji Ports Surveys (13 days)

Levuka datum transfer (30 days)



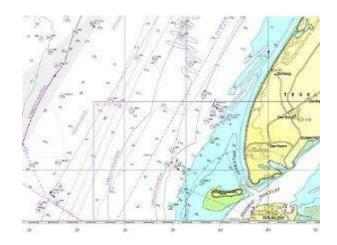


Charts in Progress

New

- F5 / BA747 (UKHO)
- Rotuma Island (AHO)
- Military Maps
- EEZ (GA)
- Territorial Seas (GA)



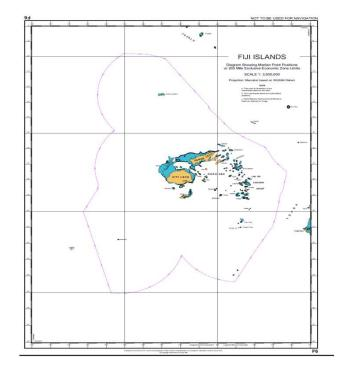








# Charts in Progress Reprints F6 (Fiji EEZ) F51 F53



Planned

Ports & Anchorages in Viti Levu





- Oceanography
  - Formation of Oceanography Section
    - Database
    - Personnel (5)
    - Tidal data
    - Oceanographic Data







- Other Developments
  - Personnel
    - Lost 3 pers
    - Gained 4 pers (1 Cat B)
  - Equipment
    - 1 x 4WD
    - 1 x 6m Boat and Trailer
    - 1 x Climate monitoring station
    - 1 x CARIS HPD system
    - 1 x 43.5m Catamaran (delivery TBD)









# Other Developments

- Formulation of Strategic Plan (DWP)
- 5 year project (2016 2020)
  - Climate monitoring stations
  - Wave monitoring buoys
  - Ocean buoys



- 35m Oceanographic vessel (equipped)
- Charting joint survey for Bligh Waters
- Capacity Building (Cat B, Oceanography)





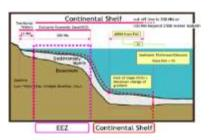
# Future Developments

- Formation of Oceanography Section
  - Database
  - Personnel (5)
  - Tidal data
  - Oceanographic Data
- Formation of Military Mapping Section
  - ArcGIS
  - Personnel (2)
  - Data Exchange arrangement





International Commitments UKHO meeting MOU (Fiji) KHOA MOU Boundary Delimitation (Sydney) SWPHC Meeting (Noumea) Annual Project Meeting KHOA IHO General Assembly Monaco









- Way Forward
  - Legislation to include Oceanography
  - Military Mapping
  - Datum survey (WGS 84) (with Lands Dept)
  - New Equipment
  - **Capacity Building**





Finis



30 November – 02 December, 2016 NOUMEA

